

12 N. PUTT CORNERS ROAD, NEW PALTZ, NY 12561



### **OFFERING SUMMARY**

Sale Price: Call For Details

Available SF: 2,500 - 7,000 SF

Lease Rate: Call For Details

## **NEIGHBORING TENANTS**



















# PROPERTY OVERVIEW

Future Retail Development

### **PROPERTY HIGHLIGHTS**

- 6.27 Acres
- 2024 Delivery Once Approved
- Up to 20,000 SF of Retail Space Available w/ Drive Thru
- Located on Route 299 and N. Putt Corners Road
- Less than a 1/2 Mile from NYS Thruway
- Great Exposure and Access from I-87 and Route 299
- Abundant Parking
- Nearby to SUNY New Paltz
- 15,825 Daily Car Count

FOR MORE INFORMATION CONTACT:

#### **SCOTT MILICH**

201.703.9700 x139 smilich@thegoldsteingroup.com

#### CHRISTOPHER CONWAY





12 N. PUTT CORNERS ROAD, NEW PALTZ, NY 12561



FOR MORE INFORMATION CONTACT:

#### **SCOTT MILICH**

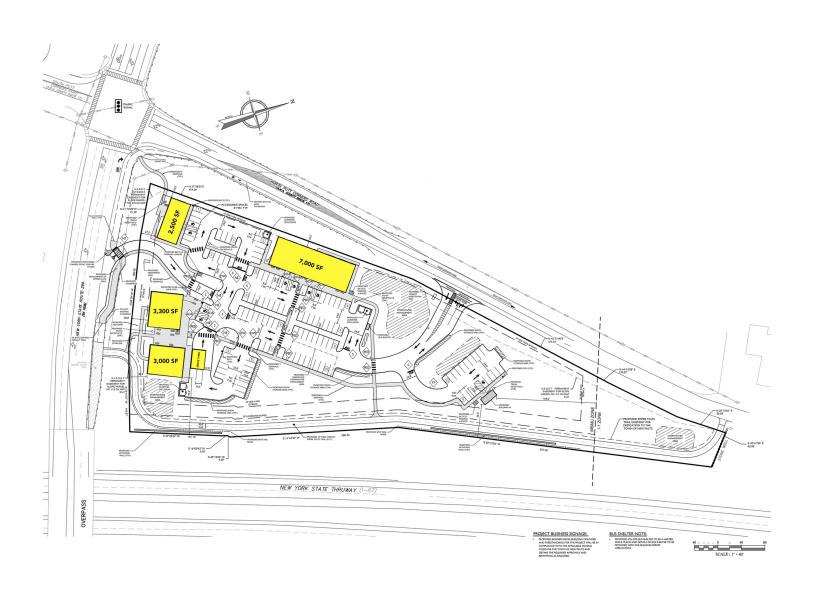
201.703.9700 x139 smilich@thegoldsteingroup.com

#### CHRISTOPHER CONWAY





12 N. PUTT CORNERS ROAD, NEW PALTZ, NY 12561



#### FOR MORE INFORMATION CONTACT:

#### **SCOTT MILICH**

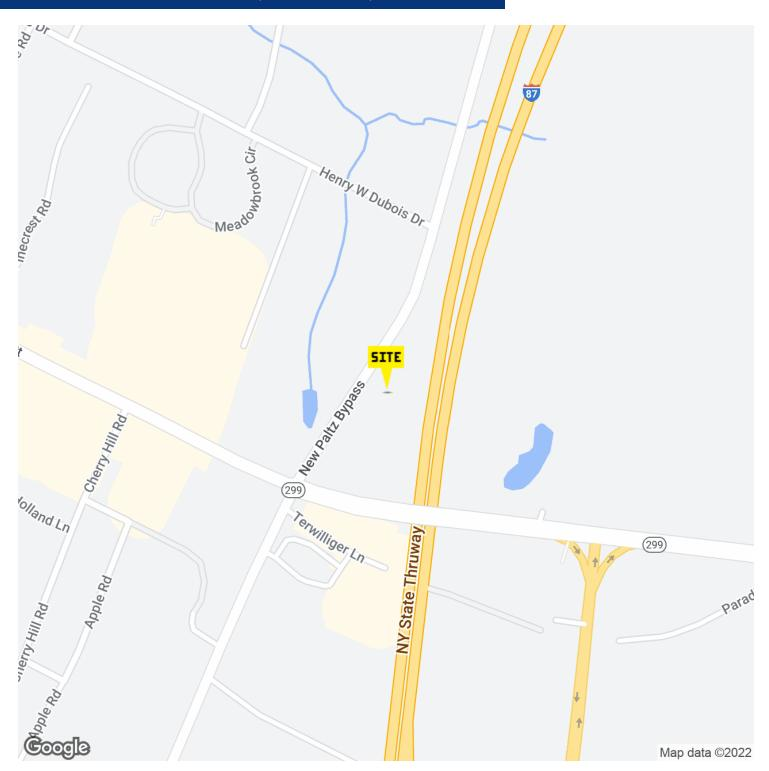
201.703.9700 x139 smilich@thegoldsteingroup.com

## CHRISTOPHER CONWAY





12 N. PUTT CORNERS ROAD, NEW PALTZ, NY 12561



FOR MORE INFORMATION CONTACT:

#### **SCOTT MILICH**

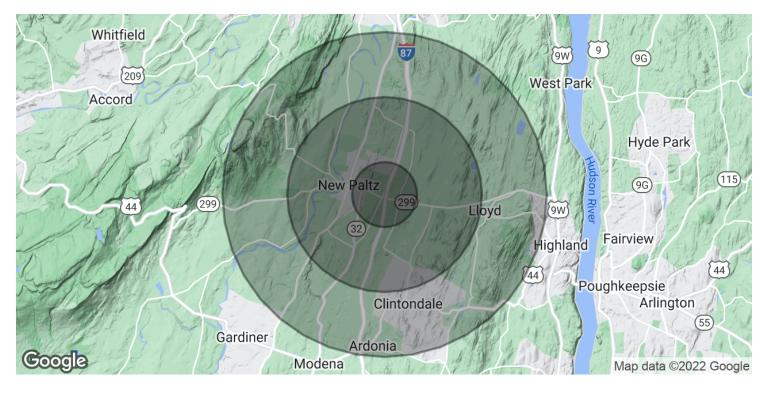
201.703.9700 x139 smilich@thegoldsteingroup.com

### CHRISTOPHER CONWAY





12 N. PUTT CORNERS ROAD, NEW PALTZ, NY 12561



POPULATION	1 MILE	3 MILES	5 MILES
Total Population	4,664	13,834	23,368
Average Age	28.3	35.5	40.1
Average Age (Male)	29.7	36.3	40.6
Average Age (Female)	28.1	36.4	40.7

HOUSEHOLDS & INCOME	1 MILE	3 MILES	5 MILES
Total Households	1,494	5,343	9,663
# of Persons per HH	3.1	2.6	2.4
Average HH Income	\$60,936	\$75,929	\$80,040
Average House Value	\$282,535	\$287,818	\$276,214

 $<sup>^{*}</sup>$  Demographic data derived from 2020 ACS - US Census

#### FOR MORE INFORMATION CONTACT:

### SCOTT MILICH

201.703.9700 x139 smilich@thegoldsteingroup.com

#### CHRISTOPHER CONWAY

