FOR SALE | RETAIL SPACE

EXECUTIVE SUMMARY



OFFERING SUMMARY

Sale Price:	Subject To Offer
Available SF:	1,000 SF
Building Size:	15,600 SF
MLS#:	201201017

PROPERTY OVERVIEW

Well Maintained Retail Strip Plaza on Route 30(Perth Road) Adjacent to Lowes and North of Home Depot, Walmart, Price Chopper, Kohls, Target and More! Fully Occupied with Excellent Cash Flow!

LOCATION OVERVIEW

Located on Route 30 in Amsterdam, heading North.



Steven Lerner

Licensed Associate Real Estate Broker 518.862.0861 x204 slerner@vanguardfine.com

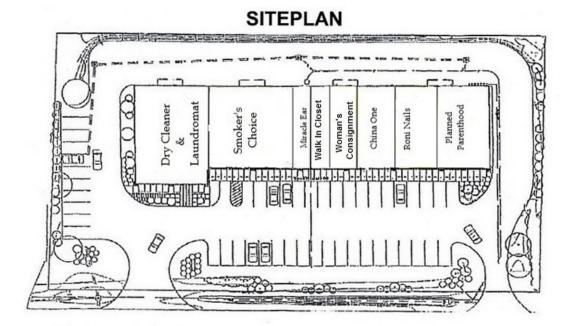


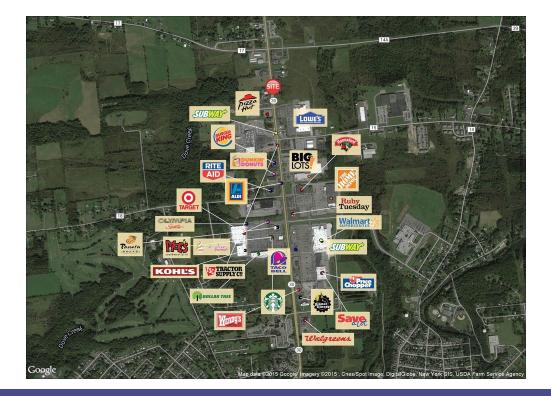
Vanguard-Fine, LLC Commercial Real Estate Professionals is a Licensed Real Estate Broker This plan is for informational purposes only and no representations are made. Current conditions must be confirmed by each prospective buyer/tenant

VANGUARD-FINE, LLC | 518.862.0861 | 1529 WESTERN AVENUE, SUITE #102, ALBANY, NY 12203

FOR SALE | RETAIL SPACE

ADDITIONAL PHOTOS





Steven Lerner Licensed Associate Real Estate Broker 518.862.0861 x204 slerner@vanguardfine.com

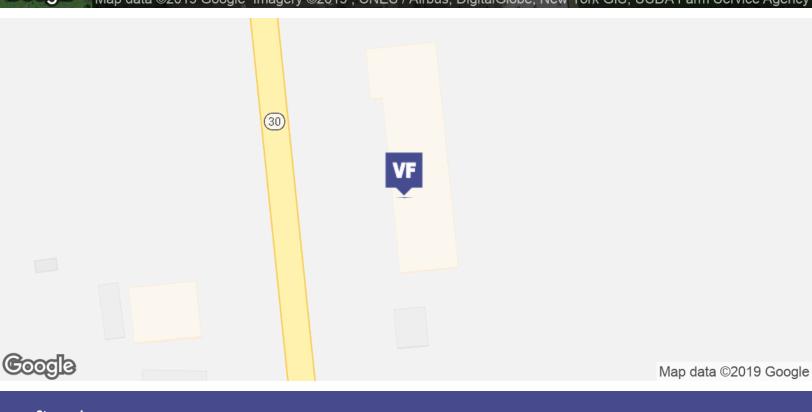


VANGUARD-FINE, LLC | 518.862.0861 | 1529 WESTERN AVENUE, SUITE #102, ALBANY, NY 12203

FOR SALE | RETAIL SPACE

LOCATION MAPS





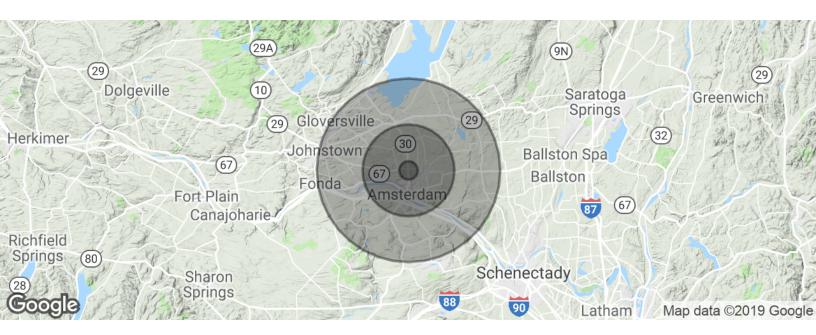
Steven Lerner Licensed Associate Real Estate Broker 518.862.0861 x204 slerner@vanguardfine.com



VANGUARD-FINE, LLC | 518.862.0861 | 1529 WESTERN AVENUE, SUITE #102, ALBANY, NY 12203

FOR SALE | RETAIL SPACE

DEMOGRAPHICS MAP & REPORT



POPULATION	1 MILE	5 MILES	10 MILES
Total population	577	35,053	59,305
Median age	48.6	40.8	42 . I
Median age (Male)	47.5	38.7	40.5
Median age (Female)	49.7	43.0	43.8
HOUSEHOLDS & INCOME	I MILE	5 MILES	10 MILES
		J	io mililio
Total households	233	15,281	25,031
Total households # of persons per HH			
	233	15,281	25,03I

* Demographic data derived from 2010 US Census

Steven Lerner Licensed Associate Real Estate Broker 518.862.0861 x204 slerner@vanguardfine.com

