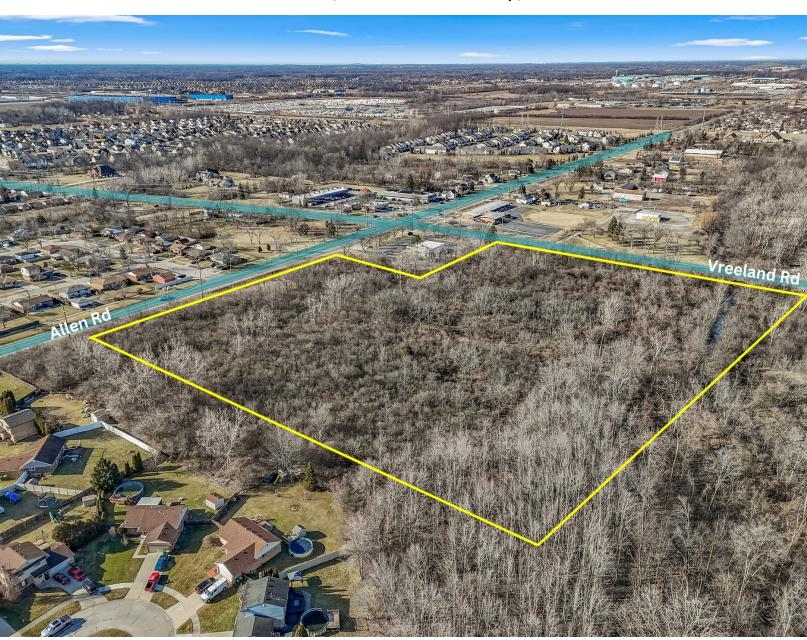


13.5 ACRES ALLEN AND VREELAND

Vreeland Road, Brownstown Township, MI 48183



FOR SALE

248.476.3700

EXCLUSIVELY LISTED BY:

FRANK RAKIPI

Vice President

frakipi@thomasduke.com



OFFERING SUMMARY: Vreeland Road | Brownstown Township, MI 48183



PROPERTY OVERVIEW

13.54 Acres of Vacant Land for Development - Utilities at Site.

OFFERING SUMMARY

Sale Price: \$1,200,000

Lot Size: 13.54 Acres

Price / Acre: \$88,626

Zoning: B-2

PROPERTY HIGHLIGHTS

- Tremendous Development Opportunity in a Growing Market
- Surrounded by New Housing Developments
- Located near Best-in-Class Retailers
- Close Proximity to Schools, Medical Services, and Freeways
- Ideal Single Family or Multi-Family Site



BUILDING/PROPERTY INFORMATION: Vreeland Road | Brownstown Township, MI 48183

BUILDING INFORMATION

Sale Price: \$1,200,000 Price/AC: \$88,626 All at site Utilities:

PROPERTY INFORMATION

13.54 Acres Lot Size:

Property Type: Land

Multifamily Property Subtype:

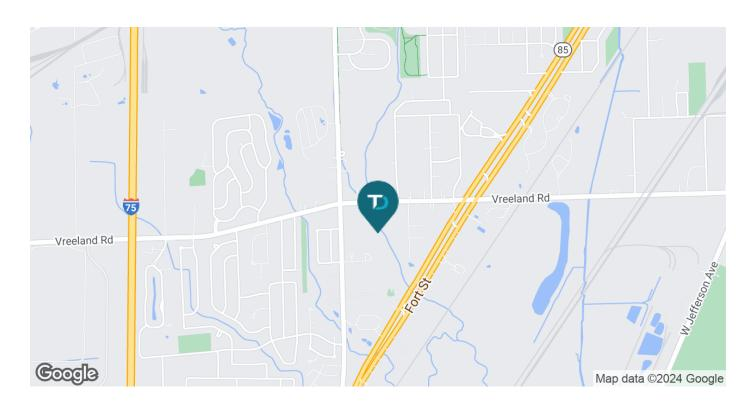
B-2 Zoning

Vreeland Road - 7,146 VPD A Rd - 13,567 VPD Traffic Count:

School District: Gibraltar School District Legal Description: Available Upon Request APN: 70-107-99-0001-005

LOCATION INFORMATION

Located on the Southeast Quadrant of Allen Rd and Vreeland Road in Brownstown Township, just South of Woodhaven's Retail Dis





ADDITIONAL PHOTOS: Vreeland Road | Brownstown Township, MI 48183







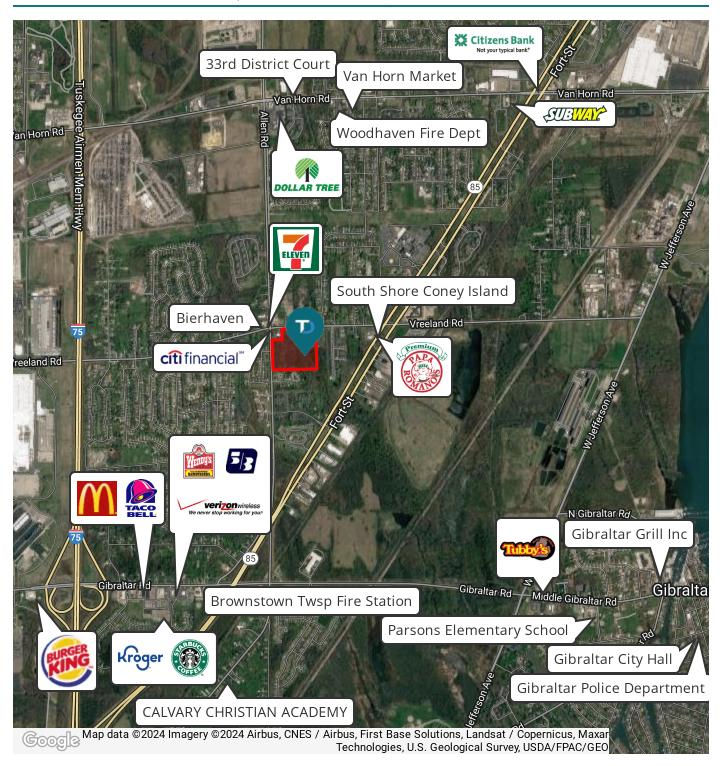
ADDITIONAL PHOTOS: Vreeland Road | Brownstown Township, MI 48183





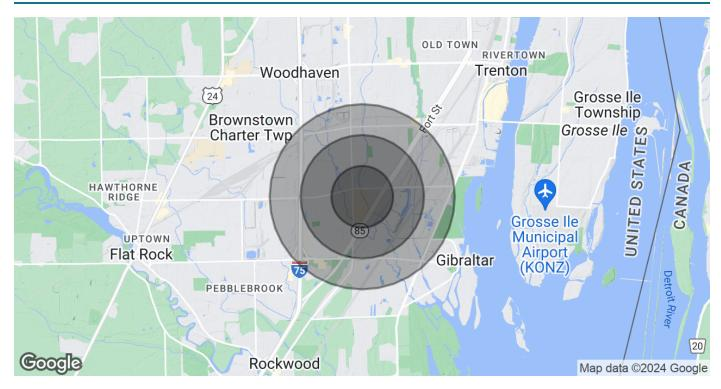


RETAILER MAP: Vreeland Road | Brownstown Township, MI 48183





DEMOGRAPHICS MAP & REPORT: Vreeland Road | Brownstown Township, MI 48183



POPULATION	0.5 MILES	1 MILE	1.5 MILES
Total Population	2,457	8,972	13,871
Average Age	42.5	46.4	45.9
Average Age (Male)	42.4	42.4	41.6
Average Age (Female)	37.7	47.2	47.6
HOUSEHOLDS & INCOME	0.5 MILES	1 MILE	1.5 MILES
Total Households	981	3,615	5,687
# of Persons per HH	2.5	2.5	2.4
Average HH Income	\$65,990	\$82,822	\$81,787
Average House Value	\$128,829	\$157,671	\$156,913

^{*} Demographic data derived from 2020 ACS - US Census