RELIGIOUS PROPERTY FOR SALE





MICHAEL SIMS, CCIM 202-744-8840 MSIMS@CCIM.NET

1

SUMMARY & ZONING

800 I ST NE is situated on the corner of 8th and I Street, NE, Washington, DC. Zoning is RF-1. The lot is 3,001 SF with two structures. Approximately 4,000 square feet religious building, containing two-stories and 1,800 SF residential building. Located in the Stanton Park neighborhood in Old City One tax district. Situated just north of H Street commercial corridor. Potential development opportunity or maintain the existing use.

ZONING DATA

Premises Address: 800 | ST NE WASHINGTON DC 20002

Square/Suffix/Lot: 0910 0810

Zoning District: RF-1 (Permits development of attached rowhouses on small lots)

PUDs: None

Ward 6


Council Member: Charles Allen


ANC: 6A

ANC Chairperson: Amber Gove

SMD: 6A01

Commissioner: Keya Chatterjee











DEMOGRAPHICS & TRANSPORTATION

DEMOGRAPHICS	1 MILE	3 MILE	5 MILE	LOGAN CIRCLE
TOTAL POPULATION	67,241	368,908	781,289	DOWNTOWN TOM ISNW ISNM ISN
HOUSEHOLDS	29,566	171,267	346,135	The White House PENN QUARTER EAST END FEDERAL TRIANGLE REAST END RFK Campus
MEDIAN HH INCOME	\$111,109	\$98,988	\$88,485	United States Capitol Temporarily closed CAPITOL HILL

TRANSPORTATION

TRANSIT/SUBWAY

Union Station M RD	17 min walk	0.9 mi
NoMA-Gallaudet U Transit Stop 🛄 🔞	19 min walk	1.0 mi

COMMUTER RAIL

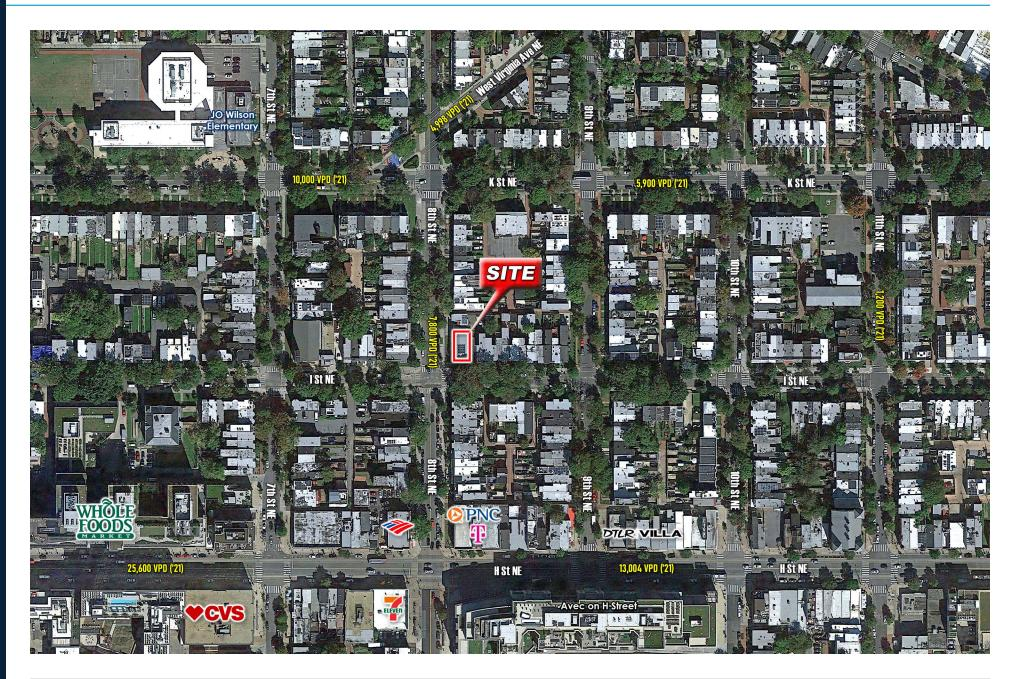
Union Station Commuter Rail (Brunswick, Camden, Penn Lines) 📶 🖪 🕒 🕞	17 min walk	0.8 mi
Union Station Commuter Rail (Manassas, Fredericksburg Lines) ∞	17 min walk	0.8 mi

🛧 AIRPORT

Ronald Reagan Washington National Airport	14 min drive	7.4 mi
Washington Dulles International Airport	49 min drive	29.8 mi
Baltimore-Washington International Airport	46 min drive	30.0 mi



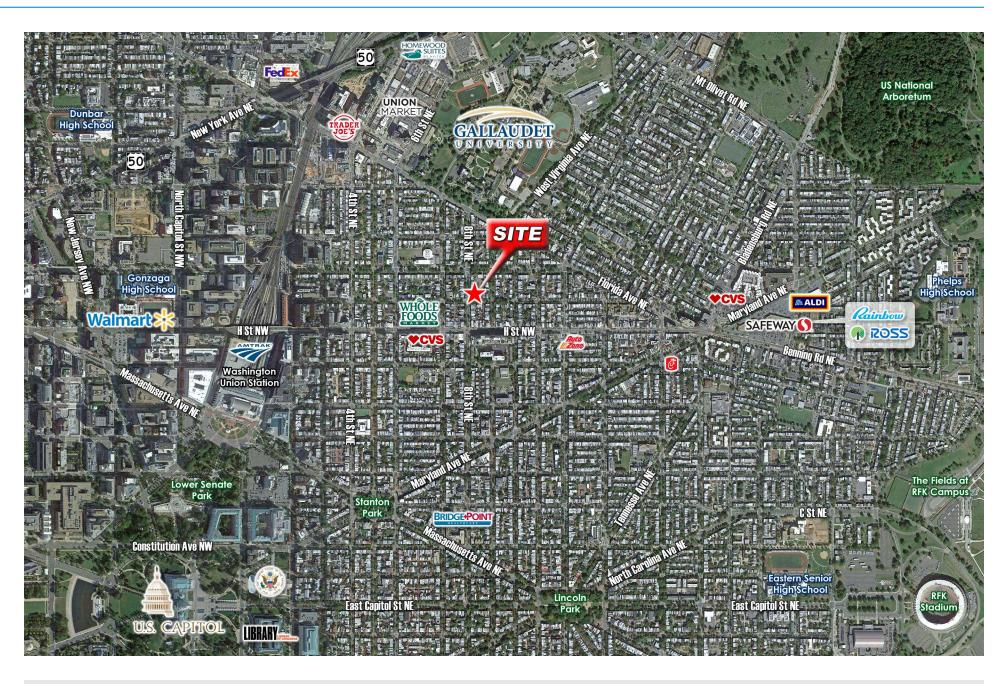
SITE AERIAL







WIDE AERIAL



MICHAEL SIMS, CCIM 202-744-8840 MSIMS@CCIM.NET





PHOTOS

