LOCUST LANE PARCEL

19 LOCUST LN, HOPEWELL JUNCTION, NY 12533

EXECUTIVE SUMMARY





OFFERING SUMMARY

Sale Price: \$1,550,000

Lot Size: 6.59 Acres

Zoning: Commercial

Price / SF: \$5.40

PROPERTY OVERVIEW

Unique retail development property since has it's own traffic signal . Active growing area with rezoning to B-1 (commercial-retail). Likely with B-1 zoning on either side of subject site. Ideal for mini plaza, free standing retail, office, food , bank and kennel. 340 ft. frontage and high density population within 5 miles of site. Town sewer & water nearby. Owner will sell subject to approvals. Call Walt or Brian at Berkshire Hathaway for site tour.

PROPERTY HIGHLIGHTS

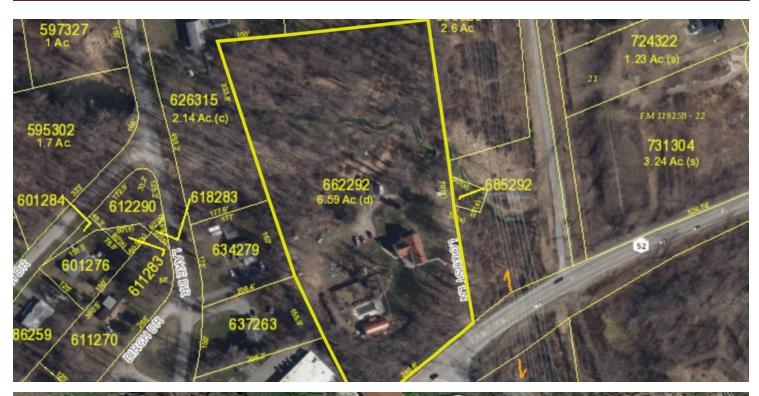
- Traffic signal access across from a busy high school
- High growth corridor
- Municipal sewer/water available nearby

BH Y HS

LOCUST LANE PARCEL

19 LOCUST LN, HOPEWELL JUNCTION, NY 12533

ADDITIONAL PHOTOS



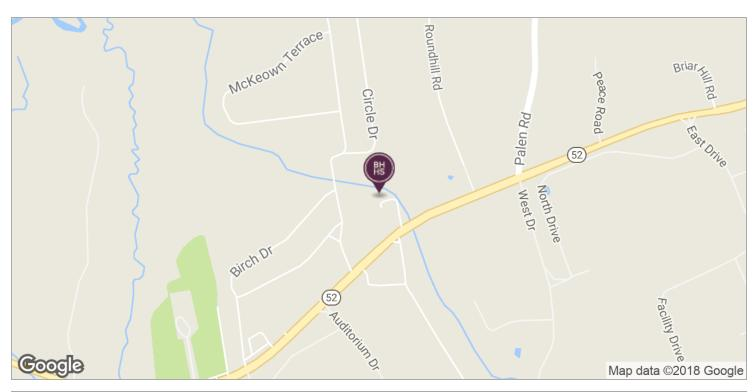


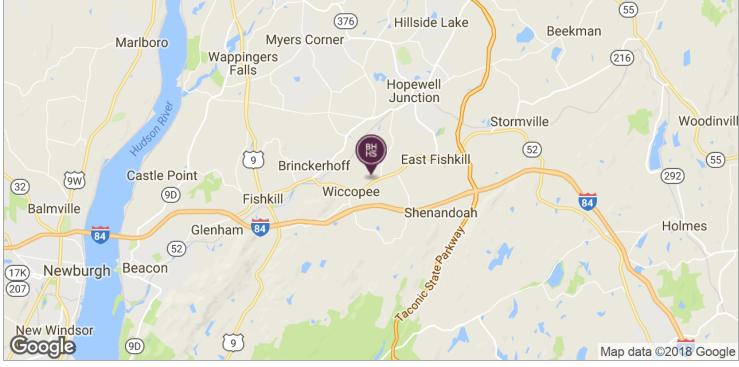
BH Y Y HS

LOCUST LANE PARCEL

19 LOCUST LN, HOPEWELL JUNCTION, NY 12533

LOCATION MAPS



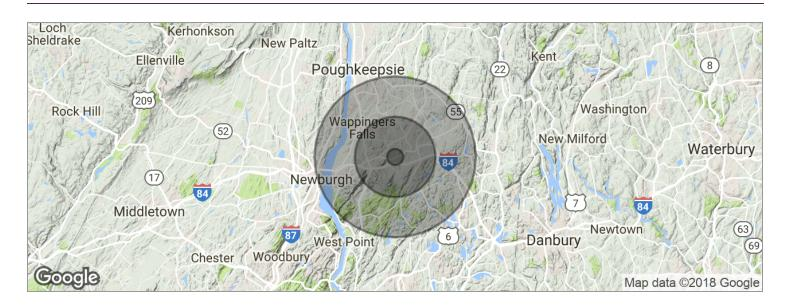


BH 14 BH 14 HS

LOCUST LANE PARCEL

19 LOCUST LN, HOPEWELL JUNCTION, NY 12533

DEMOGRAPHICS MAP



POPULATION	1 MILE	5 MILES	10 MILES
Total population	1,466	49,380	177,665
Median age	41.7	40.4	39.8
Median age (Male)	41.0	38.6	38.7
Median age (Female)	42.3	42.0	39.9
HOUSEHOLDS & INCOME	1 MILE	5 MILES	10 MILES
HOUSEHOLDS & INCOME Total households	1 MILE 532	5 MILES 17,217	10 MILES 61,460
Total households	532	17,217	61,460

^{*} Demographic data derived from 2010 US Census