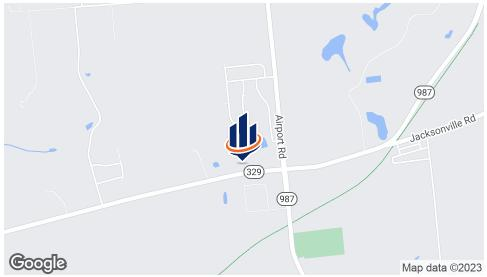


## Property Summary





#### **OFFERING SUMMARY**

Available SF:

Year Built:

Lease Rate: \$14.00 SF/yr (NNN)

Building Size: 2,559 SF

Lot Size: 1.44 Acres

LOT 2126: 1.44 ACTE

Renovated: 2023

Zoning: Commercial

APN: 50610278390889

### **PROPERTY OVERVIEW**

2,559 sq. ft. completed renovated and ready for occupancy. Three months free rent!

Excellent visibility off Rt. 329 - busy intersection at Airport Rd. & Rt. 329. East/West commerce from Nazareth to Whitehall.

Professional Services, retail, distributor, showroom are excellent uses to take advantage of premium visibility. \$14 sq. ft. NNN.

#### PROPERTY HIGHLIGHTS

- 2,559 Sq. ft.
- 3 months free rent
- Excellent visibility
- Retail, Showroom, Professional Services

2.559 SF

1985

## Photos





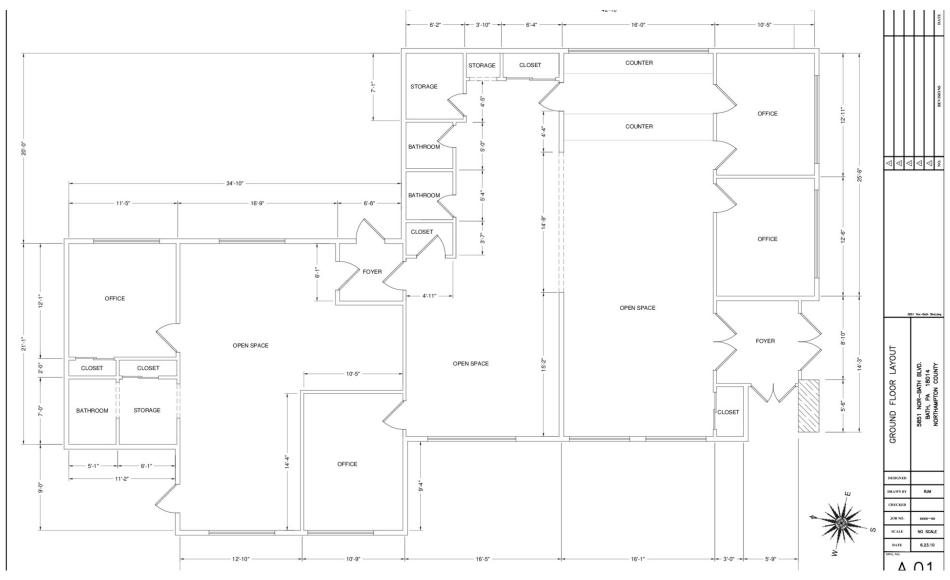




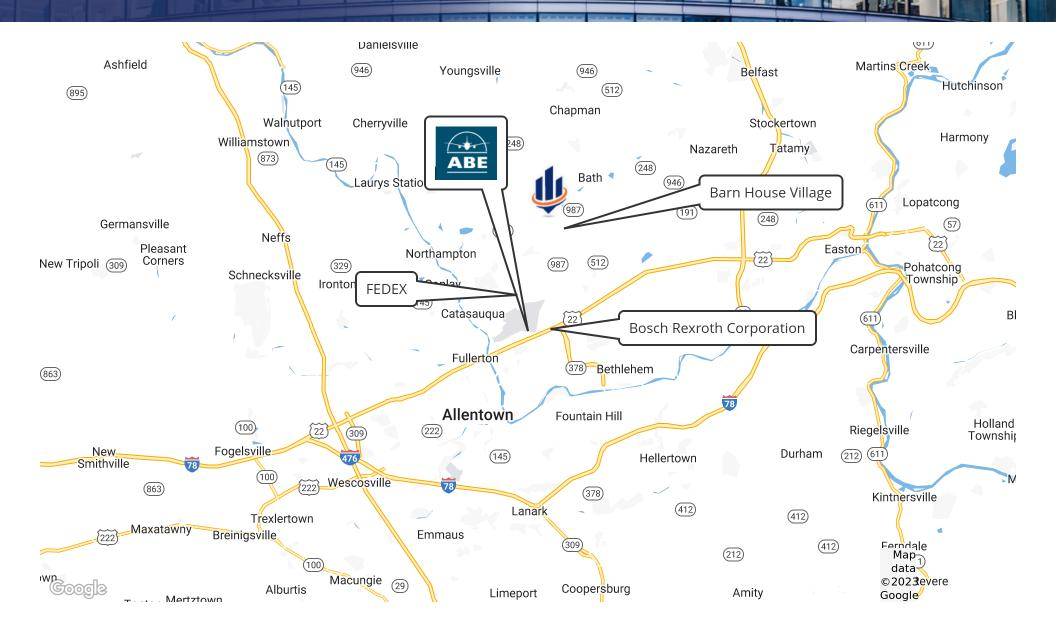




# Floor Plan



## Location Map



# Demographics Map & Report

POPULATION	1 MILE	3 MILES	5 MILES
Total Population	1,127	17,869	78,885
Average Age	49.5	46.9	45.3
Average Age (Male)	49.2	45.8	43.9
Average Age (Female)	50.5	48.2	47.0
HOUSEHOLDS & INCOME	1 MILE	3 MILES	5 MILES
HOUSEHOLDS & INCOME Total Households	<b>1 MILE</b> 444	<b>3 MILES</b> 7,157	<b>5 MILES</b> 32,923
Total Households	444	7,157	32,923

<sup>\*</sup> Demographic data derived from 2020 ACS - US Census

