

Brent Nye





PROPERTY DESCRIPTION

This 9-acre property, currently zoned C3, offers a rare opportunity for heavy industrial use in an area seeing rapid residential growth, with thousands of homes being developed within just a few miles. The land is high, dry, and boasts prime frontage along Route 301, making it one of the last remaining heavy industrial parcels in this highly sought-after location. Ideal for businesses looking for prominent visibility and accessibility on a major thoroughfare.

PROPERTY HIGHLIGHTS

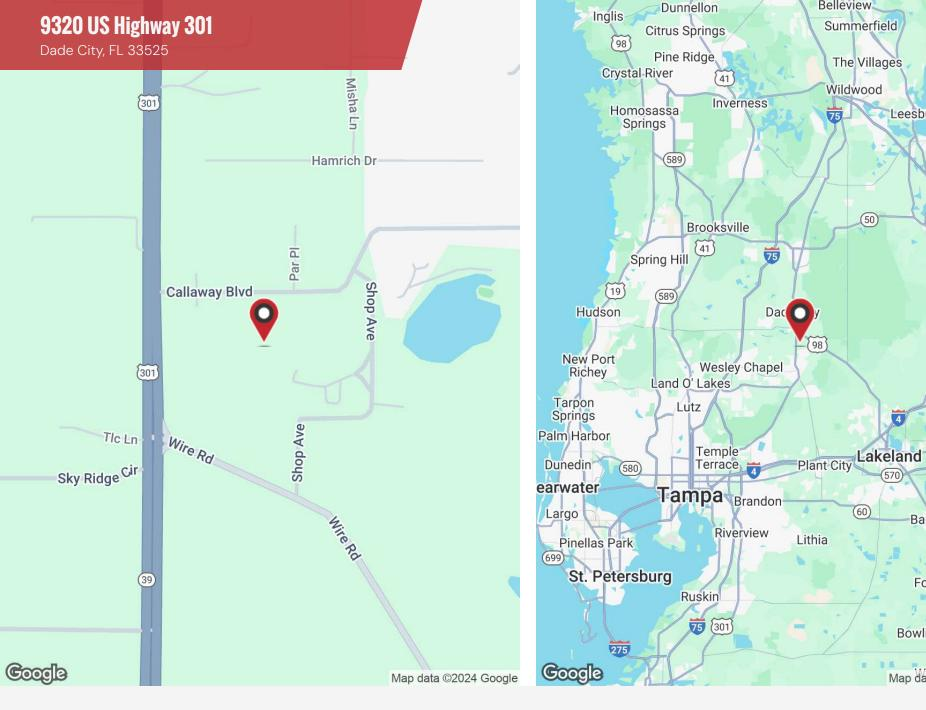
- Zoned C3 | FLU Zoning HI
- Strategic Location Along US Highway 301
- High Visibility for Maximum Exposure

OFFERING SUMMARY

Sale Price: Subject to 0			Subject to Offer
Lot Size:			9 Acres
APN:		23-25-21-0000-00700-0000	
Frontage:	335' on US Hwy 301		
DEMOGRAPHICS	1 MILE	5 MILES	10 MILES
Total Households	750	25,542	57,085
Total Population	1,705	58,909	144,806
Average HH Income	\$83,018	\$73,360	\$94,344

Brent Nve







Partner C: 813.997.3333 brent@nyecommercial.com



Map data ©2024 Google, INEGI

Eustis 44

Mt Dora

Winter Gard

(429)

Davenport

Lake Wale

Haines City

Winter Haven

Clermont

Leesburg

(50)

4

Bartow


98

Bowling Green

Fort Meade

(60)





Brent Nye Partner



9320 US Highway 301

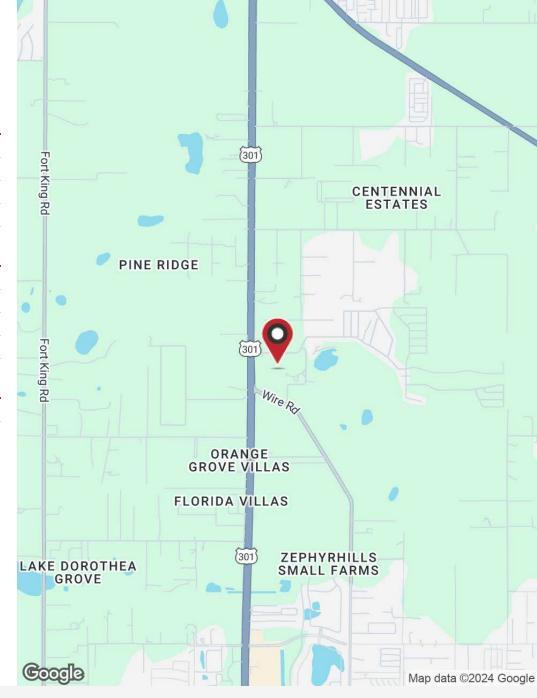
Dade City, FL 33525

POPULATION	1 MILE	5 MILES	10 MILES
Total Population	1,705	58,909	144,806
Average Age	51	49	45
Average Age (Male)	51	48	44
Average Age (Female)	51	50	46
HOUSEHOLDS & INCOME	1 MILE	5 MILES	10 MILES
HOUSEHOLDS & INCOME Total Households	1 MILE 750	5 MILES 25,542	10 MILES 57,085
Total Households	750	25,542	57,085
Total Households # of Persons per HH	750 2.3	25,542 2.3	57,085 2.5

22,500/day

Demographics data derived from AlphaMap

TRAFFIC COUNTS



Brent Nye





BRENT NYE

Partner

Direct: 813.973.0214 **Cell:** 813.997.3333 brent@nyecommercial.com



