COMMERCIAL PAD SITE

13698 MAPLEDALE AVE WOODBRIDGE, VA 22193



OFFERING SUMMARY

Sale Price: **Subject To Offer**

Lease Rate: \$130,000.00 per year

(Ground Lease)

Offering is subject to errors, omissions, prior sale, change in price, or withdrawal without notice.

Lot Size: 1.02 Acres

Zoning: **RPC**

Market: Washington DC

Submarket: Woodbridge/I-95

Corridor

Parcel ID: 8092-54-6877

PROPERTY OVERVIEW

Approximately 1.02 acre pad site available for sale or ground lease. The site is zoned RPC; Residential Planned Community with a commercial designation allowing for many by-right uses including restaurant/fast food, childcare facility, retail, medical, veterinarian facility, church and more! Additional uses allowed with a Special Use Permit include car wash, motor vehicle repair, and boarding/commercial kennel.

LOCATION OVERVIEW

Well located property at the intersection of Mapledale Ave. (7,000 VPD) & Dale Blvd. (18,817 VPD). Just 2 miles to Rt. 294/Prince William Parkway and approximately 5 miles from both I-95 and Rt. 234 Bypass/Dumfries Rd. Surrounded by residential neighborhoods and with 6 schools within a mile radius this site offers a myriad of opportunities for various businesses or services catering to families, students, and residents alike.

PRESENTED BY:

COLEMAN RECTOR PRINCIPAL BROKER

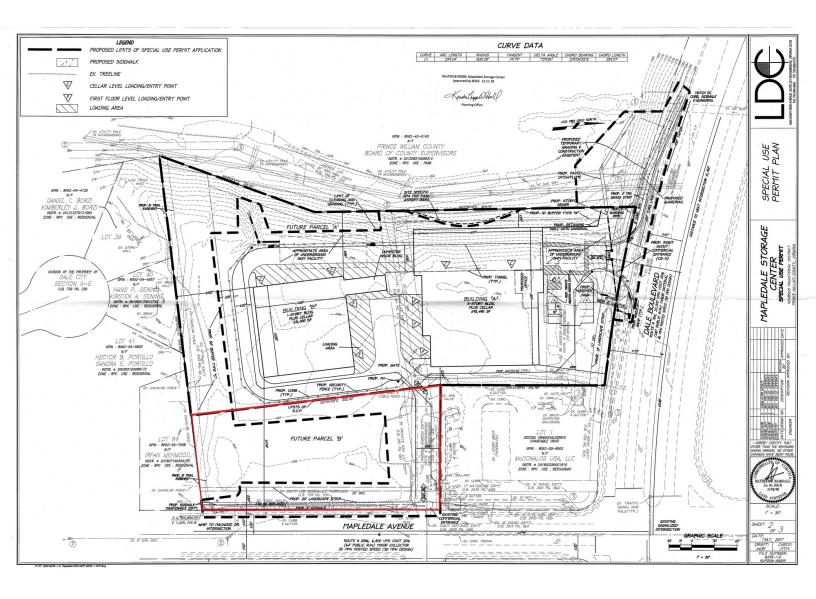
703.366.3189 coleman@weber-rector.com



COMMERCIAL PAD SITE

13698 MAPLEDALE AVE WOODBRIDGE, VA 22193

SITE PLAN



PRESENTED BY:

COLEMAN RECTOR

PRINCIPAL BROKER

703.366.3189

coleman@weber-rector.com

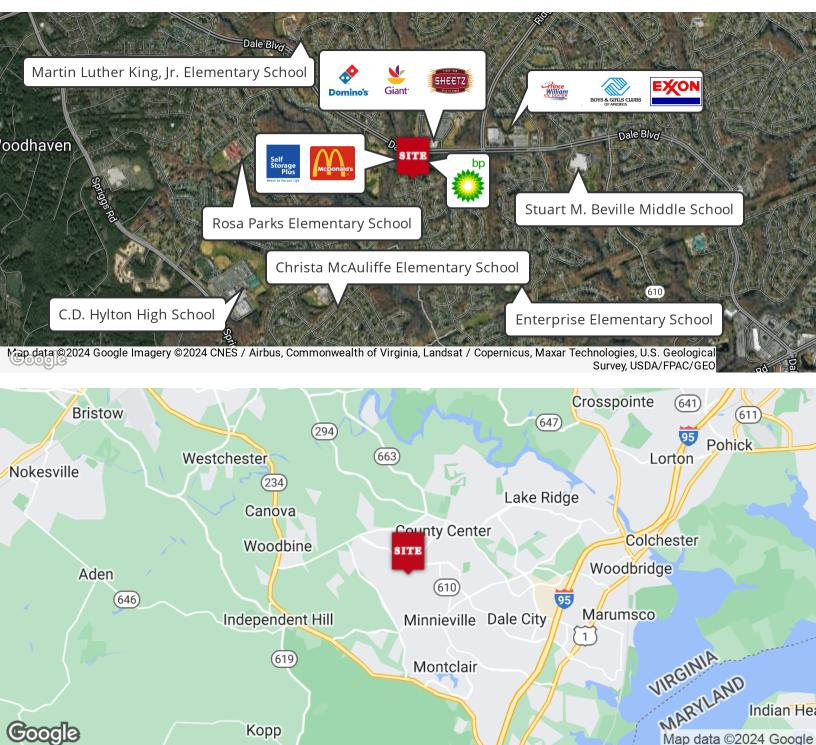
 $Offering\ is\ subject\ to\ errors,\ omissions,\ prior\ sale,\ change\ in\ price,\ or\ with drawal\ without\ notice.$



COMMERCIAL PAD SITE

13698 MAPLEDALE AVE WOODBRIDGE, VA 22193

LOCATION MAP



PRESENTED BY:

COLEMAN RECTOR

PRINCIPAL BROKER

703.366.3189

coleman@weber-rector.com

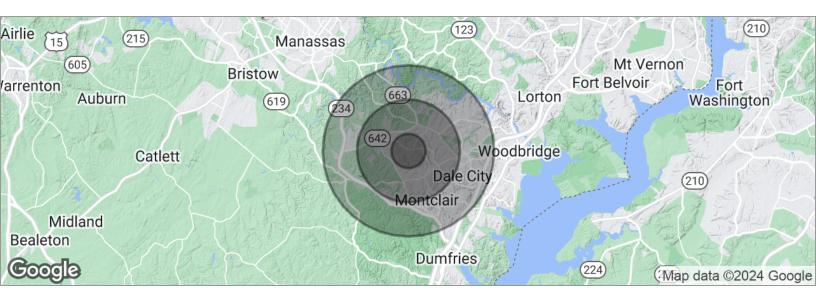
Offering is subject to errors, omissions, prior sale, change in price, or withdrawal without notice.



COMMERCIAL PAD SITE

13698 MAPLEDALE AVE WOODBRIDGE, VA 22193

DEMOGRAPHICS MAP



POPULATION	1 MILE	3 MILES	5 MILES
Total population	13,705	90,051	170,598
Median age	34.8	35.9	36.7
Median age (male)	34.1	35.0	36.3
Median age (Female)	35.0	36.9	37.3
HOUSEHOLDS & INCOME	1 MILE	3 MILES	5 MILES
HOUSEHOLDS & INCOME Total households	1 MILE 3,793	3 MILES 27,491	5 MILES 53,592
Total households	3,793	27,491	53,592

^{*} Demographic data derived from 2020 ACS - US Census



COLEMAN RECTOR

PRINCIPAL BROKER

703.366.3189

coleman@weber-rector.com

Offering is subject to errors, omissions, prior sale, change in price, or withdrawal without notice.

