

LAUREL, MD 20708



LAUREL, MD 20708

PROPERTY OVERVIEW



OFFERING SUMMARY

Sale Price: \$700,000

Price / SF: \$21.14

Lot Size: 0.76 Acres

Zoning: CGO

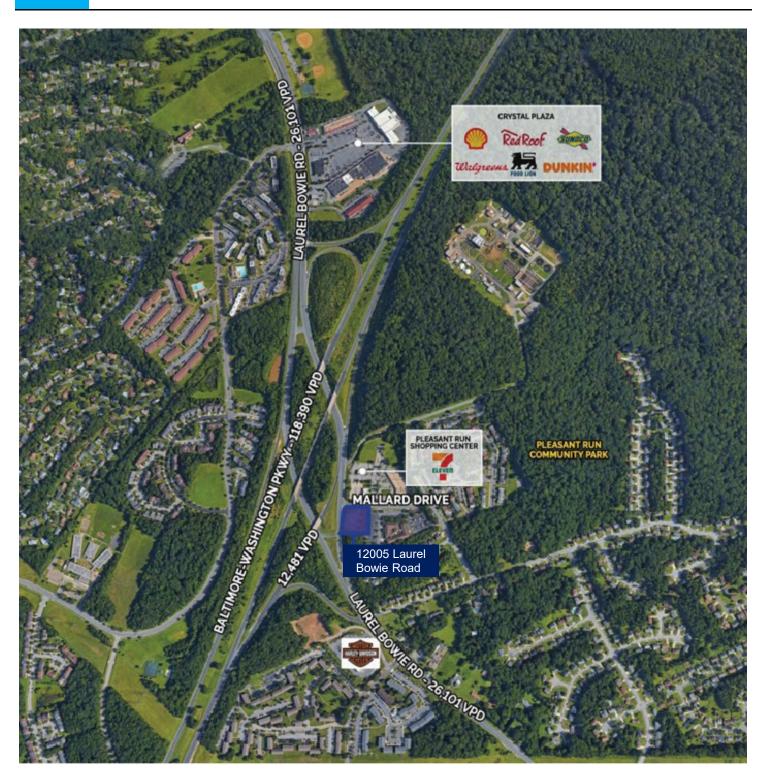
PROPERTY HIGHLIGHTS

- .76 acres on highly visible Laurel Bowie Rd (197)
- Zoned C-G-O.
- Quick access to Baltimore-Washington Parkway (295)
- Easy ingress and egress to 197.

DEMOGRAPHICS	1 Mile	3 Miles	5 Miles
Total Households:	3,426	18,298	56,134
Total Population:	9,192	48,300	153,175
Average HH Income:	\$128,426	\$116,212	\$120,772

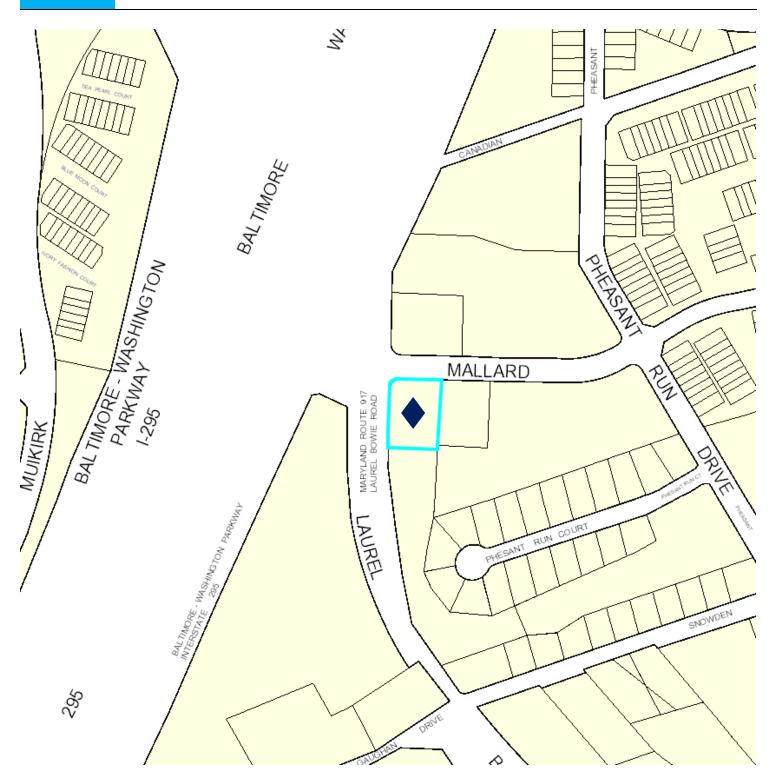
LAUREL, MD 20708

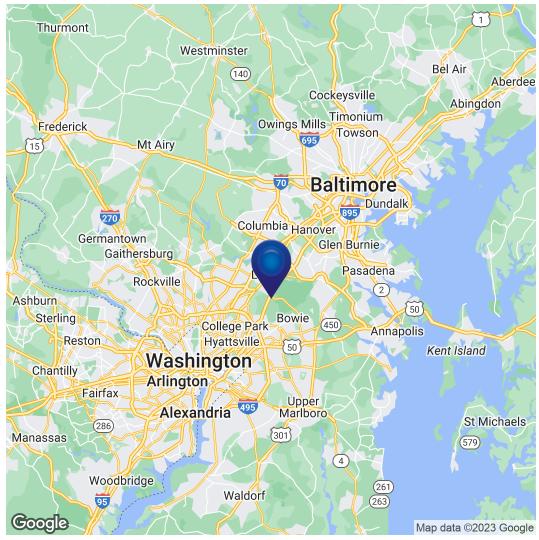
AERIAL



LAUREL, MD 20708

PLAT MAP







Rob Gray Vice President, DC Region Retail 703.394.4843

South Laurel

Montpelier

Mont

This document has been prepared by Colliers for advertising and general information only. Colliers makes no guarantees, representations or warranties of any kind, expressed or implied, regarding the information including, but not limited to, warranties of content, accuracy and reliability. Any interested party should undertake their own inquiries as to the accuracy of the information. Colliers excludes unequivocally all inferred or implied terms, conditions and warranties arising out of this document and excludes all liability for loss and damages arising there from. This publication is the copyrighted property of Colliers and / or its licensor(s). © 2024. All rights reserved. This communication is not intended to cause or induce breach of an existing listing agreement.