

503 & 523 URBAN LOOP ROAD SAN ANTONIO, TEXAS

LOCATION:	The property is located in downtown San Antonio. It fronts Urban Loop Road on the east and IH-35 (elevated) to the west.			
SIZE:	1.87 +/- Acres which includes a 16.854 +/- SF warehouse building			
UTILITIES:	Electricity:	Available		
	Sewer:	Available		
	Water:	Available		
	Gas:	Available		
	Prospective buyers should retain an independent engineer to verify the location, accessibility, and available capacity of all utilities.			
ZONING:	Downtown District, San Antonio			
	Prospective buyers should verify the zoning and permitted uses for this property with the appropriate governing authority.			
DEMOGRAPHICS:	2023 ESRI Estim	nates Population	Average Household Income	
	1-mile radius	s 16,962	\$68,792	

3-mile radius

5-mile radius

Source	e: U.S. Bure	au of the	Census,	2020	Census	of Population	and
Housi	ng. ESRI fore	casts for 20)23 and 2	028.			

141,471

347,783

\$64,115

\$66,723



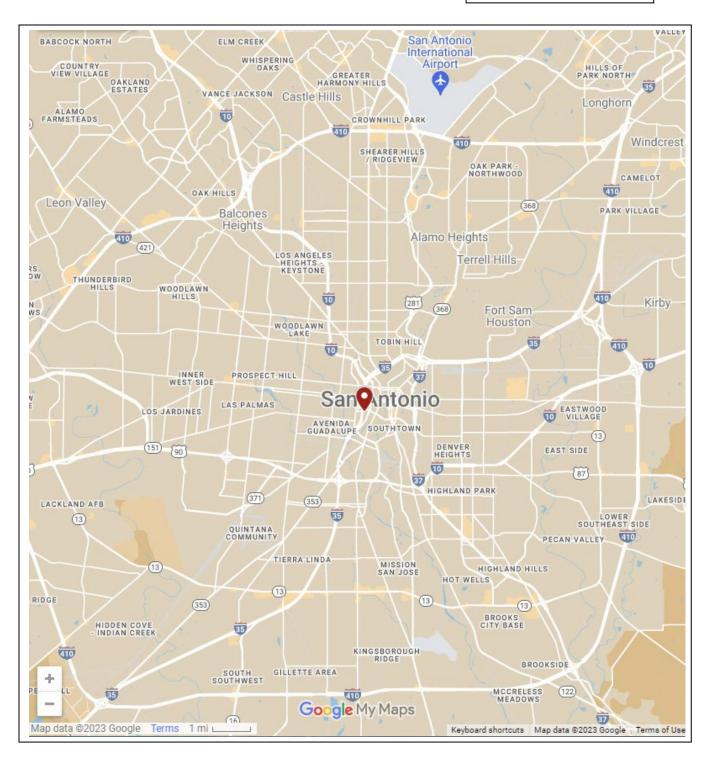
FLOOD PLAIN:	The Federal Emergency Management Agency maps do not appear to indicate any floodplain on the site.		
EASEMENTS:	Contact Broker		
DEED RESTRICTIONS:	None		
POTENTIAL USE:	This property would suit a variety of commercial or residential uses that are typical in downtown.		
INVESTMENT:	Contact Broker		
COMMENTS:	□ This property is a redevelopment site.		
	□ The site is within one block of the UTSA Downtown Campus.		
	□ HEB Headquarters is located one and a half blocks to the east of the site.		

FOR INFORMATION CONTACT: ELDON ROALSON, CCIM OR MATT HOWARD Phone: (210) 496-5800 · Email: <u>eldon@roalson.com/mhoward@roalson.com</u>

www.roalson.com

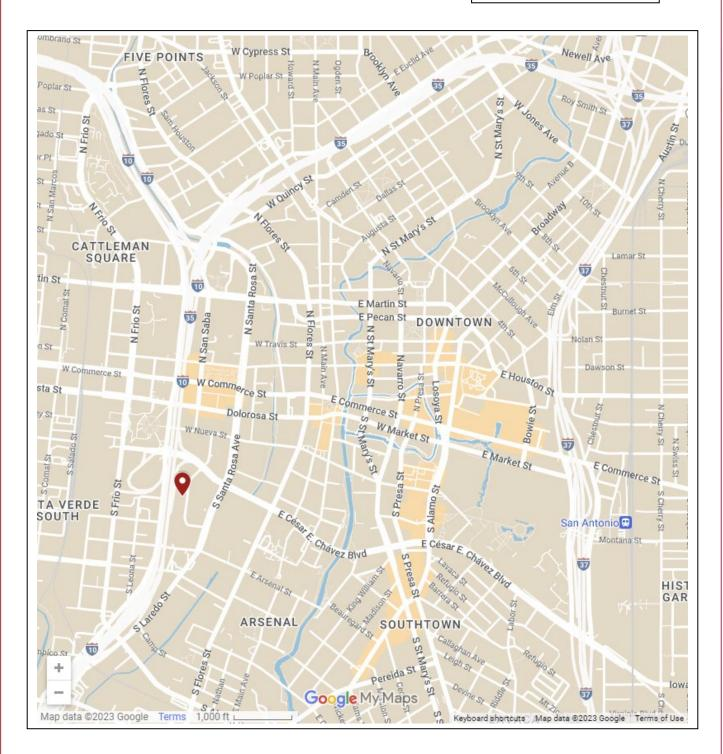


Location Map





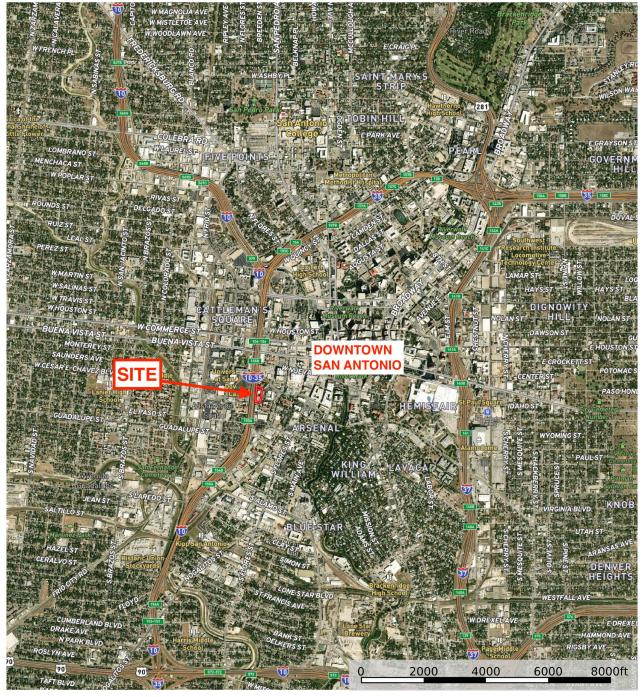
Area Map





Aerial Map

Urban Loop Texas, 1.87 AC +/-



D Boundary

Matt Howard mhoward@roalson.com

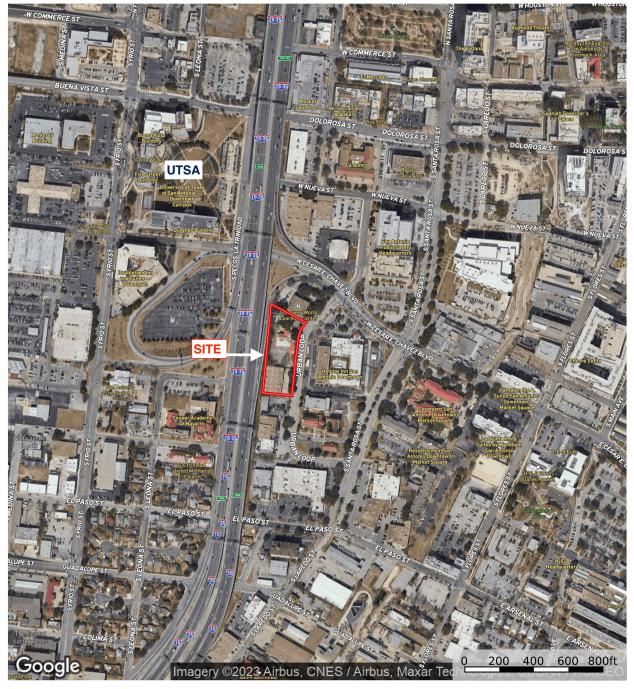


The information contained herein was obtained from sources deemed to be reliable. Land id^m Services makes no warranties or guaranteer as to the completeness or accuracy thereof.



Aerial Map

Urban Loop Texas, 1.87 AC +/-



D Boundary

Matt Howard mhoward@roalson.com

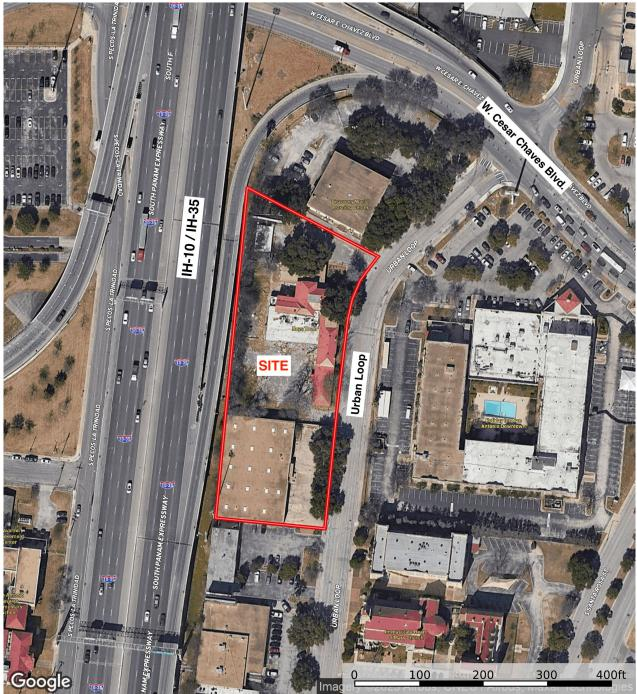




Roalson Interests, Inc. _ Real Estate Services

Aerial Map

Urban Loop Texas, 1.87 AC +/-



D Boundary

Matt Howard mhoward@roalson.com



The information contained herein was obtained from sources deemed to be reliable. Land id[™] Services makes no warranties or guarantee as to the completeness or accuracy thereof.



DEMOGRAPHIC OVERVIEW

URBAN LOOP ROAD, SAN ANTONIO, TX

August 20, 2023

	1.0 Miles:	3.0 Miles:	5.0 Miles:
Population			
2020 Census	15,744	142,061	353,687
2023 Estimate	16,962	141,471	347,783
5 Year Projection	18,478	142,978	343,263
Households			
2020 Census	5,813	53,125	126,083
2023 Estimate	6,645	54,567	127,074
5 Year Projection	7,883	57,327	128,776
2023 Population by Race			
White	44.0%	40.4%	40.4%
Black	7.8%	4.8%	5.1%
Asian or Pacific Islander	2.0%	1.1%	1.0%
American Indian	1.1%	1.6%	1.5%
2023 Population by Ethnicity			
Hispanic Origin	67.1%	80.3%	80.2%
2023 Total Housing Units			
Owner-Occupied	1,438	25,291	66,075
Renter-Occupied	5,207	29,276	60,999
Average Household Size	1.90	2.45	2.62
2023 Household Income			
Income \$ 0 - \$15,000	25.4%	19.0%	17.7%
Income \$ 15,000 - \$24,999	12.4%	13.9%	13.1%
Income \$ 25,000 - \$34,999	8.3%	11.2%	12.1%
Income \$ 35,000 - \$49,999	9.9%	13.6%	14.3%
Income \$ 50,000 - \$74,999	16.0%	16.7%	17.1%
Income \$ 75,000 - \$99,999	10.0%	9.8%	9.6%
Income \$ 100,000 - \$149,999	7.7%	8.7%	8.9%
Income \$ 150,000 - \$199,999	5.3%	3.5%	3.4%
Income \$200,000 +	5.1%	3.5%	3.9%
Average Household Income	\$68,792	\$64,115	\$66,723
Median Household Income	\$40,111	\$40,286	\$41,315
Per Capita Income	\$28,450	\$24,786	\$24,740

Source: U.S. Bureau of the Census, 2020 Census of Population and Housing. ESRI forecasts for 2023 and 2028.

PROPERTY DISCLOSURE STATEMENT

As to the subject property, Roalson Interests, Inc. ("Broker") makes no warranties, representations or guarantees regarding the structural integrity, soundness or suitability, for any purpose, of any improvements which may be located on the property. Furthermore, Broker makes no warranties, representations or guarantees regarding any prior uses of the property or the nature and condition of the property, including, without limitation, (1) the water, soil and geology and the existence of any environmental hazards or conditions thereon (including, but not limited to, the presence of underground storage tanks, asbestos, radon, contaminated soil or hazardous substances), or the property's compliance with any applicable laws rules or regulations regarding such substances; and (2) the compliance of the property or its operation (past, present or future) with any building codes, laws, ordinances or regulations of any government or other body.

Broker does not have the technical expertise to either determine whether any improvements are in compliance with ADA requirements or to advise a principal on the requirements of the ADA. You are advised to contact an attorney, contractor, architect, engineer or other qualified professional of your own choosing to determine to what degree, if at all, ADA impacts the subject property.

Regarding the above items, any potential PURCHASER will rely solely on its own investigation of the property. Any information provided or to be provided, with respect to the property by Broker was obtained from sources deemed reliable but is in no way warranted or guaranteed by Broker. Broker has not made any independent investigation or verification of such information, and does not make any representations as to the accuracy or completeness of such information.

> BROKER: ROALSON INTERESTS, INC. 18618 TUSCANY STONE, SUITE 200 SAN ANTONIO, TEXAS 78258



Information About Brokerage Services

Texas law requires all real estate licensees to give the following information about brokerage services to prospective buyers, tenants, sellers and landlords.

TYPES OF REAL ESTATE LICENSE HOLDERS:

- A BROKER is responsible for all brokerage activities, including acts performed by sales agents sponsored by the broker.
- A SALES AGENT must be sponsored by a broker and works with clients on behalf of the broker.

A BROKER'S MINIMUM DUTIES REQUIRED BY LAW (A client is the person or party that the broker represents):

- Put the interests of the client above all others, including the broker's own interests;
- Inform the client of any material information about the property or transaction received by the broker;
- Answer the client's questions and present any offer to or counter-offer from the client; and
- Treat all parties to a real estate transaction honestly and fairly.

A LICENSE HOLDER CAN REPRESENT A PARTY IN A REAL ESTATE TRANSACTION:

AS AGENT FOR OWNER (SELLER/LANDLORD): The broker becomes the property owner's agent through an agreement with the owner, usually in a written listing to sell or property management agreement. An owner's agent must perform the broker's minimum duties above and must inform the owner of any material information about the property or transaction known by the agent, including information disclosed to the agent or subagent by the buyer or buyer's agent.

AS AGENT FOR BUYER/TENANT: The broker becomes the buyer/tenant's agent by agreeing to represent the buyer, usually through a written representation agreement. A buyer's agent must perform the broker's minimum duties above and must inform the buyer of any material information about the property or transaction known by the agent, including information disclosed to the agent by the seller or seller's agent.

AS AGENT FOR BOTH - INTERMEDIARY: To act as an intermediary between the parties the broker must first obtain the written agreement of each party to the transaction. The written agreement must state who will pay the broker and, in conspicuous bold or underlined print, set forth the broker's obligations as an intermediary. A broker who acts as an intermediary:

- Must treat all parties to the transaction impartially and fairly;
- May, with the parties' written consent, appoint a different license holder associated with the broker to each party (owner and buyer) to communicate with, provide opinions and advice to, and carry out the instructions of each party to the transaction.
- Must not, unless specifically authorized in writing to do so by the party, disclose:
 - that the owner will accept a price less than the written asking price;
 - that the buyer/tenant will pay a price greater than the price submitted in a written offer; and
 - any coincidental information or any other information that a party specifically instructs the broker in writing not to disclose, unless required to do so by law.

AS SUBAGENT: A license holder acts as a subagent when aiding a buyer in a transaction without an agreement to represent the buyer. A subagent can assist the buyer but does not represent the buyer and must place the interests of the owner first.

TO AVOID DISPUTES, ALL AGREEMENTS BETWEEN YOU AND A BROKER SHOULD BE IN WRITING AND CLEARLY ESTABLISH:

- The broker's duties and responsibilities to you, and your obligations under the representation agreement.
- Who will pay the broker for services provided to you, when payment will be made and how the payment will be calculated.

LICENSE HOLDER CONTACT INFORMATION: This notice is being provided for information purposes. It does not create an obligation for you to use the broker's services. Please acknowledge receipt of this notice below and retain a copy for your records.

Roalson Interests, Inc.	0338503		(210)496-5800
Licensed Broker /Broker Firm Name of	r License No.	Email	Phone
Primary Assumed Business Name			
Designated Broker of Firm	License No.	Email	Phone
Eldon Roalson	214067	eldon@roalson.com	(210)445-5858
Licensed Supervisor of Sales Agent/	License No.	Email	Phone
Associate			
Matthew Howard	603462	mhoward@roalson.com	(210)865-4411
Sales Agent/Associate's Name	License No.	Email	Phone
	Buyer/Tenant/Seller/Landlord Initials	Date	
Regulated by the Texas Real Esta	te Commission	Information available	e at www.trec.texas.gov IABS 1-0 Date