

7,000-11,000 SF Office Space and 10,000 SF Warehouse

301 Greystone Boulevard Columbia, South Carolina, 29210



Property Details

- •Located near Downtown Columbia
 - Class A Office Space Available: +/- 7.000-11.000 SF
- Warehouse Space Available: +/- 10.000 SF
- **•Owner Pays Utilities & Taxes**
- Utilities:
 All Public Utilities Available
 - •16' Ceiling Heights
 - Drive-In Doors
 - Loading Docks

Exclusively Presented By: W. Rhett Kelly Office: 803-359-9571 Cell: 803-238-2819 rkelly@rlbryan.com

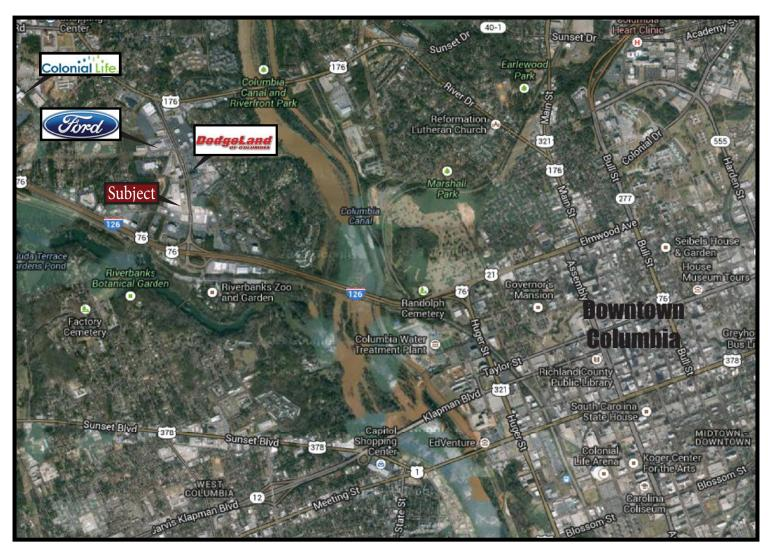
Lease: \$14 per SF Office/ \$7 per SF Warehouse

Being leased by owner agent.



7,000-11,000 SF Office Space and 10,000 SF Warehouse

301 Greystone Boulevard Columbia, South Carolina, 29210



Directions:

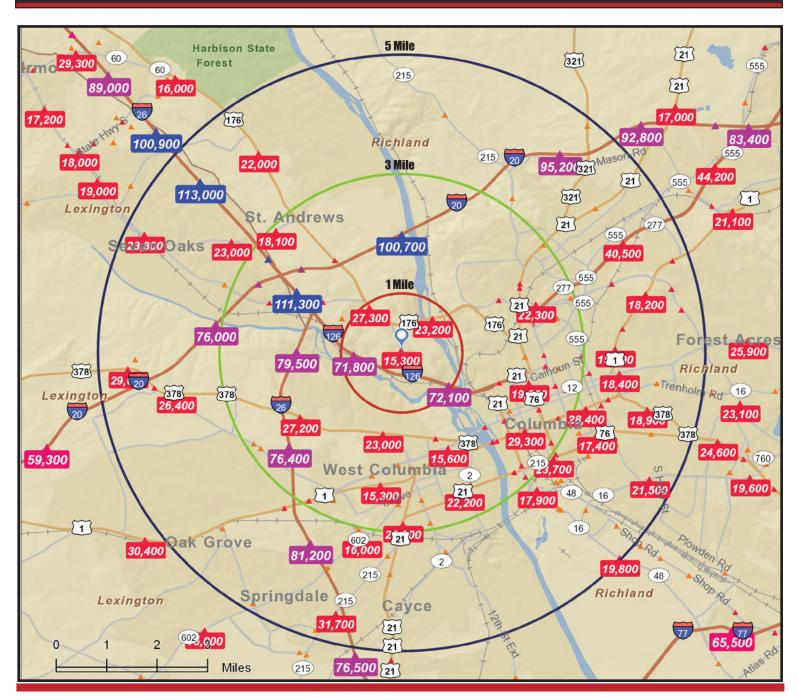
•I-126 Toward Downtown Columbia
•Take the Riverbanks Zoo Exit Towards Greystone Boulevard
•Right onto Greystone Boulevard
•Property on Left

Exclusively Presented By:
W. Rhett Kelly
Office: 803-359-9571
Cell: 803-238-2819
rkellv@rlbrvan.com



7,000-11,000 SF Office Space and 10,000 SF Warehouse

301 Greystone Boulevard Columbia, South Carolina, 29210



Exclusively Presented By: W. Rhett Kelly Office: 803-359-9571 Cell: 803-238-2819 rkelly@rlbryan.com




7,000-11,000 SF Office Space and 10,000 SF Warehouse

301 Greystone Boulevard Columbia, South Carolina, 29210

955 Old Cherokee Road Lexington, South Carolina 29072 803-359-9571 • 803-359-7025 (fax) WWW.SVREALTY.COM













Exclusively Presented By: W. Rhett Kelly Office: 803-359-9571 Cell: 803-238-2819 rkelly@rlbryan.com



955 Old Cherokee Road Lexington, South Carolina 29072 803-359-9571 • 803-359-7025 (fax) WWW.SVREALTY.COM

7,000-11,000 SF Office Space and 10,000 SF Warehouse

301 Greystone Boulevard Columbia, South Carolina, 29210













Exclusively Presented By: W. Rhett Kelly Office: 803-359-9571 Cell: 803-238-2819 rkelly@rlbryan.com



THE R.L. BRYAN COMPANY (PORTION) RICHLAND

Location

Address: 301 Greystone Blvd

City: Columbia
State: South Carolina
Zip Code: 29210
County: Richland

Tax Map ID:

Property Information

Year Built: 1969 Condition: Good

Area

Office: 24,000.00 sq ft/2,230.56 sq m Manu./Warehouse: 66,000.00 sq ft/6,134.04 sq m

Total: Subdividable 24,000.00sq ft/2,230.56sq m to 90,000.00

Construction sq ft/8,364.60sq m

Floor: 8"-18" Concrete
Walls: Block and Brick
Roof: Standing Seam

Columns: Steel

Interior Features

Height Under Beam (Center): 16.00 ft/4.88 m
Clear Height at Center: 16.00 ft/4.88 m
Height Under Beam (Eaves): 16.00 ft/4.88 m
Clear Height at Eaves: 16.00 ft/4.88 m

Clear Span Distance:

Column Spacing: 40'x30'; 24'x24'

Heated Area: 100%
Air Conditioned Area: 62%
Lighting Type: Fluorescent
Sprinkler Coverage: 100% Wet

Exterior Features

Drive in Doors: 4

Loading Docks:

Parking Spaces:

Site Size: 15.00 ac/6.07 ha
Addtl. Land Available: 6.00 ac/2.43 ha
Former Use: Warehouse

Transportation Accessibility

Closest Interstate

Interstate-126: 0.44 mi/0.71 km

Closest Port

Charleston: 115.83 mi/186.37 km

Closest Rail Line

CSX: 0.36 mi/0.58 km

Rail Access: No

Closest Commercial Airport

Columbia Metro: 8.70 mi/14.00 km

Closest Civil Airport

Columbia Owens Downtown: 6.90 mi/11.10 km





Utilities and Service

Water Service Provider: City of Columbia
Water Main Diameter: 8.00 in/20.32 cm

Comments:

Sewer Service Provider: Columbia/Metro
Sewer Type (Force or Gavity): Gravity

Sewer Main Diameter: 8.00 in/20.32 cm

Comments:

Natural Gas Provider: South Carolina Electric a
Natural Gas Line Diameter: 4.00 in/10.16 cm

Comments:

Electricity Provider: South Carolina Electric and Gas

Electrical Comments:

Telecommunications Yes

Provider:

Fiber Optics Provider: Not Determined

Cable Provider: Yes

Fire Department: Columbia Fire Servicee
Distance to Fire 2.24 mi/3.60 km

Department:

Fire Dept.'s ISO Rating

0/0



THE R.L. BRYAN COMPANY (PORTION) RICHLAND

General Information

County Development Status: Census Tract: 45079010403

Per Capita Income for County: \$34,434 Housing Units in Tract: 2,187

Avg. Hourly Wage for County: \$17.22 (2000 Census)

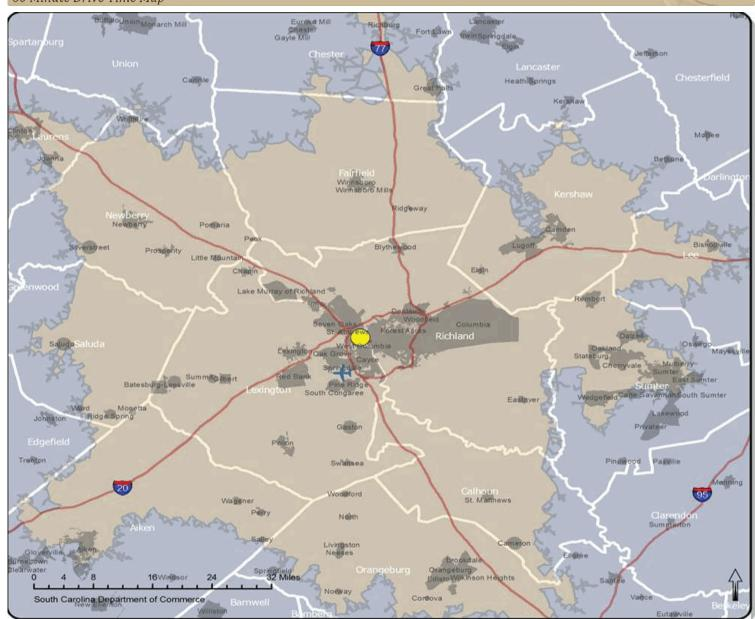
Subject Property Inside City Limits: Not Determined Census Tract Pop.: 3,826

School District: Richland 1 (2000 Census)

Median Age in Tract: 30.6

Tax District: Columbia (2000 Census)

60 Minute Drive Time Map



Note: The data represented on this flyer and its associated maps are subject to frequent changes. The South Carolina Department of Commerce does not maintain all data associated with this product and although the maps and data are believed to be fundamentally accurate, no guarantees as to their accuracy or completeness are expressed or implied.

Data sources include the following: South Carolina Department of Commerce, South Carolina's County and Regional Economic Development Agencies, Environmenta Systems Research Institute, Inc. (ESRI), South Carolina Budget and Control Board, South Carolina Geodetic Survey and South Carolina Department of Natural Resources.