

REDEVELOPMENT PROPERTY FOR SALE

1054 & 1060 East Front St

executive summary



SALE PRICE:	\$2,850,000
LOT SIZE:	1.24 ACRES
APN#:	28-51-558-004-00 & 28-51- 558-002-00
ZONING:	C-3 COMMUNITY CENTER

PROPERTY OVERVIEW

In Commercial Real Estate, it's all about location, location, location. There are only a few true marquee corners in a real estate market, and this is one of them. This 1.2 Acre property is located at the SW corner of E Front Street (US-31) and Garfield Road intersection. These two roads are both main feeder's that converge and funnel approx. 50,000 cars per day into Traverse City from the East and the South. Zoned C-3 Community Center District, this property has a multitude of allowable uses with a max building height of 45' and an 80% Impervious Surface maximum.

Just a few minute walk or quick bike ride to West Grand Traverse Bay or Downtown Traverse City.

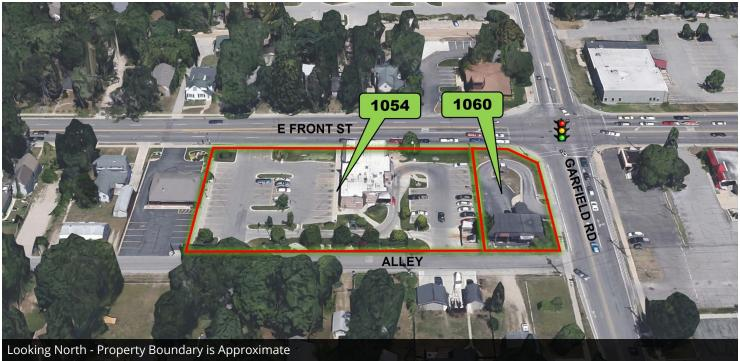
PROPERTY HIGHLIGHTS

- Large Corner Location
- 50,000 Cars Per Day
- Redevelopment Opportunity
- 1054 3726 SF / 1 AC / Built 2001
- 1060 728 SF / .24 AC / Built 1976 / Remodel 1994














1054 & 1060 East Front St


















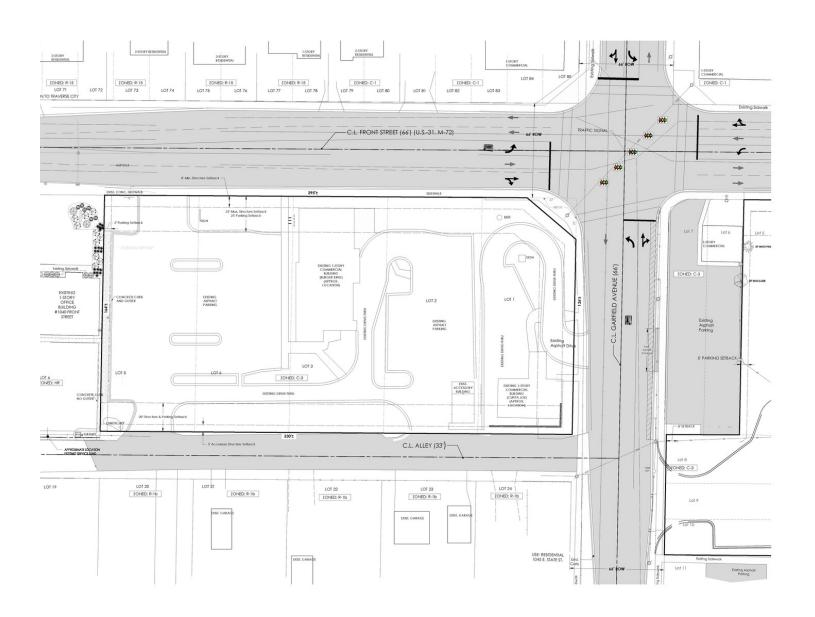












Existing Site Conditions









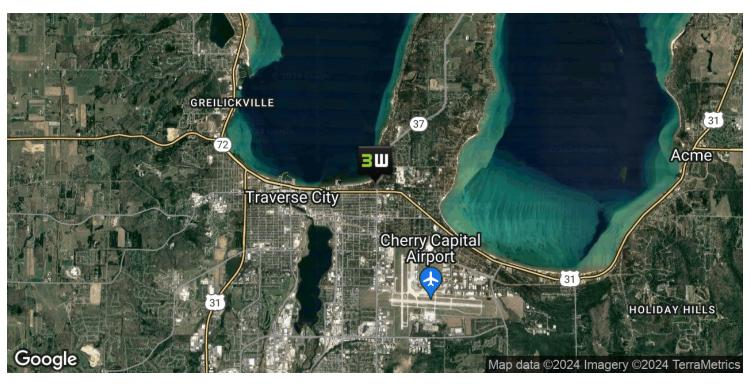


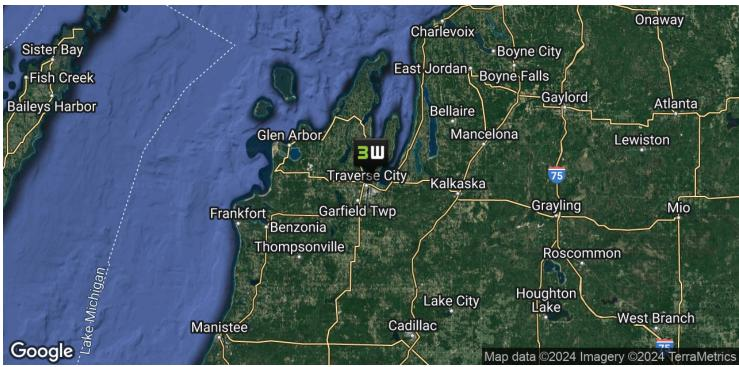






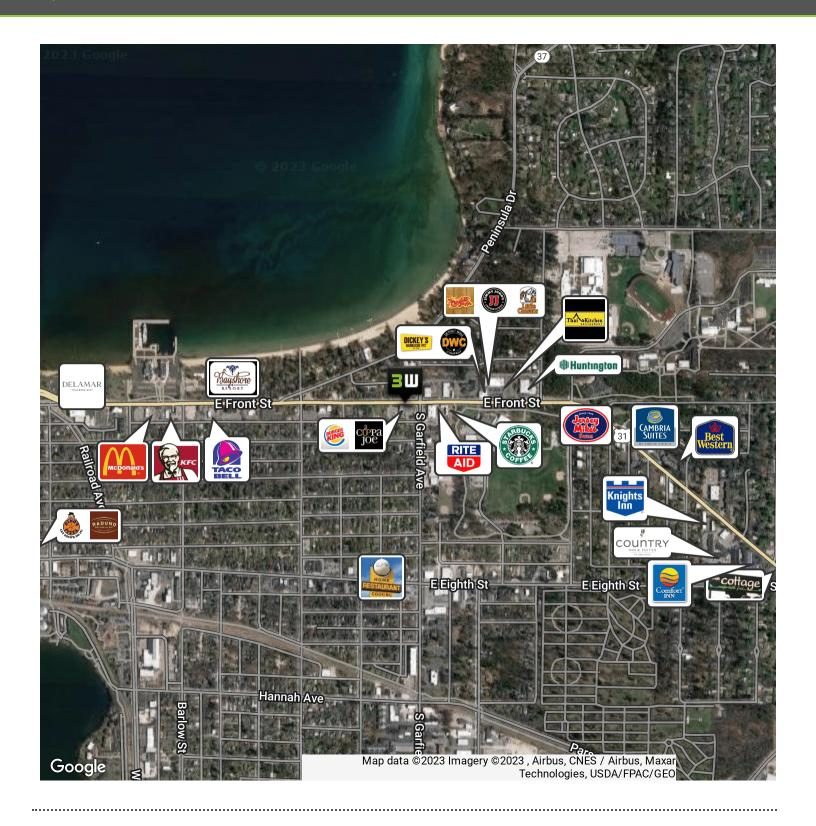








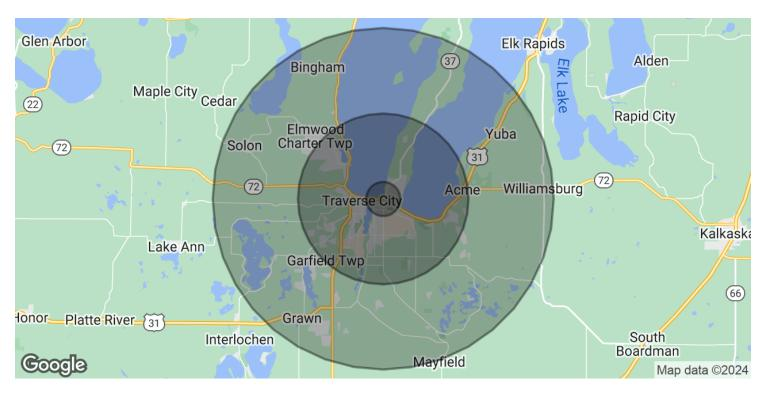








1054 & 1060 East Front St



POPULATION	1 MILE	5 MILES	10 MILES
Total Population	4,784	40,075	77,576
Average Age	43.9	44.3	43.8
Average Age (Male)	38.9	41.9	42.0
Average Age (Female)	48.3	47.0	45.9
HOUSEHOLDS & INCOME	1 MILE	5 MILES	10 MILES
Total Households	2,634	19,873	37,275
# of Persons per HH	1.8	2.0	2.1
Average HH Income	\$63,420	\$73,235	\$74,195
Average House Value	\$399,980	\$293,248	\$262,402

^{*} Demographic data derived from 2020 ACS - US Census





1054 & 1060 East Front St



