

Corner Lot For Sale

EDGEWATER, MD



KW COMMERCIAL 231 Najoles Rd, Suite 100 Millersville, MD 21108

PRESENTED BY:

SAM TANNER Realtor 0: 410.729.7700 C: 443.618.2585 samtannerkw@gmail.com

Confidentiality & Disclaimer

EDGEWATER, MD

All materials and information received or derived from KW Commercial its directors, officers, agents, advisors, affiliates and/or any third party sources are provided without representation or warranty as to completeness, veracity, or accuracy, condition of the property, compliance or lack of compliance with applicable governmental requirements, developability or suitability, financial performance of the property, projected financial performance of the property for any party's intended use or any and all other matters.

Neither KW Commercial its directors, officers, agents, advisors, or affiliates makes any representation or warranty, express or implied, as to accuracy or completeness of the materials or information provided, derived, or received. Materials and information from any source, whether written or verbal, that may be furnished for review are not a substitute for a party's active conduct of its own due diligence to determine these and other matters of significance to such party. KW Commercial will not investigate or verify any such matters or conduct due diligence for a party unless otherwise agreed in writing.

EACH PARTY SHALL CONDUCT ITS OWN INDEPENDENT INVESTIGATION AND DUE DILIGENCE.

Any party contemplating or under contract or in escrow for a transaction is urged to verify all information and to conduct their own inspections and investigations including through appropriate third party independent professionals selected by such party. All financial data should be verified by the party including by obtaining and reading applicable documents and reports and consulting appropriate independent professionals. KW Commercial makes no warranties and/or representations regarding the veracity, completeness, or relevance of any financial data or assumptions. KW Commercial does not serve as a financial advisor to any party regarding any proposed transaction.

All data and assumptions regarding financial performance, including that used for financial modeling purposes, may differ from actual data or performance. Any estimates of market rents and/or projected rents that may be provided to a party do not necessarily mean that rents can be established at or increased to that level. Parties must evaluate any applicable contractual and governmental limitations as well as market conditions, vacancy factors and other issues in order to determine rents from or for the property. Legal questions should be discussed by the party with an attorney. Tax questions should be discussed by the party with a certified public accountant or tax attorney. Title questions should be discussed by the party with a title officer or attorney. Questions regarding the condition of the property and whether the property complies with applicable governmental requirements should be discussed by the party with appropriate engineers, architects, contractors, other consultants and governmental agencies. All properties and services are marketed by Crofton/Ft. Meade in compliance with all applicable fair housing and equal opportunity laws.

PRESENTED BY:

KW COMMERCIAL

231 Najoles Rd, Suite 100 Millersville, MD 21108 **SAM TANNER**

Realtor 0: 410.729.7700 C: 443.618.2585 samtannerkw@gmail.com

We obtained the information above from sources we believe to be reliable. However, we have not verified its accuracy and make no guarantee, warranty or representation about it. It is submitted subject to the possibility of errors, omissions, change of price, rental or other conditions, prior sale, lease or financing, or withdrawal without notice. We include projections, opinions, assumptions or estimates for example only, and they may not represent current or future performance of the property. You and your tax and legal advisors should conduct your own investigation of the property and transaction.



CENTRAL AVE

1

PROPERTY INFORMATION

PROPERTY DESCRIPTION
PROPERTY DETAILS
ADDITIONAL PHOTOS

CENTRAL AVE 1 | PROPERTY INFORMATION

Executive Summary





OFFERING SUMMARY

SALE PRICE:	\$450,000
CAP RATE:	7.7%
LOT SIZE:	43,560 SF
ZONING:	C-1
PRICE / SF:	\$10.33

PROPERTY OVERVIEW

Amazing corner lot, at Central Ave and Loch Haven Rd in Edgewater. Heavily trafficked corner. Seated across from a BP Gas Station. Highly developable!

PROPERTY HIGHLIGHTS

- Heavy Traffic
- Wide range of use
- · No existing utilities
- Otherwise ready to build



CENTRAL AVE 1 | PROPERTY INFORMATION

Property Description



PROPERTY OVERVIEW

Amazing corner lot, at Central Ave and Loch Haven Rd in Edgewater. Heavily trafficked corner. Seated across from a BP Gas Station. Highly developable!

LOCATION OVERVIEW

One acre of C-1 vacant land: level corner lot with 200' frontage on Rt 214 (Central Ave) and Loch Haven Rd. in Edgewater, Maryland; located across from BP Station.



CENTRAL AVE 1 | PROPERTY INFORMATION

Property Details

SALE PRICE \$450,000

LOCATION INFORMATION

Street Address Central Ave
City, State, Zip Edgewater, MD 21037
County/Township Anne Arundel

LAND

Number Of Lots 1
Best Use retial and service

PROPERTY DETAILS

Property Type Land
Property Subtype Retail
Zoning C-1
Lot Size 43,560 SF
Lot Frontage 200
Corner Property Yes



CENTRAL AVE 1 | PROPERTY INFORMATION

Additional Photos





LOCATION INFORMATION 2

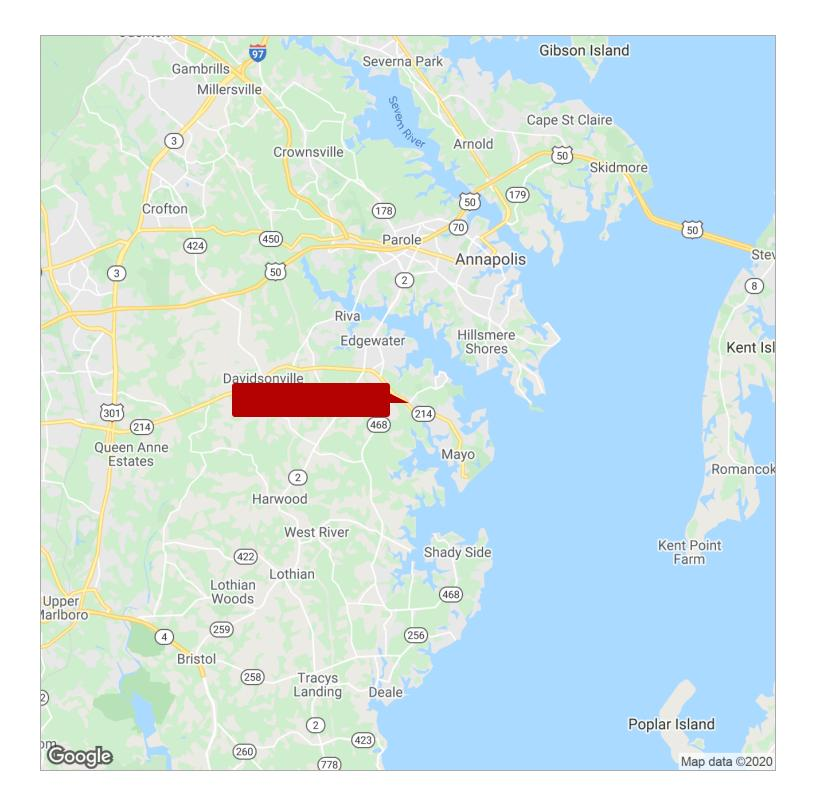
REGIONAL MAP

LOCATION MAPS

AERIAL MAP

CENTRAL AVE 2 | LOCATION INFORMATION

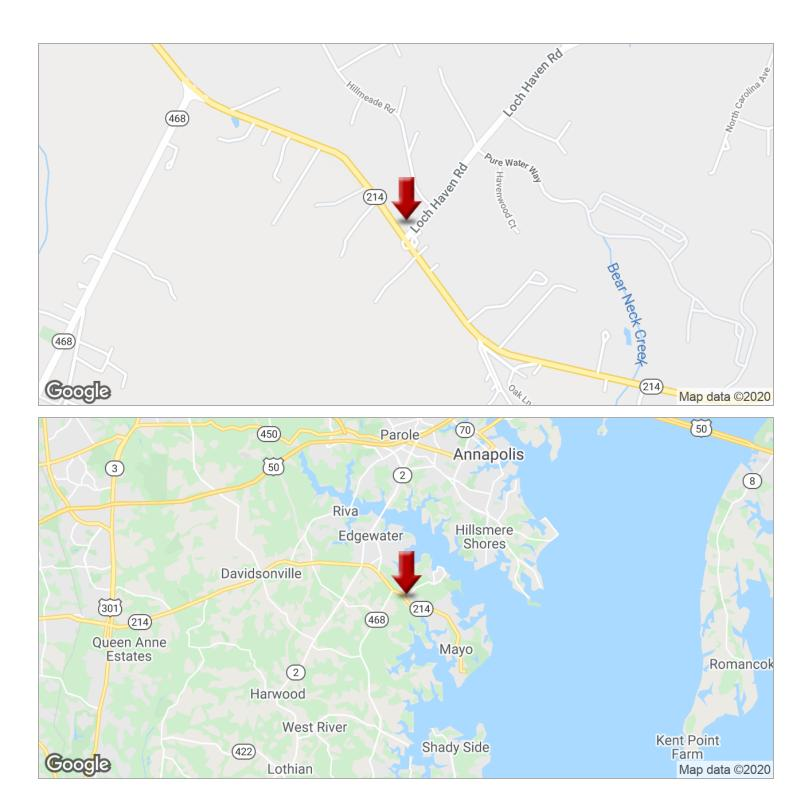
Regional Map





CENTRAL AVE 2 | LOCATION INFORMATION

Location Maps





CENTRAL AVE 2 | LOCATION INFORMATION

Aerial Map





CENTRAL AVE

3

SALE COMPARABLES

SALE COMPS

SALE COMPS SUMMARY

SALE COMPS MAP

CENTRAL AVE 3 | SALE COMPARABLES

Sale Comps



CENTRAL AVE 3 | SALE COMPARABLES

Sale Comps Summary

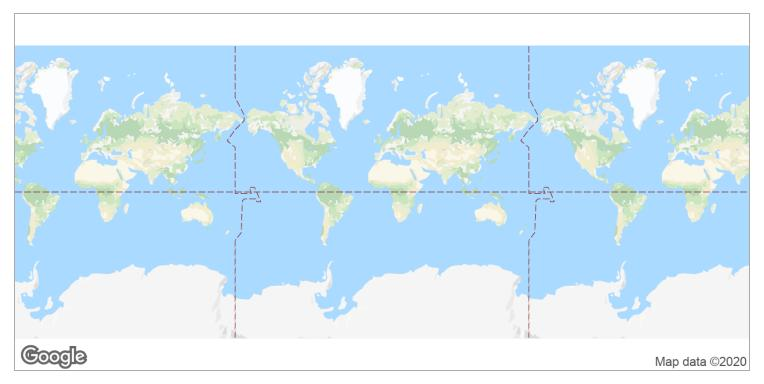


SUBJECT PROPERTY	PRICE	BLDG SF	LOT SIZE	PRICE/SF	PRICE/AC	CAP
Central Ave Edgewater, MD 21037	\$450,000	-	1 AC	\$10.33	\$450,000	7.7%
SALE COMPS	PRICE	BLDG SF	LOT SIZE	PRICE/SF	PRICE/AC	CAP
	PRICE	BLDG SF	LOT SIZE	PRICE/SF	PRICE/AC	CAP
Totals/Averages	\$	SF	AC	\$NaN	Liquid error: divided by 0	0.0%



CENTRAL AVE 3 | SALE COMPARABLES

Sale Comps Map





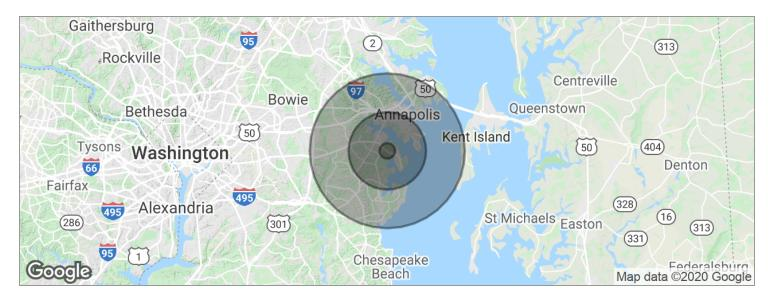


DEMOGRAPHICS 4

DEMOGRAPHICS MAP

CENTRAL AVE 4 | DEMOGRAPHICS

Demographics Map



POPULATION	1 MILE	5 MILES	10 MILES
Total population	1,866	69,323	171,960
Median age	41.7	41.6	42.1
Median age (male)	41.1	39.6	40.4
Median age (Female)	42.4	43.6	44.2
HOUSELIOL DO 9 INCOME	4.000 €	E MILEO	40 8411 50
HOUSEHOLDS & INCOME	1 MILE	5 MILES	10 MILES
HOUSEHOLDS & INCOME Total households	1 MILE 727	5 MILES 27,393	10 MILES 67,235
Total households	727	27,393	67,235

^{*} Demographic data derived from 2010 US Census



ADDITIONAL INFORMATION 5