

BRIGHTON, COLORADO 80603



3,000 - 9,000 SF INDUSTRIAL WAREHOUSE FOR LEASE

Lease Rate: \$15.00/SF NNN | NNN Expenses: \$4.38/SF

PROPERTY FEATURES

Building Size 12,000 SF

YOC 1984

Electrical 200 Amps, 3-phase (per unit)

Loading (4) 12' x 14' Overhead doors

Clear Height 16'

Tenancy Multiple

TRAFFIC COUNTS	Costar, 2024	
Intersection	Vehicles Per Day	
US Highway 85 @ E. 168th Avenue	30,709	
US Highway 85 @ Colorado Road 2 ½	27,768	
East 168th Avenue @ Ida Street	8,655	

PROPERTY HIGHLIGHTS

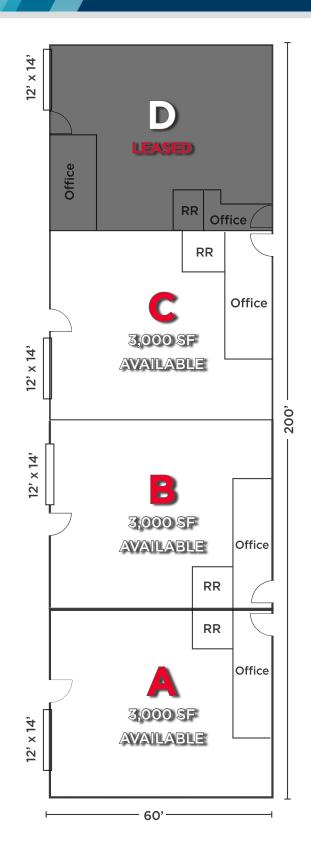
- Units A & B: Available June 1, 2025
- Unit C: Available with 30-day notice
- One 12' x 14' overhead door, office and private restroom in each unit
- · Floor drains
- · Overhead gas heat

DEMOGRAPHICS			Costar, 2024
	1 Mile	3 Miles	5 Miles
2024 Population (Pop.)	3,488	32,836	60,184
2029 Projected Pop.	3,670	34,443	64,536
2024 Households (HH)	1,045	10,954	20,282
Avg. HH Income	\$80,550	\$95,905	\$108,642



BRIGHTON, COLORADO 80603

FLOOR PLAN







BRIGHTON, COLORADO 80603


PROPERTY PHOTOS





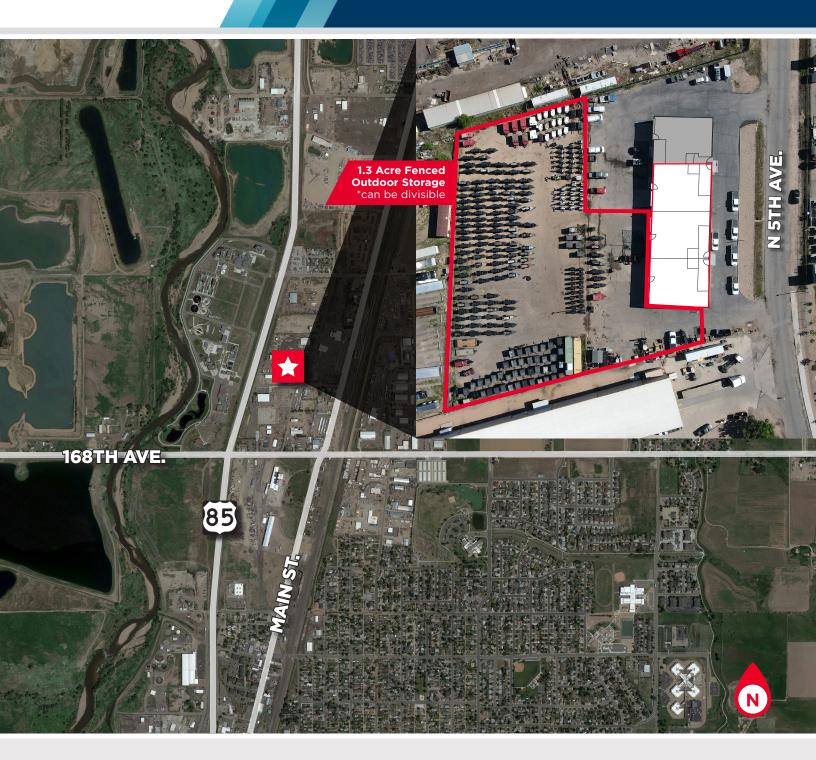








BRIGHTON, COLORADO 80603



For more information, please contact:

TYLER MURRAY Senior Director

+1 970 267 7404 tyler.murray@cushwake.com

TRAVIS ACKERMAN Executive Managing Director

+1 970 267 7720 travis.ackerman@cushwake.com

TY MASHEK Senior Associate

+1 303 525 3125 ty.mashek@cushwake.com 772 Whalers Way, Suite 200 Fort Collins, Colorado 80525

T +1 970 776 3900 F +1 970 267 7419

cushmanwakefield.com

© 2024 Cushman & Wakefield, All rights reserved. The information contained in this communication is strictly confidential. This information has been obtained from sources believed to be reliable but has not been verified. NO WARRANTY OR REPRESENTATION, EXPRESS OR IMPLIED, IS MADE AS TO THE CONDITION OF THE PROPERTY (OR PROPERTIES) REFERENCED HEREIN OR AS TO THE ACCURACY OR COMPLETENESS OF THE INFORMATION CONTAINED HEREIN, AND SAME IS SUBMITTED SUBJECT TO ERRORS, OMISSIONS, CHANGE OF PRICE, RENTAL OR OTHER CONDITIONS, WITHOUT NOTICE, AND TO ANY SPECIAL LISTING CONDITIONS IMPOSED BY THE PROPERTY OWNER(S). ANY PROJECTIONS, OPINIONS OR ESTIMATES ARE SUBJECT TO UNCERTAINTY AND DO NOT SIGNIFY CURRENT OR FUTURE PROPERTY PERFORMANCE.