
Westerville, OH 43081



CHARACTER, CHARM & SO MUCH MORE! This darling brick 1868 built Building with Canopy at the corner of Sunbury & Central College has so much history! Just steps to the main entrance of Hoover Reservoir & located on a heavily travelled & very visible intersection. Zoned Commercial-Retail Store. Formerly a Church, School, and Bait store. Start your own business - Perfect for Pastry/Coffee shop, Ice Cream or Flower shop, small Office or almost anything with imagination & proper zoning approval. Can be purchased with the contiguous income producing parcel at 1230 Central College Rd (with House & Duplex) to get over ½ acre. OR...use the land for redevelopment. Over 1,300 SF. Westerville Schools. Only \$299,900! Call DeLena Today!



PROPERTY OVERVIEW

CURRENT ASKING PRICE \$299,900

PROPERTY FEATURES

- BRICK EXTERIOR & ALUMINUM
 OVERHANG
- EXTERIOR CRAWL SPACE ACCESS
- NEW ROOF ~ 2008
- CISTERN IS FUNCTIONAL
- WESTERVILLE WATER
- •GAS FURNACE



PROPERTY INFORMATION

• YEAR BUILT: 1868

ZONING: COMMERCIAL-RETAIL

PARCEL #: 080-010442-00

BUILDING SQUARE FOOT: 1,344

• MLS #: 223036206

TAX INFORMATION

ANNUAL TAXES: \$1,722.64



TOP 100 REALTORS IN THE WORLD FOR OVER 20 YEARS*

DeLena Ciamacdo^{E/MAX Team Leade} delena.com www.delena.com 614-882-6725 Presented By:

De Lena

Ciamacco



Westerviille, OH 43081

BUILDING INFO

Front Entry

• Overhang on North side of building

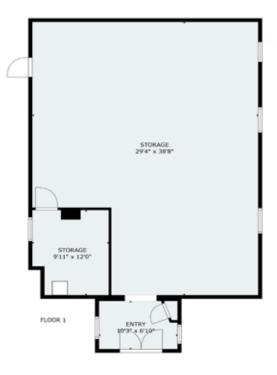
Side Entry

Canopy

Church/School/ Bait Store

- Side entry
- One, large open room
- Ceiling fan
- Gas furnace

Floorplan



Please check the listing detail for the square footage. All measurements were captured via 3D laser scans, but are approximate.

860 S. SUNBURY RD

Westerville, OH 43081

COUNTY AERIAL



PHOTOS

Westerville, OH 43081





























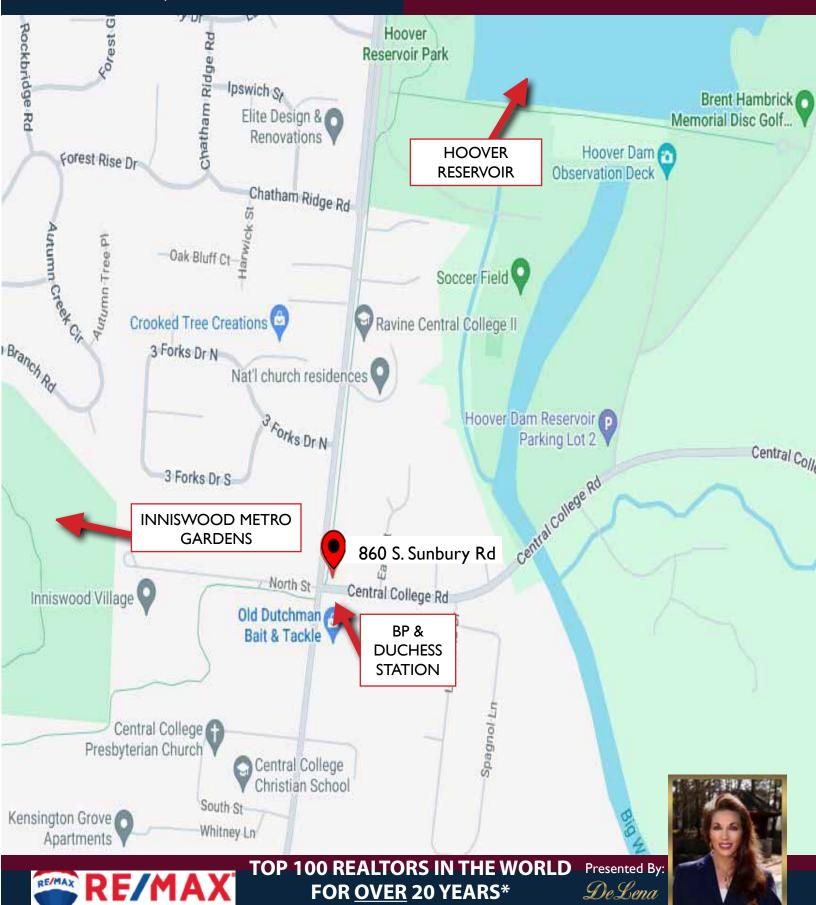
TOP 100 REALTORS IN THE WORLD FOR OVER 20 YEARS*

Presented By: DeLena Ciamacco

Westerville, OH 43081

AERIAL VIEW OF SURROUNDING AREA

Ciamacco



delena@delena.com

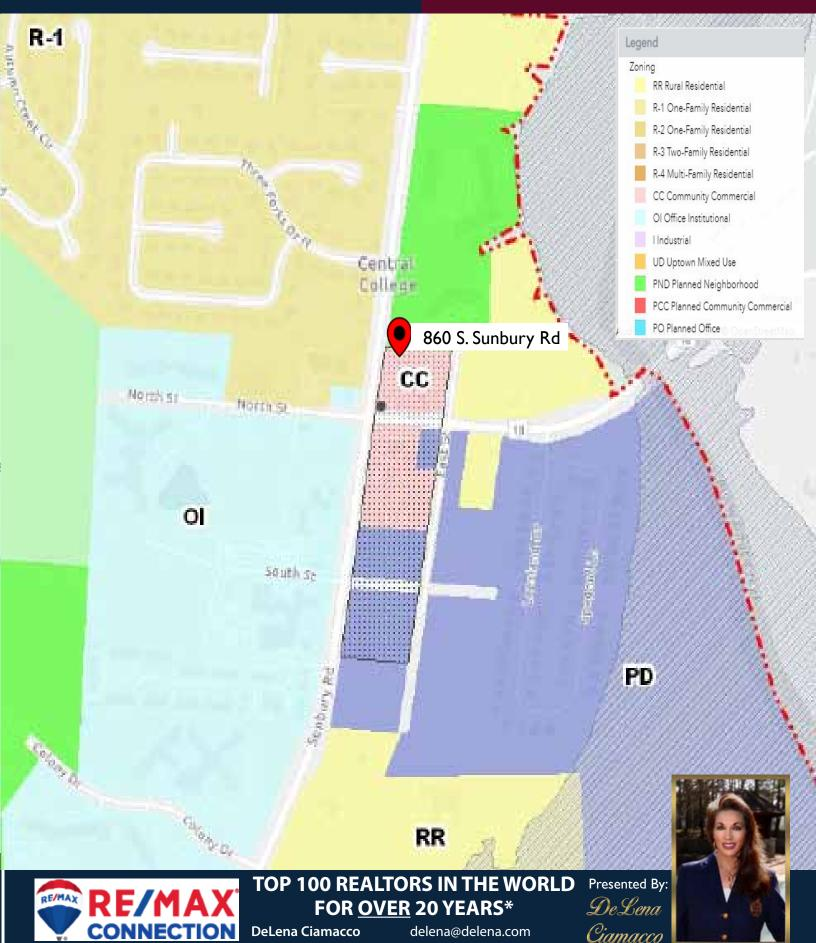
614-882-6725

DeLena Ciamacco

www.delena.com

Westerville, OH 43081

ZONING MAP



614-882-6725

www.delena.com

Westerville, OH 43081

DEMOGRAPHIC INFORMATION

Occupations



Industries



2013 2014 2015 2016 2017 2018 2019 2020 2020

E 0 H = 2 2013 2014 2015 2016 2017 2018 2019 2020 2021

Property Value



Household Income



2013 2014 2015 2016 2017 2018 2019 2020 2021

DATAUSA: Westerville, OH

UTILITIES MAPS

860 S. SUNBURY RD Westerville, OH 43081



