RETAIL FOR LEASE

WHITE BLOSSOM CENTER

7872-7949 S. Mason Montgomery Road, Mason, Oh 45040



Katie Crowl kcrowl@lee-associates.com D 513.588.1138



All information furnished regarding property for sale, rental or financing is from sources deemed reliable, but no warranty or representation is made to the accuracy thereof and same is submitted to errors, omissions, change of price, rental or other conditions prior to sale, lease or financing or withdrawal without notice. No liability of any kind is to be imposed on the broker herein.

RETAIL FOR LEASE


WHITE BLOSSOM CENTER

FOR LEASE: 1,100 SF

LEASE RATE: \$25 PSF NNN + OPEX

- Easy access and parking
- Daytime population 86,782 within 5 miles
- Located at the NEC corner of Socialville Foster Road & South Mason Montgomery Road
- High traffic corridor on Mason
- Montgomery Road north of I-71
- Area retailers include: Michaels, Kroger, Walmart, PetSmart, Lowes, Home Depot, Whole Foods & Dick's Sporting Goods
- Close to the Deerfield Towne Center and the P&G Research Park

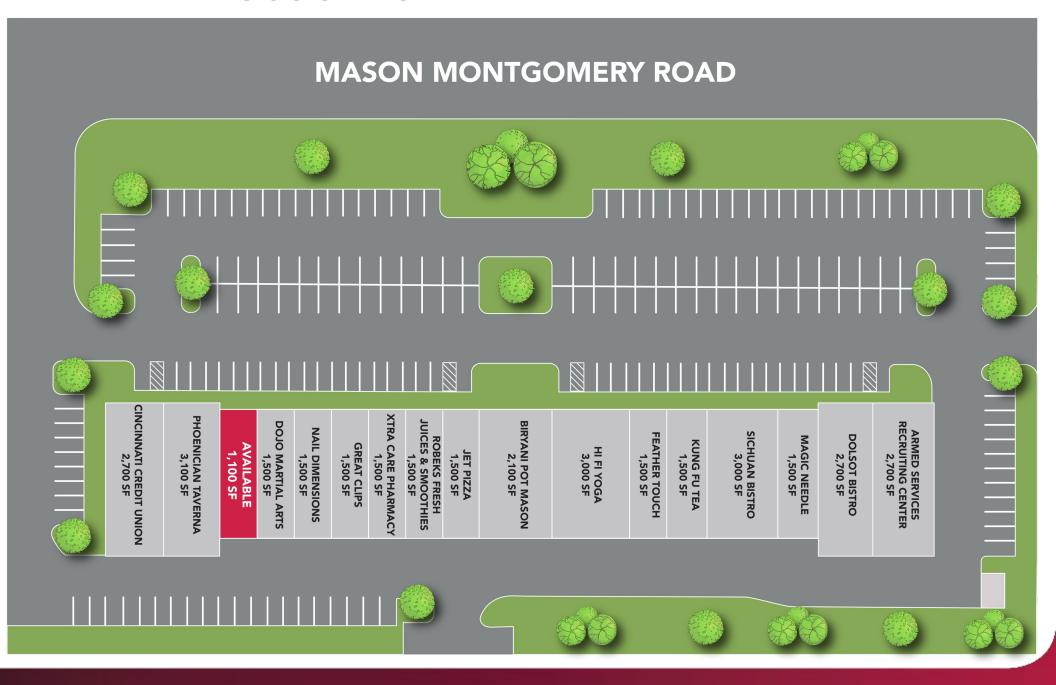


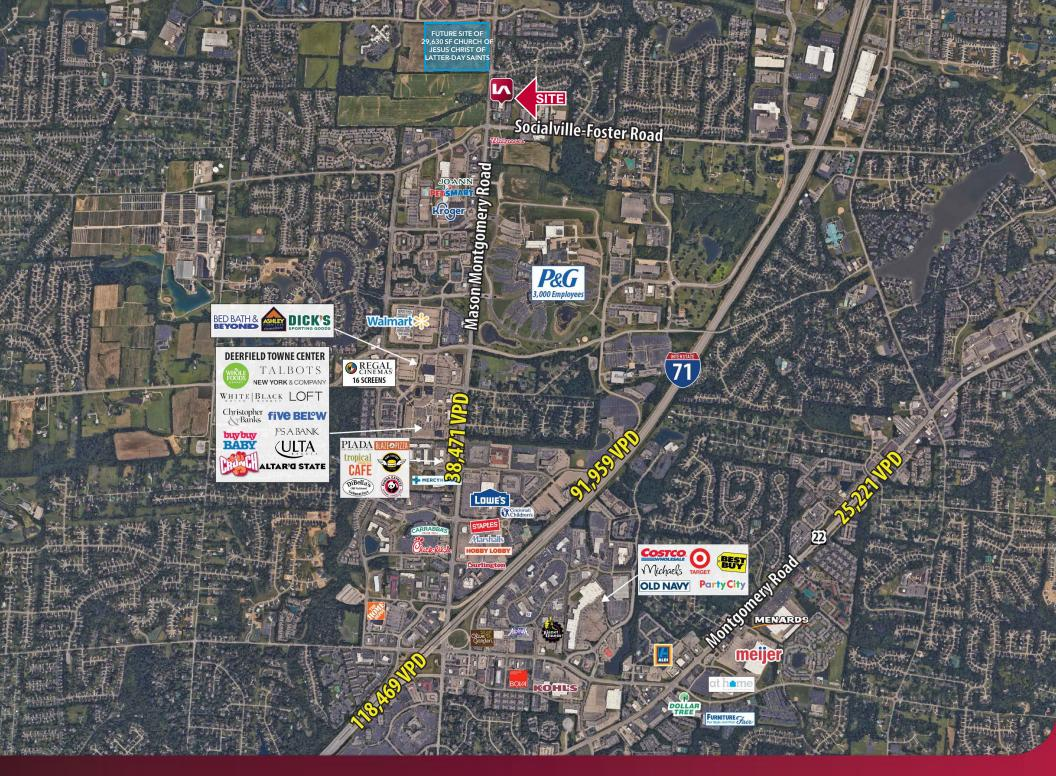




lee-cincinnati.com

WHITE BLOSSOM CENTER





f ◎ % in

(63) Monroe	PILLEC			1 MI RADIUS	3 MI RADIUS	5 MI RADIUS	
DEMOGRA	APHICS 6	L	POPULATION	4/1	Ψ		
			2024 Estimated Population	9,759	69,165	154,771	
	13 71		2029 Projected Population	10,146	71,392	159,880	100
			2020 Census Population	9,620	68,583	152,997	22
	74) 70		2010 Census Population	7,577	63,267	138,930	8
			Projected Annual Growth 2024 to 2029	0.8%	0.6%	0.7%	
	70		Historical Annual Growth 2010 to 2024	2.1%	0.7%	0.8%	100
	5 mi Radius		HOUSEHOLDS	[45]		(350)	C
	69	(48)	2024 Estimated Households	3,837	27,645	60,037	
	5/11	1	2029 Projected Households	4,038	28,871	62,571	132
our Bridges		101	2020 Census Households	3,616	26,495	57,713	
Jon Shages	(741)	1/1/	2010 Census Households	2,829	24,210	52,188	
	2 mi Dodine	South		1.0%	0.9%	0.8%	3)
	3 mi Radius (241) 241	Leban		2.5%	1.0%	1.1%	
Wetherington		1	AGE	A market and the	45	[200]	
ersville	Mason - Kingo Millo		2024 Est. Population Under 10 Years	12.1%	11.7%	12.0%	
	Kings Mills		2024 Est. Population 10 to 19 Years	13.5%	13.4%	14.0%	
ge		40	2024 Est. Population 20 to 29 Years	10.2%	11.2%	10.4%	
	1 mi Radius		2024 Est. Population 30 to 44 Years	25.5%	22.1%	20.5%	
3	Ho	pkinsville	2024 Est. Population 45 to 59 Years	20.0%	19.8%	20.1%	
Olde V est			2024 Est. Population 60 to 74 Years	12.1%	14.9%	16.1%	
Chester	152		2024 Est. Population 75 Years or Over	6.5%	7.0%	6.9%	119
		amii	2024 Est Modian Ago	38.2	39.0	40.0	- 1
Pisgah	FISTER	Towns laineville		[260]	18	193	
	Landen	anievine	2024 Est. Male Population	49.1%	49.3%	49.4%	
The Woods		34	2024 Est. Female Population	50.9%	50.7%	50.6%	
	Loveland Park	1	2024 Est. Never Married	21.5%	25.3%	25.1%	
	Loveland Park	43	2024 Est. Now Married	62.7%	56.6%	58.1%	
		Mu		10.4%	12.6%	11.8%	nc
Highpoly	145		2024 Est. Widowed	5.3%	5.5%	5.0%	
	COMMERCE		INCOME Pleas	t Plain	1.0,0	2.0,0	
	Sixteen	1	11000011	29.3%	18.3%	21.2%)
have will a	Mile Stand Loveland		2024 Est. HH Income \$150,000 to \$199,999	12.7%	13.8%	13.7%	1
haronville	Loveldild		2024 Est. HH Income \$100,000 to \$149,999	19.4%	21.0%	20.0%	
	STONY BROOK		2024 Est. HH Income \$75,000 to \$99,999	21.3%	18.1%	15.0%	~
endale	1 1 1 1 1 1 1 1 1 1 1 1 1 1 1 1 1 1 1 1		2024 Est. HH Income \$50,000 to \$74,999	7.0%	12.6%	13.3%	
	Epworth Heights		2024 Est. HH Income \$35,000 to \$49,999	2.7%	6.5%	7.1%	
	Heights	1.	2024 Est. HH Income \$25,000 to \$34,999	2.0%	3.3%	3.1%	
22		48	2024 Est. HH Income \$15,000 to \$24,999	5.5%	3.6%	3.3%	
			2024 Est. HH Income Under \$15,000	-	2.8%	3.4%	1
Blue Ash Montgomony			2024 Est. Average Household Income	\$218,537	\$154,403	\$157,659	
Montgomery (126)	Remington		2024 Est. Median Household Income	\$129,249	\$113,309	\$118,888	
120			2024 Est. Per Capita Income	\$85,988	\$61,788	\$61,214	
	126		2024 Est. Total Businesses	362	2,729	5,950	
Kenwood	Miamiville						
ey Deer Park			2024 Est. Total Employees	7,990	46,659	85,896	

f ◎ % in