FOR SALE ASKING PRICE \$2,900,000

700 Woodfield Road

West Hempstead, NY 11552 | Long Island



STAND-ALONE 10K SF RETAIL BUILDING PLUS FULL BASEMENT WITH PARKING ON .75 ACRE LOT



INVESTMENT HIGHLIGHTS



Stand-Alone Building With On-Site Parking

Previously operated as a supermarket with 10,000 SF on ground floor and 10,000 SF in the basement with several walk-in refrigerators and freezers.



Flexible Uses

The building dimensions are 100' x 100' with ~13 FT ceilings on a +32,000 SF lot allowing for a variety of uses or subdivision opportunities.



Tremendous Exposure

163 feet of frontage on Woodfield Rd just south of Eagle Ave directly across from the Lakeview Long Island Railroad Station

Easy Accessibility to/from Major Thoroughfares




Situated just off Eagle Ave, 0.4 mi to Hempstead Ave, and 0.2 mi to the Southern State Expressway. Additionally, the Lakeview LIRR station is located directly across from the Property.




Strong Demographics & Population

Dense population surrounding the Property with over 262,439 residents within three miles, and an average income of +\$170,000.





PROPERTY OVERVIEW





PROPERTY SUMMARY

| THE OFFERING | |
|--------------|--|
| Address | 700 Woodfield Road, West Hempstead, NY 11552 |
| Location | West side of Woodfield Road between Eagle Avenue and Donlon Place |
| Section | 35 |
| Block | 436 |
| Lot | 739 |
| Municipality | Town of Hempstead |

PROPERTY INFORMATION

| Gross Lot SF | 32,501 163' x 167' | |
|-------------------------|--------------------------|--|
| Lot Dimensions | | |
| Stories | 1 | |
| Above Grade Building SF | 10,000 | |
| Below Grade Building SF | 10,000 | |
| Building Dimensions | 100' x 100' | |
| Property Type | Retail | |
| Zoning | Light Manufacturing (LM) | |

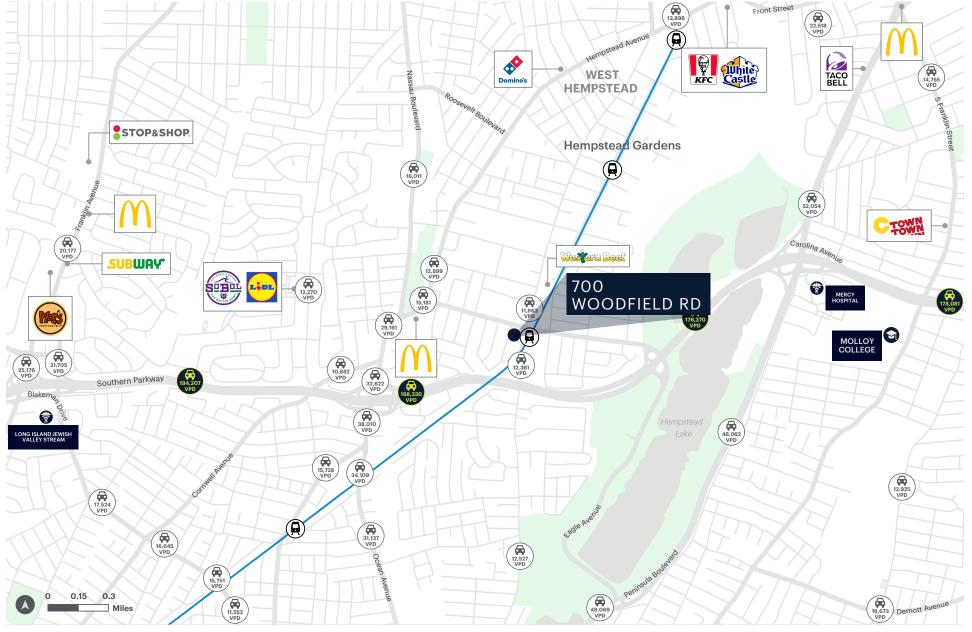
PROPERTY TAX INFORMATION

| School Taxes | \$43,041 |
|-----------------------|----------|
| General Taxes | \$34,145 |
| Annual Property Taxes | \$77,186 |

*The above measurements and data are approximations and should be independently verified.



RETAIL MAP





PROPERTY PHOTOS



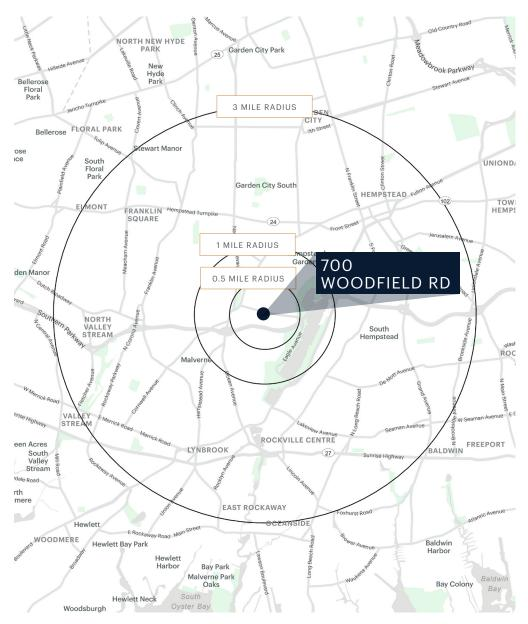








AREA DEMOGRAPHICS



| | 1 MILE | 3 MILES | 5 MILES |
|--------------------------------|-----------|-----------|-----------|
| POPULATION | 18,966 | 262,439 | 693,156 |
| NUMBER OF HOUSEHOLDS | 5,712 | 82,566 | 217,110 |
| AVERAGE HOUSEHOLD INCOME | \$187,962 | \$170,524 | \$168,179 |
| MEDIAN HOUSEHOLD INCOME | \$146,885 | \$126,459 | \$125,424 |
| TOTAL BUSINESSES | 503 | 9,213 | 26,494 |
| DAYTIME POPULATION | 12,836 | 210,472 | 599,469 |

CONTACT EXCLUSIVE AGENTS

FOR SALE INQUIRIES:

FOR FINANCING INQUIRIES:

STEPHEN R. PREUSS SR. srp@ripcony.com

718.663.2639

KEVIN LOUIE klouie@ripcony.com 718.663.2642

ERIC DELAFRAZ edelafraz@ripcony.com 718.663.2653

ADAM HAKIM ahakim@ripcony.com 646.290.2011

JAMES MURAD jmurad@ripcony.com 646.290.2012



80-02 KEW GARDENS ROAD, SUITE 305, QUEENS, NY 11415 | RIPCONY.COM

This information has been secured from sources we believe to be reliable, but we make no representations as to the accuracy of the information. References to square footage are approximate. Buyer must verify the information and bears all risk for any inaccuracies.