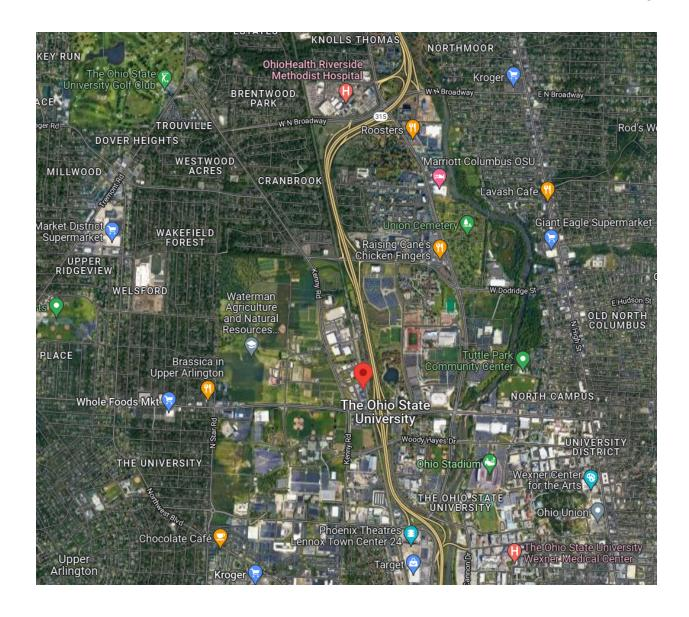
O PRESTON AVE, COLUMBUS, OH 43221

Fenced .20 Land For Lease Near UA & OSU Campus



For More Information:



FOR LEASE | LAND

WWW.ELFORDREALTY.COM





OFFERING SUMMARY

Lease Rate:	\$30,000.00 per year (NNN)	
Yearly Taxes:	\$1,336.38	
Acres:	.2031	
Parcel #:	010-208626	
Zoning:	C-Commercial; 400-Vacant commercial land	

PROPERTY OVERVIEW

Elford Realty, LLC is pleased to present this rare opportunity to lease outdoor storage space on the border of Upper Arlington & The Ohio State University's campus. This property is located just off Lane Ave. & Kenny Road, with easy access to SR-315. Yearly taxes are estimated at \$1,336.38. If additional space is needed, the Seller has a neighboring building that is also available for lease. For additional information, please call the Broker at 614-582-5521.

PROPERTY HIGHLIGHTS

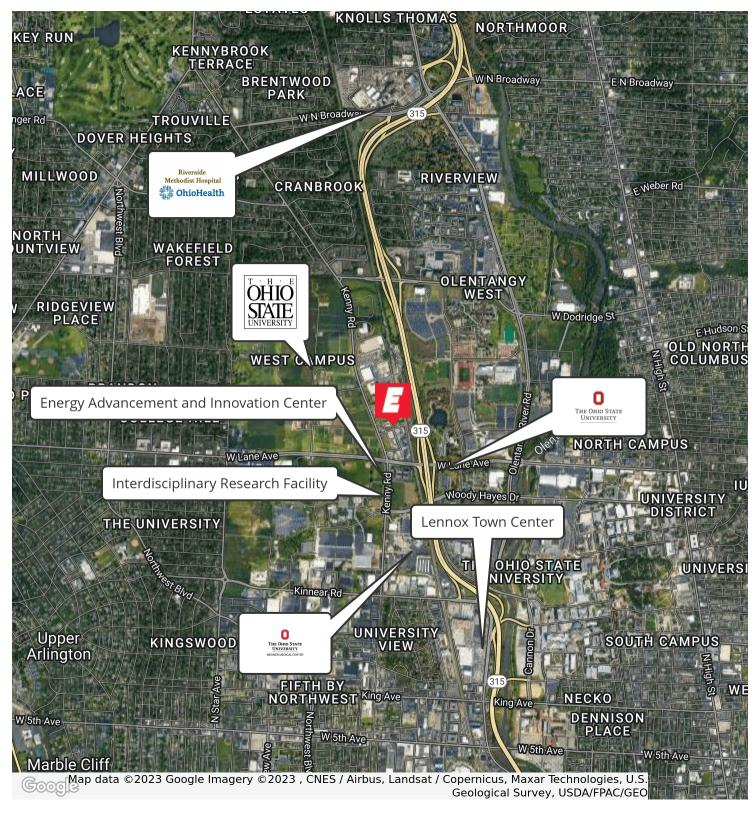
- Rare opportunity for outdoor storage space on the border of Upper Arlington & OSU's campus
- High Visibility from SR-315
- Located just off of Lane Ave & Kenny Rd with easy access to SR-315
- Partially fenced parcel



FOR LEASE | LAND

WWW.ELFORDREALTY.COM



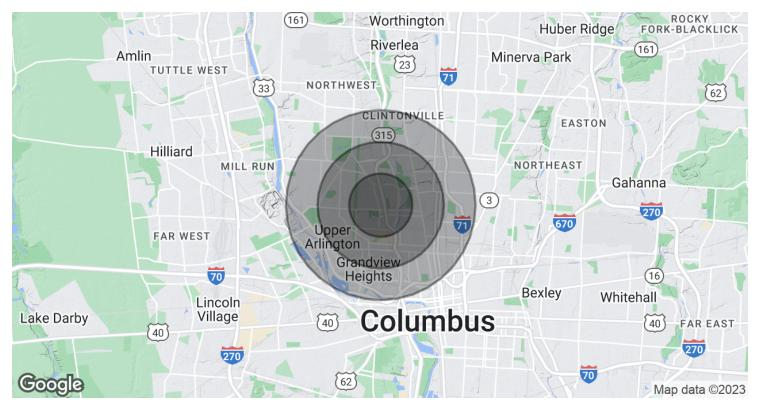




FOR LEASE | LAND

WWW.ELFORDREALTY.COM





POPULATION	1 MILE	2 MILES	3 MILES
Total Population	7,778	85,389	151,063
Average Age	25.9	29.0	32.1
Average Age (Male)	25.6	28.7	31.4
Average Age (Female)	26.3	29.2	32.4
HOUSEHOLDS & INCOME	1 MILE	2 MILES	3 MILES
Total Households	3,235	34,851	66,510
# of Persons per HH	2.4	2.5	2.3
Average HH Income	\$49,430	\$76,097	\$85,475
Average House Value	\$178,540	\$212,749	\$258,282

^{*} Demographic data derived from 2020 ACS - US Census

