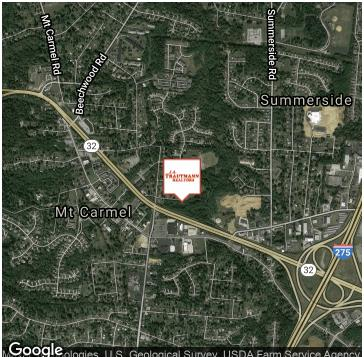


4558 BELLS LANE | 4558 BELLS LANE, CINCINNATI, OH

EXECUTIVE SUMMARY





OFFERING SUMMARY

Sale Price:	\$399,000
Lot Size:	1.1 Acres
Price / Acre:	\$362,727
Market:	West Clermont
Submarket:	Union Township/ Eastgate

PROPERTY OVERVIEW

Commercial corner for sale on State Route 32 and Bells Lane. High visibility with utilities on site. Corner is located across the street from Kroger and has access to a traffic light. Zoned PD

PROPERTY HIGHLIGHTS

- Commercial Corner Lot
- Located at State Route 32 and Bells Lane intersection
- High visibility
- All utilities on site
- Located across the street from Kroger at traffic light

BEN TRAUTMANN 513.752.5000 x10 ben@jatrealtors.com

J.A. TRAUTMANN REALTORS | 513.752.5000 | 901 OHIO PIKE, SUITE 200, CINCINNATI, OH 45245

LAND FOR SALE



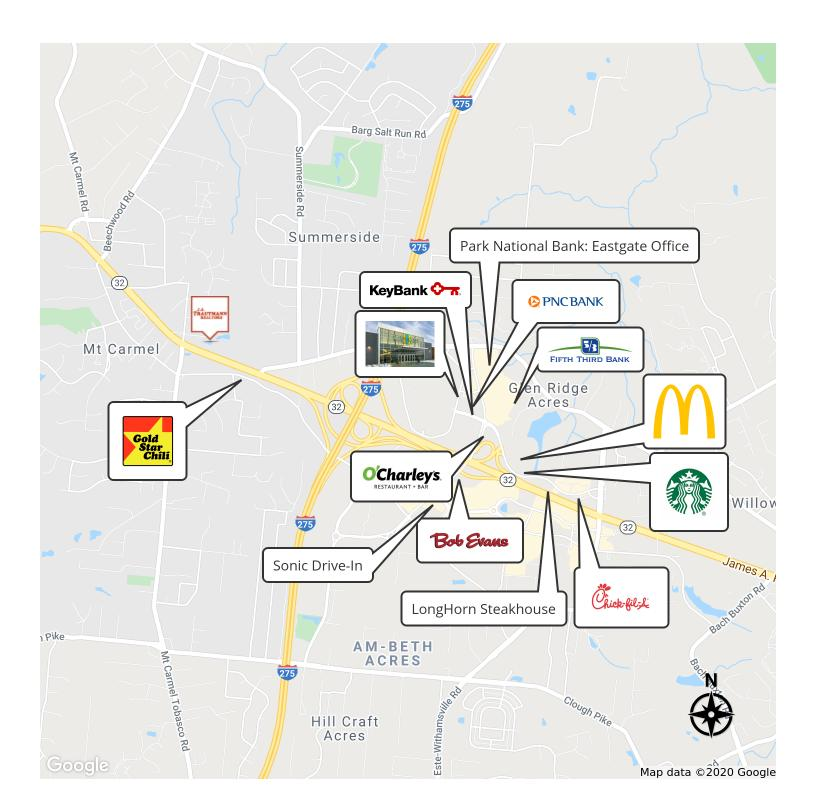
ADDITIONAL PHOTOS





J.A. TRAUTMANN REALTORS 4558 BELLS LANE | 4558 BELLS LANE, CINCINNATI, OH





BEN TRAUTMANN 513.752.5000 x10 ben@jatrealtors.com

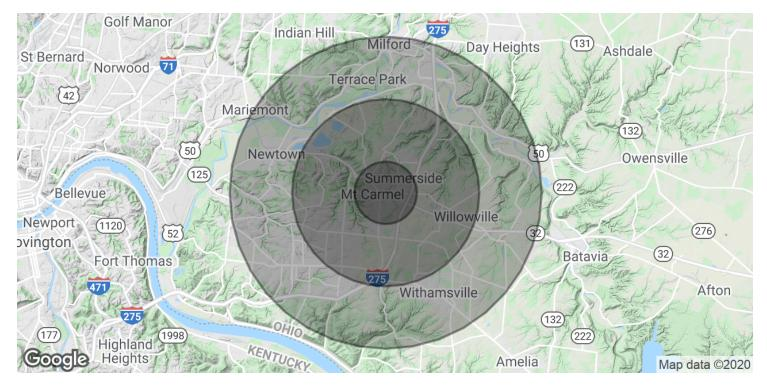
LAND FOR SALE



4558 BELLS LANE | 4558 BELLS LANE, CINCINNATI, OH

DEMOGRAPHICS MAP &

REPORT



POPULATION	1 MILE	3 MILES	5 MILES
Total Population	7,385	46,580	109,516
Average age	36.6	38.1	38.9
Average age (Male)	35.3	37.2	37.7
Average age (Female)	37.7	38.9	40.2

HOUSEHOLDS & INCOME	1 MILE	3 MILES	5 MILES
Total households	2,857	18,239	42,462
# of persons per HH	2.6	2.6	2.6
Average HH income	\$63,774	\$80,071	\$86,623
Average house value	\$150,536	\$183,239	\$225,160

* Demographic data derived from 2010 US Census

