

# 641,313 SF For Lease

#### Rob Stockhausen, CCIM

Managing Director +1 434 284 4004 rob.stockhausen@colliers.com

#### **Grant Bates**

Executive Managing Director +1 434 882 1176 grant.bates@nmrk.com

Colliers

701 E. Water Street, Suite 301 Charlottesville, VA 22902 P: +1 434 974 7377

# 1501 Roanoke Blvd, Salem, VA

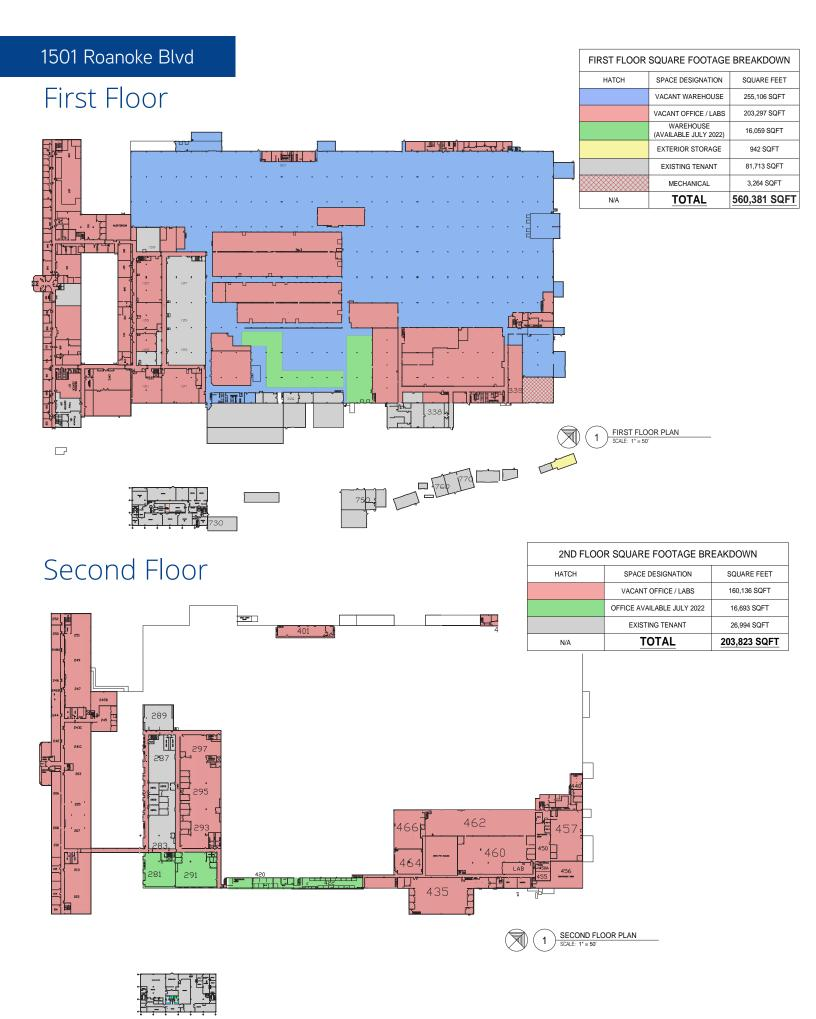
# Large manufacturing building for lease

- 641,313 SF available for lease
  400k SF of manufacturing/warehouse
  240K SF of office
- Minimun ceiling heights to 7' and max up to 50'
- 50' x 30' column spacing
- Loading:
  - West Dock: 3
  - Shipping: 4
  - Receiving: 2
- 22 overhead cranes
- Parking:
  - Rear: 863
  - Front: 402
- 24/7 security
- Built in 1955




#### **Building Services**

INTERACTION INTO A CONTRACT OF			
Power	Supplied by AEP, capacity 2 x 7.5MVA transformers		
Natural Gas	Supplied by Roanoke Gas, 6" line to the building		
Water	Supplied by City of Salem, 10" line to the building		
Sewer	Supplied by City of Salem, 14" line to the building		
Ventilation	Numerous HVAC units offices & clean rooms, factory roof vent fans		
Utilities		Miscellanec	bus
Heat	350HP gas fired steam boiler, hot water recirculating system feeding front offices; 600HP gas fired steam boiler, backup unit	GE gas and renewal energy divisions	
		Rail	N/A
		Location	Salem, VA
Compressed Air	One 200HP Kaeser, one 40HP Ingersoll Rand, parallel	Security	Manned guards 24/7, also security camera system
Sprinkler	Site mostly covered by wet sprinkler system	Misc	Simplex Grinnell fire alarm system
Restroom	26 total- 13 Men and 13 Women		









# The Roanoke Region

Location and logistics are strong advantages of the Roanoke Region. The area is served by a Port of Entry and Foreign Trade Zone to save time and money for companies importing materials. A large UPS hub is located in the area and the region is served by major air freight and package express companies. Evidence of the region's reputation as a logistics hub is the approximately 70 trucking lines serving the area with local, state, and interstate service.

The Roanoke Region is served by Norfolk Southern and CSX for freight. The region is located on the Heartland and Crescent Corridors of Norfolk Southern. The Heartland is a direct, highcapacity route that spans from the Port of Virginia to distribution markets in the Midwest. The Crescent spans 11 states and is one of fastest, most direct routes from the Southeast to the Northeast with convenient connections to Mexico and Los Angeles. An I-81 intermodal facility is planned for the region.



Located along Interstates 81, 77 and 64 and several major four lane highways



Accessible to two-thirds of U.S. population in one day's shipping time



Roanoke-Blacksburg Regional Airport is served by 4 airlines with non-stop service to 8 cities



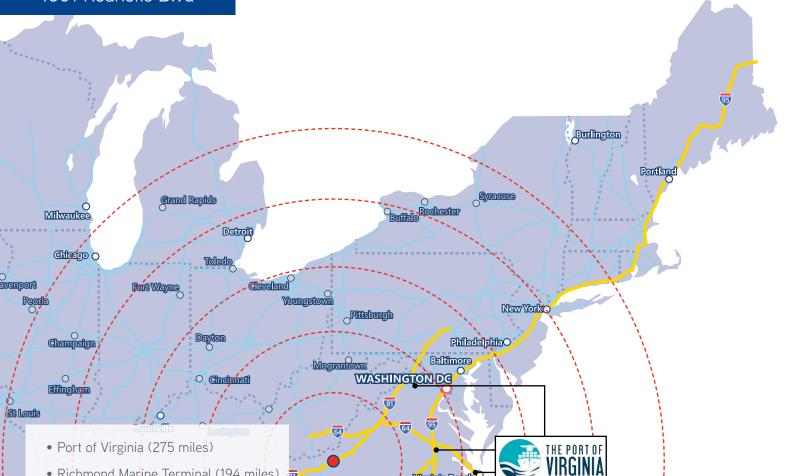
Rail service by Norfolk Southern and CSX and Amtrak passenger service to New York City and Chicago

# Roanoke MSA

Roanoke is the largest municipality in Southwest Virginia and is the principal site of the Roanoke Metropolitan Statistical Area (MSA), which has a population of 312,331.

Nestled between the Blue Ridge and the Virginia Alleghany Highlands midway between New York, NY and Atlanta, GA, approximately 189 miles west of Richmond, 234 miles southwest of Washington, DC, and 240 miles west of Norfolk; Roanoke is the largest city in the Commonwealth of Virginia west of Richmond. This position in the Southwest gives Roanoke ready access to nearly two-thirds of the total population of the United States, all within a 500-mile radius. Known historically as the "Capital of the Blue Ridge," the MSA is the economic hub for Southwest Virginia. The city is the center of a large metropolitan region, functioning as a hub of transportation, finance, health care, retail, and industry for the southwestern part of the state.

The community has flourished as the region's transportation center, which includes Roanoke-Blacksburg Regional Airport, Interstate 81, and Routes 460 & 220, which have attracted numerous interstate motor freight lines to establish terminals. Pending construction of Passenger Rail, conveniently located near the City's downtown area, with planned service to directly connect Roanoke to other areas in Virginia, and to DC, Baltimore, Philadelphia, and Boston.



Virginia Beach

Wilmington

- Port of Virginia (275 miles)
- Richmond Marine Terminal (194 miles)

81,

arlotteo

sta

**nah C** 

95

O

iba

95

Mand 500 miles

Fort Mayers

Miami

Greensbo

95

40

100 miles

200 miles

Charleston

300 mile

400 miles

- Virginia Inland Port (171 miles)
- Greensboro, NC (109 miles)
- Raleigh, NC (159 miles)
- Charlotte, NC (191 miles)
- Washington, DC (252 miles)
- Knoxville, TN (253 miles)
- Baltimore, MD (274 miles)
- Norfolk, VA (279 miles)
- Philadelphia, PA (376 miles)
- Atlanta, GA (465 miles)
- New York, NY (468 miles)
- Indianapolis, IN (483 miles)
- Detroit, MI (537 miles)
- Chicago, IL (663 miles)
- St. Louis, MO (678 miles)

Copyright © 2023 Colliers International. Information herein has been obtained from sources deemed reliable, however its accuracy cannot be guaranteed. The user is required to conduct their own due diligence and verification.

#### Rob Stockhausen, CCIM

**Managing Director** +1 434 284 4004 rob.stockhausen@colliers.com

#### **Grant Bates**

**Executive Managing Director** +1 434 882 1176 grant.bates@nmrk.com

Colliers 701 E. Water Street, Suite 301 Charlottesville, VA 22902 P: +1 434 974 7377