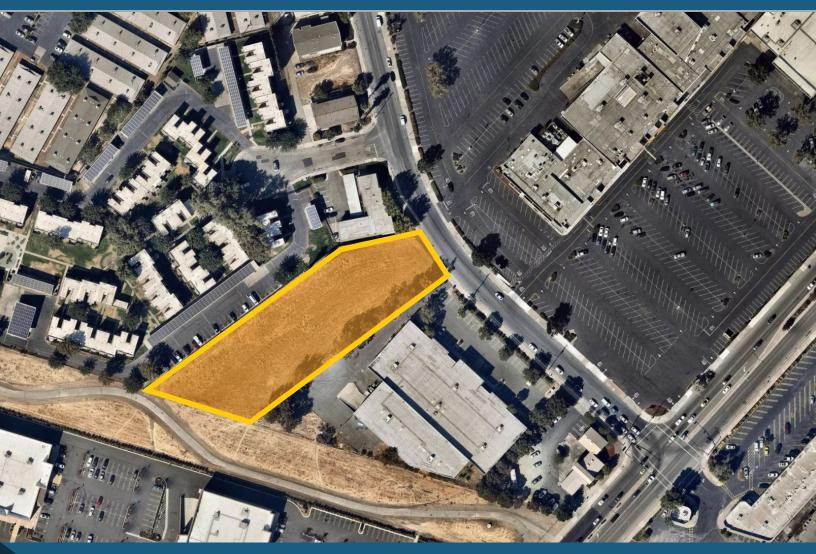
LAND FOR SALE

±1.45 ACRES OF FUTURE HIGH DENSITY RESIDENTIAL (R-35) LAND

ACROSS FROM THE ANTIOCH MALL (SOMERSVILLE TOWNE CENTER) ON FAIRVIEW DRIVE, ANTIOCH, CA 94509




FOR MORE INFORMATION, PLEASE CONTACT:

GREG SMYTH

First Vice President + 1 510 541 1387 (C) + 1 925 296 7717 (O) greg.smyth@cbre.com Lic. 01131484



LAND FOR SALE | FAIRVIEW DRIVE, ANTIOCH, CA ±1.45 ACRES OF FUTURE HIGH DENSITY RESIDENTIAL (R-35) LAND



LAND FEATURES

- ±1.45 Acres Well-Located Next to the Antioch Mall
- Great Access to Highway 4, Near Somersville Road Exit
- Adjacent to Well-Established Residential and Commercial Businesses
- APN: 074-123-005

- Zoning: (R-35) High Density Residential
- Zoning Allows Many Residential, Public and Semi-Public Uses.
- General Plan Overlay Western Antioch Commercial Focus Area Boundary
- Pricing: Call Broker

LAND FOR SALE | FAIRVIEW DRIVE, ANTIOCH, CA ±1.45 ACRES OF FUTURE HIGH DENSITY RESIDENTIAL (R-35) LAND

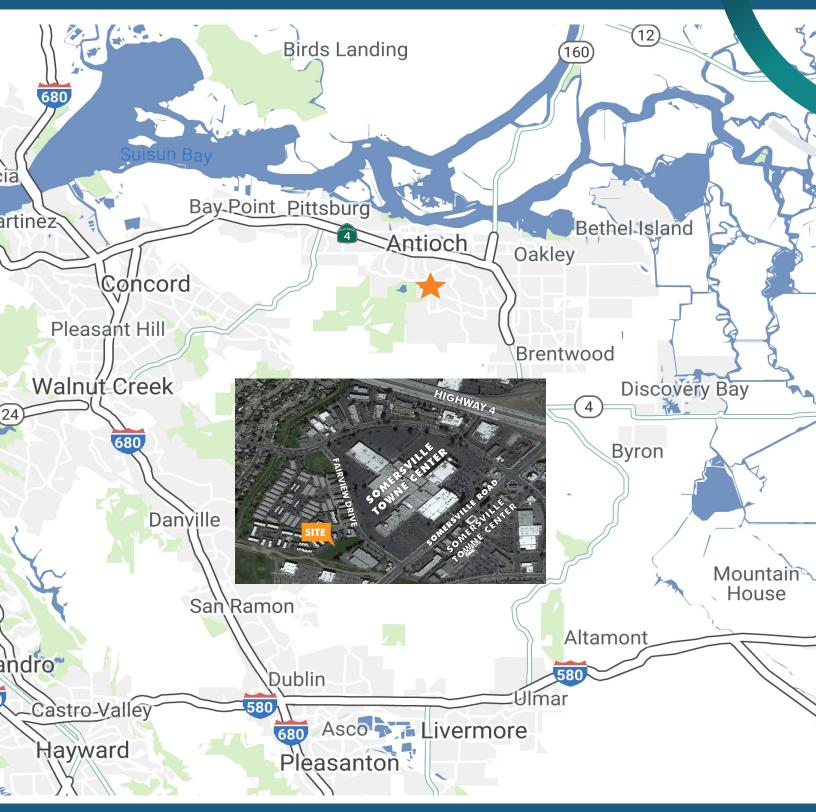
DEMOGRAPHICS

		1-MILE RADIUS	3-MILE RADIUS	5-MILE RADIUS
РОРИГАПОМ	2023 CURRENT POPULATION ESTIMATE	15,264	95,331	167,817
	2028 POPULATION PROJECTION	15,264	95,803	169,079
	2010 POPULATION CENSUS	13,699	83,561	148,323
	PERCENT POP GROWTH: 2010 TO 2020	0.94%	1.27%	1.16%
HOUSEHOLDS	2023 HOUSEHOLDS CURRENT YEAR ESTIMATE	5,019	30,929	52,052
	2010 HOUSEHOLDS - CENSUS	4,654	27,727	46,793
	2028 HOUSEHOLDS - FIVE YEAR PROJECTION	5,060	31,049	52,372
	OWNER OCCUPIED (2023)	1,979	15,332	30,284
	RENTER OCCUPIED (2023)	3,040	15,597	21,768
INCOME	2023 HOUSEHOLDS BY HH INCOME	5,019	30,929	52,052
	INCOME: <\$25,000	992	5,340	7,063
	INCOME: \$25,000 - \$50,000	1,035	5,442	8,041
	INCOME: \$50,000 - \$75,000	975	5,402	8,580
	INCOME: \$75,000 - \$100,000	606	3,618	6,272
	INCOME: \$100,000 - \$150,000	813	5,678	10,307
	INCOME: \$150,000 - \$200,000	337	2,833	5,826
	INCOME: \$200,000+	262	2,616	5,963
	2023 MED HOUSEHOLD INCOME	\$59,923	\$70,499	\$82,822



www.cbre.com/walnutcreek

LAND FOR SALE | FAIRVIEW DRIVE, ANTIOCH, CA ±1.45 ACRES OF FUTURE HIGH DENSITY RESIDENTIAL (R-35) LAND



© 2023 CBRE, Inc. All rights reserved. This information has been obtained from sources believed reliable but has not been verified for accuracy or completeness. CBRE, Inc. makes no guarantee, representation or warranty and accepts no responsibility or liability as to the accuracy, completeness, or reliability of the information contained herein. You should conduct a careful, independent investigation of the property and verify all information. Any reliance on this information is solely at your own risk. CBRE and the CBRE logo are service marks of CBRE, Inc. All other marks displayed on this document are the property of their respective owners, and the use of such marks does not imply any affiliation with or endorsement of CBRE. Photos herein are the property of their respective owners. Use of these images without the express written consent of the owner is prohibited.

