Parcel: 300-07891-000 Previous Parcel: 500521001044 As of: 5/21/2024 12:35:54 AM



Garland County Report

Property Owner

Name: VICENTIC, DRAGANA

Mailing Address: 3621 CENTRAL AVE HOT SPRINGS, AR 71913

Type: (RV) Res. Vacant

Tax District: (061) HOT SPRINGS INSIDE

Millage Rate: 45.20

Property Information

Physical Address: CENTRAL (OFF) AVE

Subdivision: 17-3S-19W UNPLATTED HOT SPRINGS

Block/Lot: N/A / N/A

S-T-R: 17-03S-19W

Size (Acres):

Legal: PT SE SE

Market and Assessed Values

Taxes

	Estimated Market Value	Full Assessed (20% Market Value)	Taxable Value
Land	5,800	1,160	1,160
Building	0	0	0
Totals	5,800	1,160	1,160

Estimated Taxes: Homestead Credit:

Note: Tax amounts are estimates only. Contact the county/parish tax collector for exact amounts.

Land

Land Use	Size	Units
N/A	2.500	Acres
Total	2.50	

Deed Transfers

Deed Date Book Pag	e Deed Type	Stamps	Est. Sale	Grantee	Code	Type
9/2/2004 2450 73	Trust Deed	N/A	N/A	VICENTIC, DRAGANA	N/A	N/A

Reappraisal Value History

Tax Year	Total Value	Total Assessed	
2023	5,800.00	1,160.00	
2022	5,800.00	1,160.00	i !
2021	15,000.00	3,000.00	
2020	15,000.00	3,000.00	
2019	15,000.00	3,000.00	



Property Owner

Name: VICENTIC, DRAGANA

Mailing Address: 3621 CENTRAL AVE HOT SPRINGS, AR 71913

Type: (RV) Res. Vacant

Tax District: (061) HOT SPRINGS INSIDE

Millage Rate: 45.20

Property Information

Physical Address: CENTRAL (OFF) AVE 71913

Subdivision: HOLLEY

Block/Lot: 001 / 001

S-T-R: 17-03S-19W

Size (Acres):

Legal: PT LOT 1

Market and Assessed Values

Estimated Full Assessed Taxable **Market Value** (20% Market Value) Value 3,950 Land 790 790 0 0 0 **Building Totals** 3,950 790 790

Taxes

Estimated Taxes: 36

Homestead Credit: 0

Note: Tax amounts are estimates only. Contact the county/parish tax collector for exact amounts.

Status: (N) - No Adj

Land

Land Use	Size	Units		1
1.33 AC	1.330	Acres	•	•
Total	1.33			

Deed Transfers

Deed Date	Book	Page	Deed Type	Stamps	Est. Sale	Grantee	Code	Туре	
9/2/2004	2450	73	Trust Deed	N/A	N/A	VICENTIC, DRAGANA	N/A	N/A	

Reappraisal Value History

Tax Year	Total Value	Total Assessed
2023	3,950.00	790.00
2022	3,950.00	790.00
2021	8,600.00	1,720.00
2020	8,600.00	1,720.00



Property Owner

Property Information

Name: MEDITERRANEAN TRUST, THE

Mailing Address: 3621 CENTRAL AVE HOT SPRINGS, AR 71913

Type: (CM) Comm. Misc. Impr.

Tax District: (061) HOT SPRINGS INSIDE

Millage Rate: 45.20

Physical Address: CENTRAL AVE

Subdivision: HOLLEY

Block/Lot: 001 / 001

S-T-R: 17-03S-19W

Size (Acres): 1.31

Legal: PT LOT 1

Market and Assessed Values

Taxes

	Estimated Market Value	Full Assessed (20% Market Value)	Taxable Value
Land	261,000	52,200	52,200
Building	56,250	11,250	11,250
Totals	317,250	63,450	63,450

Estimated Taxes: 2,868

Homestead Credit: 0

Note: Tax amounts are estimates only. Contact the county/parish tax collector

for exact amounts.

Status: (N) - No Adj

Land

Land Use	Size	Units
N/A	1.310	Acres
Total	1.31	

Deed Transfers

Deed Date	Book	Page	Deed Type	Stamps	Est. Sale	Grantee	Code	Туре
2/4/1998	1777	780	Quit Claim	N/A	N/A	MEDITERRANEAN TRUST, THE	Unval.	N/A
N/A	0830	0687	N/A	N/A	N/A	VICENTIC, DRAGUTIN & STOJNA	Unval.	Improved

Details for Commercial Card 1

Business Name(s): PERFORMANCE TOYS

Number of Units: N/A Total Floor Area: 4328

Site Work: Prep; Floor Cover: N/A

Foundation: N/A Ceilings: 00

Floor Structure: N/A Interior Finish: N/A

Structure Frame: Steel Insulation: N/A

Exterior Walls: N/A Appliances: 00

Ext. Wall Load: NonLoadB

Roof Structure: N/A

Roof Cover: N/A

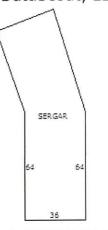
Plumbing: Sink N/A N/A

Electrical: Avg.B Qual.2

Misc: 00 01 02 08



DataScout, LLC



Building: 1

Age/YC	Condition	Effective Age	Stories	Grade
1998	Average	20	1	S4

Avg Floor Area:	4328	Common Wall:	N/A
Avg Perimeter:	315	Total Floor Area:	4328
No. Floors:	1	Total Height:	10
Avg Floor Height:	10	Unit Multiplier:	N/A

	Occupancy	Heating/Cooling	Sprinkler
Primary	Garages - Service (100%)	00 (100%)	N/A
Secondary	N/A	N/A	N/A

Item	Туре	Size / Dim	Unit Multi.	Quality	Aį
Paving	ASPH	10175	N/A	A	N.
Garage OR CP, Mult, D	FUD	x360	N/A	L	N.
Garage OR CP, Mult, D	FUD	x480	N/A	L	N.
Garage OR CP, Mult, D	FUD	x560	N/A	L	N.
					•

Reappraisal Value History

Tax Year	Total Value	Total Assessed	:
2023	317,250.00	62,076.00	
2022	317,250.00	56,903.00	
2021	258,650.00	51,730.00	
2020	258,650.00	51,730.00	
2019	258,650.00	51,730.00	:
2018	258,650.00	51,730.00	
2017	258,650.00	50,089.00	:
2016	181,450.00	36,290.00	
2015	181,450.00	36,290.00	:
	A Committee of the comm		

Not a Legal Document

Subject to terms and conditions www.actDataScout.com



Property Owner

Name: MEDITERRANEAN TRUST, THE

Mailing Address: 3621 CENTRAL AVE HOT SPRINGS, AR 71913

Type: (CI) Comm. Impr.

Tax District: (061) HOT SPRINGS INSIDE

Millage Rate: 45.20

Property Information

Physical Address: 3619 CENTRAL AVE 71913

Subdivision: 17-3S-19W UNPLATTED HOT SPRINGS

Block/Lot: N/A / N/A

S-T-R: 17-03S-19W

Size (Acres): 1.85

Legal: LIST PT SE SE

Market and Assessed Values

	Estimated Market Value	Full Assessed (20% Market Value)	Taxable Value
Land	735,000	147,000	14,028
Building	674,300	134,860	134,860
Totals	1,409,300	281,860	148,888

Taxes

Estimated
Taxes:

Homestead
Credit:

6,305

Note: Tax amounts are estimates only.

425

Contact the county/parish tax collector for exact amounts.

Status: (F) - Fixed

Land

Total 1.85	
168 X 473	Acres
Land Use Size	Units

Deed Transfers

Deed Date	Book	Page	Deed Type	Stamps	Est. Sale	Grantee	Code	Туре
2/4/1998	1777	780	Quit Claim	N/A	N/A	MEDITERRANEAN TRUST, THE	Unval.	Improved
N/A	0790	0141	N/A	N/A	N/A	VICENTIC, DRAGUTIN & STOJNA	Unval.	N/A

Details for Commercial Card 1

Business Name(s): CENTRAL PAWN PERFORMANCE TOYS

Number of Units: 9

Site Work: Prep; Prep; Prep;

Foundation: N/A

Floor Structure: N/A

Structure Frame: Steel

Total Floor Area: 22926

Floor Cover: N/A

Ceilings: 01

Interior Finish: N/A

Insulation: N/A

Exterior Walls: N/A, PreF.Mtl

Ext. Wall Load: NonLoadB

Roof Structure: N/A

Roof Cover: N/A

Appliances: 00

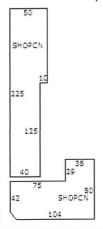
Plumbing: DrinkFEI Water.Cl WaterHtr

Electrical: Avg.B Qual.2

Misc: 02 08 11



DataScout, LLC



Building: 1

Age/YC	Condition	Effective Age	Stories	Grade
1979	Average	27	1	S3

Avg Floor Area:	10000	Common Wall:	N/A
Avg Perimeter:	550	Total Floor Area:	10000
No. Floors:	1	Total Height:	10
Avg Floor Height:	10	Unit Multiplier:	1

	Occupancy	Heating/Cooling	Sprinkler
Primary	Shopping Center - Neighborhood (100%)	WrmCl Air (100%)	N/A
Secondary	N/A	N/A	N/A

Building: 2

Age/YC	Condition	Effective Age	Stories	Grade
1979	Average	34	1	С3
	Avg Floor Area:	6824	Common Wa	II: N/A
	Avg Perimeter:	381	Total Floor Are	a: 9560
	No. Floors:	1	Total Heigh	t: 20
	Avg Floor Height:	10	Unit Multiplie	r: 1
			•	

	Occupancy	Heating/Cooling	Sprinkler
Primary	Shopping Center - Neighborhood (70%)	WrmCl Air (100%)	N/A
Secondary	Apartments - General (30%)	N/A	N/A

Building: 3

Age/YC	Condition	Effective Age	Stories G	rade
1979	Average	27	1	C3
	Avg Floor Area:	3366	Common Wall:	N/A
	Avg Perimeter:	234	Total Floor Area:	3366
	No. Floors:	1	Total Height:	10
	Avg Floor Height:	10	Unit Multiplier:	1

	Occupancy	Heating/Cooling	Sprinkler
-	Basement, finished (100%)	WrmCl Air (100%)	N/A
Secondary	N/A	N/A	N/A

Outbuildings and Yard Improvements

Item	Туре	Size / Dim	Unit Multi.	Quality	,
Canopies	WOOD	4260	N/A	L	1
Fence, Chain Link	#9WIRE	6x313	N/A	Α	ı
Fence, Chain Link	3BARBW	1x313	N/A	A	1
Fence, Chain Link	G10X5	****	2	A	1
Lighting	FLOODS		3	A	ı
Lighting	INCANF		5	A	ı
Lighting	LGTP	25	2	Α	1
Lighting	MVAPFX		4	Α	ı

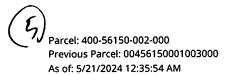
Item	Туре	Size / Dim	Unit Multi.	Quality	
Mailbox	APT>8		20	A	1
Patio Cover	FABRIC	20x4	3	L	1
Paving	AS2ON2	17942	N/A	A	1
Paving	CN4RPD	23750	N/A	A	1
Paving	CONC4R	568	N/A	A	1
Signs, Metal Painted	SFACE	72	N/A	A	1
Signs, Metal Painted	SFACE	60	N/A	Α	1 -
Signs, Metal Painted	SFACE	24	N/A	A	1
Signs, Metal Painted	SNEON	72	N/A	A	1
Signs, Plastic Illum.	DFACEF	48	N/A	A	1
Signs, Plastic Illum.	DFACEF	20	1	A	1
Signs, Plastic Illum.	SFACEF	64	N/A	A	1
SIGNWP	SSIDE	x24	N/A	A	1
Television Security System	ADDCAM		7	A	1
Television Security System	BASE		1	A	t
Lighting	F/QFIX		10	Α	1
PORCH	ОР	x72	N/A	Α	1
Sign Posts or Poles		6x20	N/A	Α	1

Reappraisal Value History

Tax Year	Total Value	Total Assessed
2023	1,409,300.00	265,886.00
2022	1,409,300.00	244,898.00
2021	1,119,550.00	223,910.00
2020	1,119,550.00	223,910.00
2019	1,119,550.00	223,910.00
2018	1,119,550.00	204,117.00
2017	1,119,550.00	191,918.00
2016	1,139,100.00	195,546.00
2015	1,139,100.00	195,546.00

Not a Legal Document

Subject to terms and conditions www.actDataScout.com



Property Owner

Property Information

Name: MEDITERRANEAN TRUST, THE

Mailing Address: 3621 CENTRAL AVE HOT SPRINGS, AR 71913

Type: (RV) Res. Vacant

Tax District: (061) HOT SPRINGS INSIDE

Millage Rate: 45.20

Physical Address: COLUMBIA HILLS ST 71913

Subdivision: ROSELAND

Block/Lot: 001 / 005

S-T-R: 17-03S-19W

Size (Acres):

Legal: BLK 1 LOT 5 - 8 & CLOSED ST

Market and Assessed Values

Full Assessed Estimated Taxable **Market Value** (20% Market Value) Value 49,500 9,900 6,500 Land 0 0 **Building** 0 49,500 9,900 6,500 Totals

Taxes

Estimated Taxes:

294

Homestead Credit: Note: Tax amounts are estimates only. Contact the county/parish tax collector for exact amounts.

Status: (N) - No Adj

Land

Land Use	Size	Units	
200.000X168(.77 AC)	1.000	Site	:
Total	1.00		

Deed Transfers

Deed Date	Book	Page	Deed Type	Stamps	Est. Sale	Grantee	Code	Туре
4/18/2005	2528	962	OR	N/A	N/A	MEDITERRANEAN TRUST, THE	N/A	N/A
9/2/2004	2450	75	Warr. Deed	N/A	N/A	MEDITERRANEAN TRUST, THE	N/A	N/A
5/31/2001	2041	149	Quit Claim	N/A	N/A	VICENTIC, DRAGAN & KRISTA	N/A	N/A
11/15/2000	1994	224	Contract	N/A	N/A	VICENTIC, DRAGAN & KRISTA	N/A	N/A
2/13/1996	1651	630	Warr. Deed	141.90	\$43,000	VICENTIC, DRAGAN & KRISTA	Unval.	N/A
1/1/1901	0992	0821	N/A	N/A	N/A	CHRISTY, GEORGIA	Unval.	N/A

Reappraisal Value History

Tax Year	Total Value	Total Assessed
2023	49,500.00	6,000.00
2022	49,500.00	5,500.00
2021	25,000.00	5,000.00
2020	25,000.00	5,000.00
2019	25,000.00	5,000.00
2018	25,000.00	5,000.00
2017	25,000.00	5,000.00
2016	24,000.00	4,800.00
2015	24,000.00	4,800.00

Not a Legal Document

Subject to terms and conditions www.actDataScout.com