



331,027 Sq. Ft. on 30.00 Acres





Property Information

Building Size	331,027 Sq. Ft.
Site Area	30.00 Ac
Office Area	2% - 4%
Clear Height	24' 6"
Typical Bay Size	40' x 40'
Trailer Parking	280 stalls
Employee Parking	117 Stalls
Occupancy Date	Immediate
Taxes (2024)	\$2.08 PSF*

Lease Options

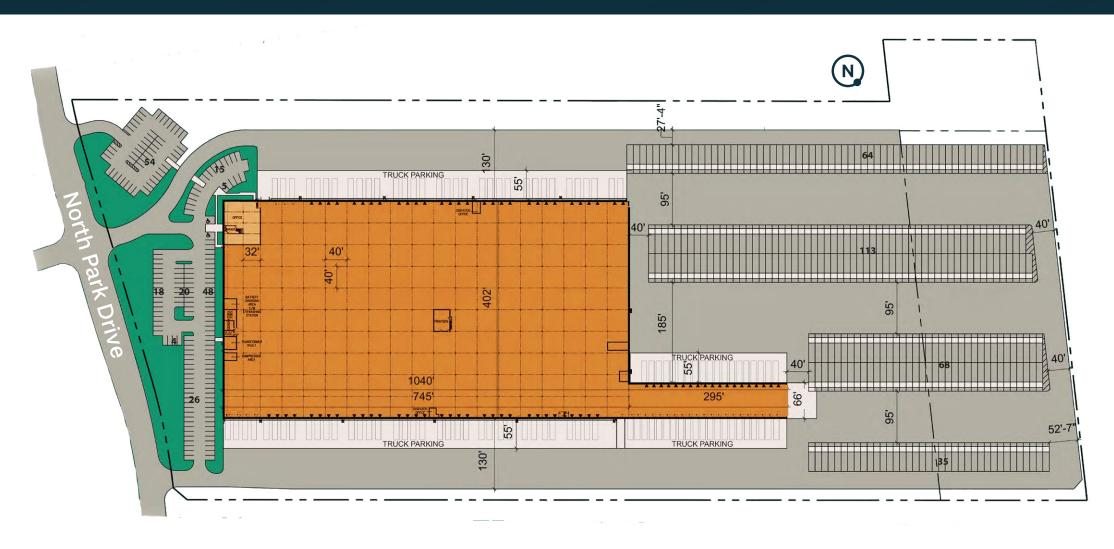
	Available Area	Truck Level	Drive-In	Net Rate (PSF)
Full Building	331,027 Sq. Ft.	149	2	\$17.50
Option #1	128,419 Sq. Ft.	62	1	\$17.95
Option #2	160,579 Sq. Ft.	70	1	\$17.95
Option #3	170,448 Sq. Ft.	37	1	\$17.95
Option #4	202,608 Sq. Ft.	50	1	\$17.95

All Information to be Verified by the Tenant | *Operating Costs and Insurance to be Confirmed

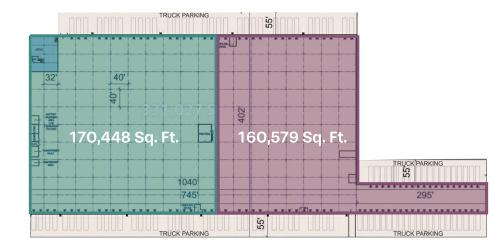


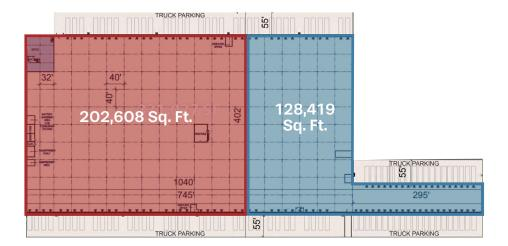


Property Site Plan





Divisble Options
















SOCHORTH PARK DRIVE • BRAMPTON, ON 5

Property Zoning

M2-896 Employment Zone

Permitted Uses*

1. Industrial within an enclosed building:

a. the warehouse and storage of goods and products and materials;

b. the manufacturing and assembly of the following products:

i. clothing and finished textile or fabric products;

ii. printing and bookbinding and lithographing;

iii. die castings involving use of plastics, light metals, aluminum and zinc;

iv. light manufacturing activities including manufacturing of tubing, pipes, tools and instruments, electrical components, hardware, telephone, television, radio & electronic components, hardware, drugs and pharmaceutical products, cosmetics and associated products.

c. shops for the repair or manufacturing of small goods and wares;

d. manufacturing, assembly, storage and distribution of semi-finished and finished products; e. dry cleaning plants, laundry and dyeing establishments, excluding any dangerous use; and, f. dairy products, plants and bakeries.

2. Transport Terminal

3. Builders Supply Yard


4. Non-Industrial

a. exhibition and conference halls; and b. radio, television, broadcasting and transmission facilities.

5. Accessory

a. business, professional and administrative offices connected with another permitted use; and b. purposes accessory to the other permitted purposes.

*Tenant to independently verify zoning is suitable for their use, not all uses permitted by Landlord.







Transit & Amenities







2600 NORTH PARK DRIVE • BRAMPTON, ON

Castlemore Road

Location & Accessibility

Demographics (10KM)

621,452 2024 Estimated Population

30.4%

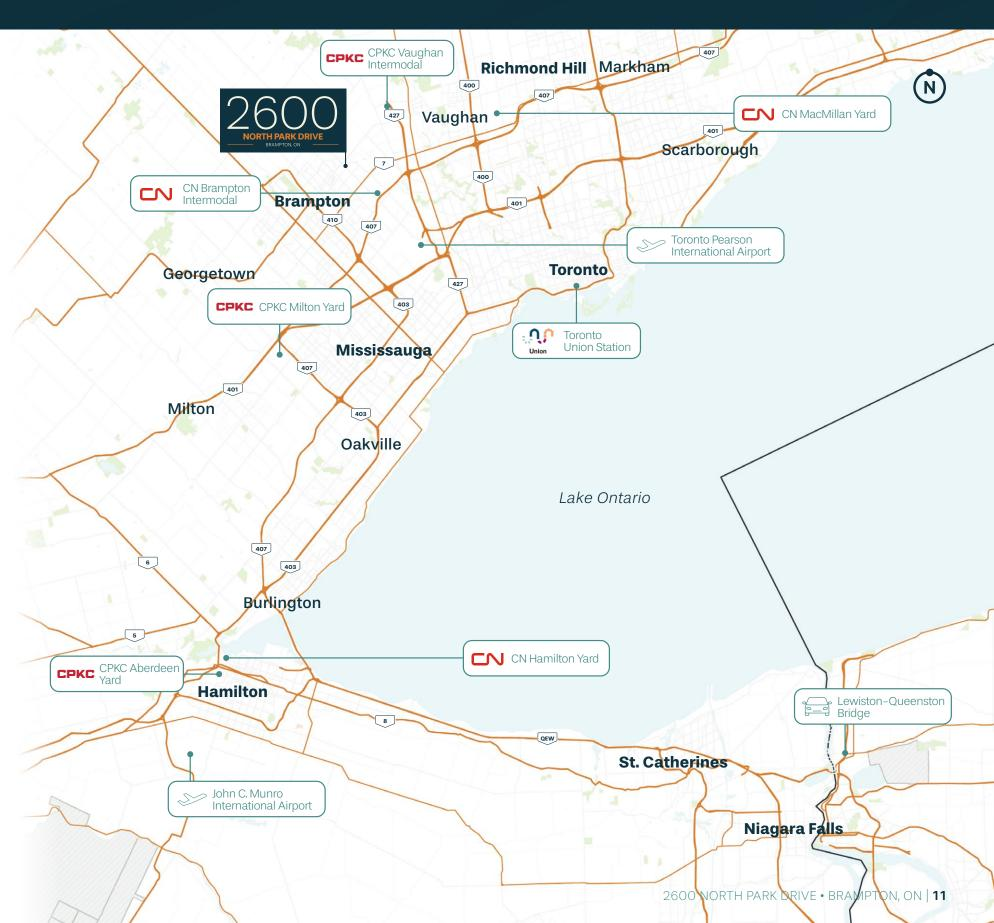
Labour Force by Occupation (Trades, Transport and Equipment Operators and Related, Processing, Manufacturing, and Utilities) 34.9

Median Age

64.7%

Labour Force Participation Rate

	Distance (KM)	Drive Time
CN Brampton Intermodal	5.2 KM	7 Minutes
Highway 410	6.2 KM	8 Minutes
Highway 407	5.8 KM	8 Minutes
Highway 427	12.0 KM	11 Minutes
CPKC Vaughan Intermodal	14.0 KM	15 Minutes
Highway 401	19.8 KM	18 Minutes
Toronto Pearson International Airport	18.3 KM	19 Minutes
CN MacMillan Yard	25.6 KM	34 Minutes
Union Station	43.0 KM	42 Minutes
CPKC Aberdeen Yard	71.7 KM	51 Minutes
CN Hamilton Yard	72.0 KM	53 Minutes
John C. Munro International Airport	86.7 KM	1 Hour
Lewiston-Queenston Bridge	131.0 KM	1 Hour 42 Minutes
Port Huron-Sarna Border Crossing	277.0 KM	2 Hours 40 Minutes
Detroit-Windsor Border Crossing	362.0 KM	3 Hours 30 Minutes
Quebec Border	622.0 KM	4 Hours 30 Minutes



10 | 2600 NORTH PARK DRIVE • BRAMPTON, ON





For more information, please contact us:

Graham Meader*

Vice Chairman +1 416 578 8250 graham.meader@colliers.com

John LaFontaine* Vice Chairman +1 416 798 6229 john.lafontaine@cbre.com Colin Alves*, SIOR Vice Chairman +1 416 564 2500 colin.alves@colliers.com

Jeff Hord*, SIOR Senior Vice President +1 416 798 6258 jeff.hord@cbre.com

*Sales Representative | All outlines are approximate | CBRE Limited | 5935 Airport Road #700, Mississauga ON, L4V 1W5

This disclaimer shall apply to CBRE Limited, Real Estate Brokerage, and to all other divisions of the Corporation; to include all employees and independent contractors ("CBRE"). The information set out herein, including, without limitation, any projections, images, opinions, assumptions and estimates obtained from third parties (the "Information") has not been verified by CBRE, and CBRE does not represent, warrant or guarantee the accuracy, correctness and completeness of the Information. CBRE does not accept or assume any responsibility or liability, direct or consequential, for the Information or the recipient's reliance upon the Information. The recipient of the Information should take such steps as the recipient may deem necessary to verify the Information prior to placing any reliance upon the Information. The Information may change and any property described in the Information may be withdrawn from the market at any time without notice or obligation to the recipient from CBRE. CBRE and the CBRE logo are the service marks of CBRE Limited and/or its affiliated or related companies in other countries. All other marks displayed on this document are the property of their respective owners. All Rights Reserved. Mapping Sources: Canadian Mapping Services canadamapping@cbre.com; MapPoint, DMTI Spatial, Environics Analytics, Microsoft Bing, Google Earth

Colliers | 401 The West Mall Suite 800, Toronto, ON M9C 5J5

This document has been prepared by Colliers for advertising and general information only. Colliers makes no guarantees, representations or warranties of any kind, expressed or implied, regarding the information including, but not limited to, warranties of content, accuracy and reliability. Any interested party should undertake their own inquiries as to the accuracy of the information. Colliers excludes unequivocally all inferred or implied terms, conditions and warranties arising out of this document and excludes all liability for loss and damages arising there from This publication is the copyrighted property of Colliers and/or its licensor(s). Copyright © 2024. All rights reserved. This communication is not intended to cause or induce breach of an existing listing agreement. Colliers Macaulay Nicolls Inc., Brokerage



