

Property Description

\$1.10/SF/MO + NNN: \$0.48/SF/MO

Property Highlights

- *NNN's INCLUDES: JANITORIAL & UTILITIES!
- Charter Cable High-Speed Internet Available Here
- Year Built: 1993
- 46 Shared Parking Spaces
- Shared Multi-Stall Restrooms
- Easy Access to North Carson Street
- Zoning: RC
- APN: 001-103-25

SUITE 3	950 SF
RECEPTION AREA	

STORAGE AREA

OFFICES

COMMON AREA RESTROOMS

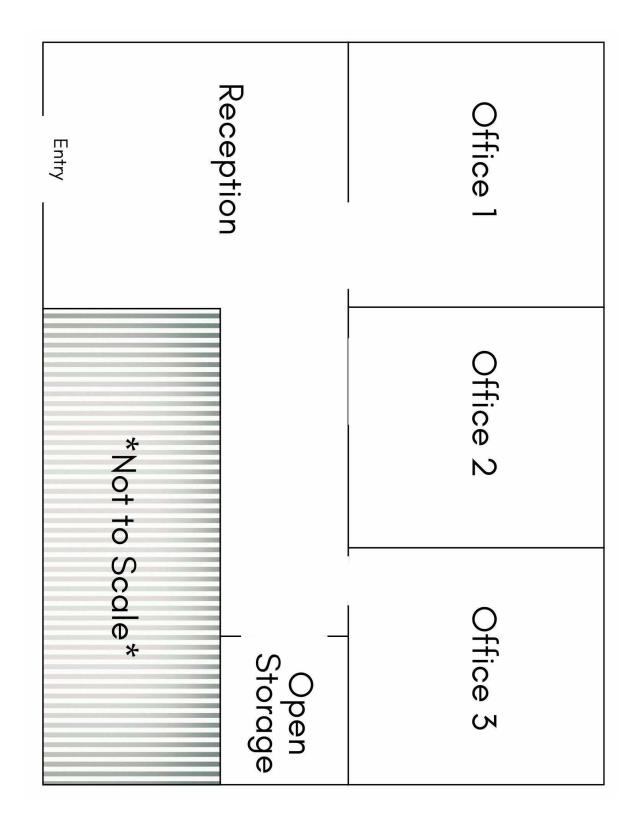
Offering Summary

3,150 SF	\$1.10 SF/MO
NNN:	\$0.48 SF/MO
Number of Units:	2
Available SF:	950 - 3,150 SF

SUITE 4	3,150 SF	
RECEPTION AREA		
KITCHENETTE		
IT ROOM		
PRIVATE RESTROOM	1	
OFFICES	6	
COPY ROOM		
STORAGE CLOSET		




3





Suite 4

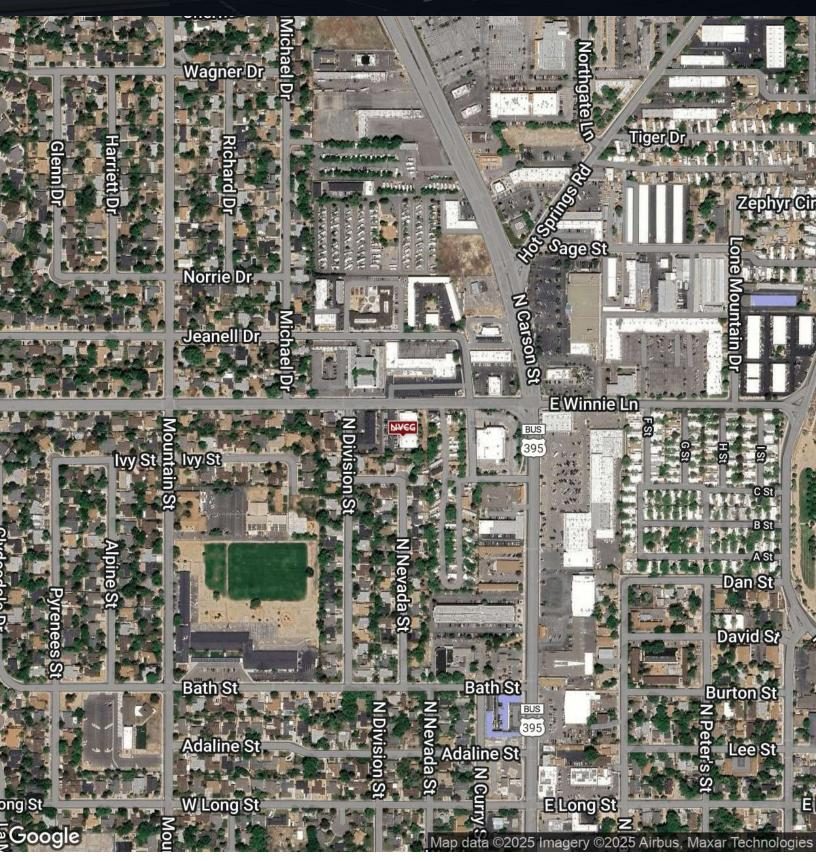








Location Map





307 (W). Winnie Lane | Carson City, NV 89703

Demographics Map & Report



Population	0.25 Miles	0.5 Miles	1 Mile
Total Population	974	3,848	12,214
Average Age	44.1	42.9	43.7
Average Age (Male)	43.2	42.8	42.9
Average Age (Female)	45.1	42.9	44.3
Households & Income	0.25 Miles	0.5 Miles	1 Mile
Total Households	465	1,817	<i>5,</i> 719
# of Persons per HH	2.1	2.1	2.1
Average HH Income	\$62,969	\$61,131	\$67,065
Average House Value	\$227,568	\$207,084	\$240,909

2020 American Community Survey (ACS)

