

Regional Industrial Distribution/Manufacturing Facility

111 MOSHER STREET Holyoke, MA 01040

Presented By:Kevin JenningsJonathan Little413.731.7770413.731.7770 x102kevin@jennings-re.comjonathan@jennings-re.com



73 Chestnut Street Springfield, MA 01103 JENNINGS-RE.COM

111 Mosher Street Holyoke, MA 01040

Executive Summary



OFFERING SUMMARY

Sale Price:	Upon Request
Building Size:	113,700 SF Main Building 1,600 SF Outbuilding
Lot Size:	9.77 Acres
Year Built:	1987
2025 Real Estate Taxes:	\$98,608
Roof:	New 2023
Zoning:	IG- General Industry

PROPERTY OVERVIEW

111 Mosher Street consists of an approximate 113,700 square foot industrial facility with 1,600 sf outbuilding located on 9.77 acres in Holyoke, MA. The building features 22' ceiling height, 12 loading docks, and a 10'x14' grade level drive-in door. The facility benefits from heavy utility infrastructure with a large natural gas service entering the building and a 4,000 amp 208/480V & 120/208V, 3 Phase electrical service which is well distributed throughout. Holyoke's close proximity to the interstate highway system creates a unique opportunity for regional distribution and manufacturing firms servicing the New England and New York regions. An adjacent rail line provides opportunity for rail service through Pioneer Valley Railroad directly onto the property.

Presented By:

Kevin Jennings 413.731.7770 kevin@jennings-re.com


Jonathan Little 413.731.7770 x102 jonathan@jennings-re.com



73 Chestnut Street Springfield, MA 01103 jennings-re.com

111 Mosher Street Holyoke, MA 01040

Office Photos ·



Presented By:

Kevin Jennings 413.731.7770 kevin@jennings-re.com


Jonathan Little 413.731.7770 x102 jonathan@jennings-re.com



73 Chestnut Street Springfield, MA 01103 jennings-re.com

111 Mosher Street Holyoke, MA 01040

Warehouse Photos



Presented By:

Kevin Jennings 413.731.7770 kevin@jennings-re.com

Jonathan Little 413.731.7770 x102 jonathan@jennings-re.com



73 Chestnut Street Springfield, MA 01103 jennings-re.com

111 Mosher Street Holyoke, MA 01040

Site Map



Presented By:

Kevin Jennings 413.731.7770 kevin@jennings-re.com

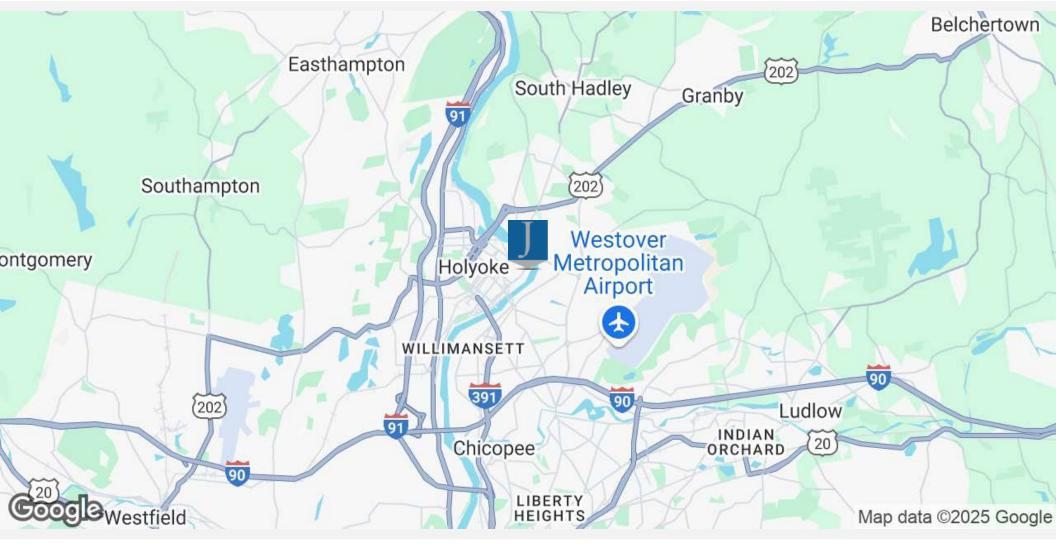
Jonathan Little 413.731.7770 x102 jonathan@jennings-re.com



73 Chestnut Street Springfield, MA 01103 jennings-re.com

111 Mosher Street Holyoke, MA 01040

Location Map





Kevin Jennings 413.731.7770 kevin@jennings-re.com

Jonathan Little 413.731.7770 x102 jonathan@jennings-re.com



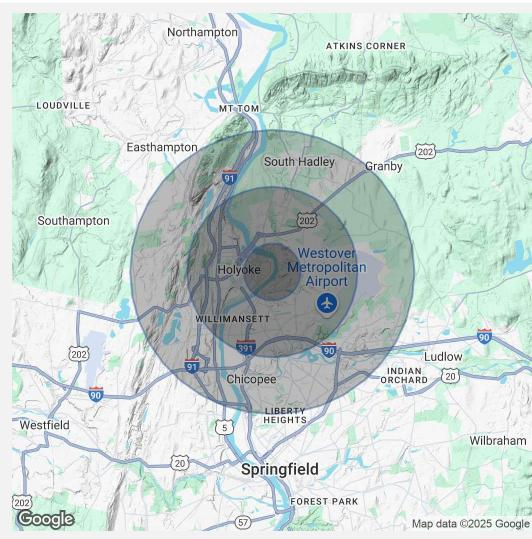
73 Chestnut Street Springfield, MA 01103 jennings-re.com

111 Mosher Street Holyoke, MA 01040

Demographics Map & Report

POPULATION	1 MILE	3 MILES	5 MILES
Total Population	11,797	77,454	153,720
Average Age	36.1	37.7	38.2
Average Age (Male)	36.1	35.0	37.1
Average Age (Female)	36.4	39.9	40.0
HOUSEHOLDS & INCOME	1 MILE	3 MILES	5 MILES
		JIVITLLJ	J WILES
Total Households	4,933	32,524	62,900
Total Households	4,933	32,524	62,900

* Demographic data derived from 2020 ACS - US Census



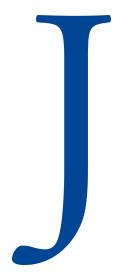


73 Chestnut Street Springfield, MA 01103 jennings-re.com

Presented By:

Kevin Jennings 413.731.7770 kevin@jennings-re.com

Jonathan Little 413.731.7770 x102 jonathan@jennings-re.com





73 Chestnut Street Springfield, MA 01103 jennings-re.com