

# For Sale 0.5 Acres | \$499,900

Zoned P-1



### **Development Lot**

3326 Clays Mill Road & 641 Delzan Place Lexington, Kentucky 40503

### **Property Highlights**

- +/-0.5 acre lot with direct frontage on Clays Mill Road
- · Situated at the corner of Delzan Place and Clays Mill Road
- Easy access to Man O' War Boulevard, Nicholasville Road, Harrodsburg Road, Blue Grass Airport and downtown Lexington
- The site is well-positioned to take advantage of established traffic patterns to the major arteries serving the Lexington region offering quick and convenient access from Nicholasville Road and Reynolds Road/Wellington Way
- Traffic Count: +/-12,953 ('20) ADT on Clays Mill Road near the site
- · Zoned P-1, Professional Office
- · Sale Price: \$499,900 REDUCED!

### Offering Summary

Sale Price:	\$499,900
Lot Size:	0.5 Acres

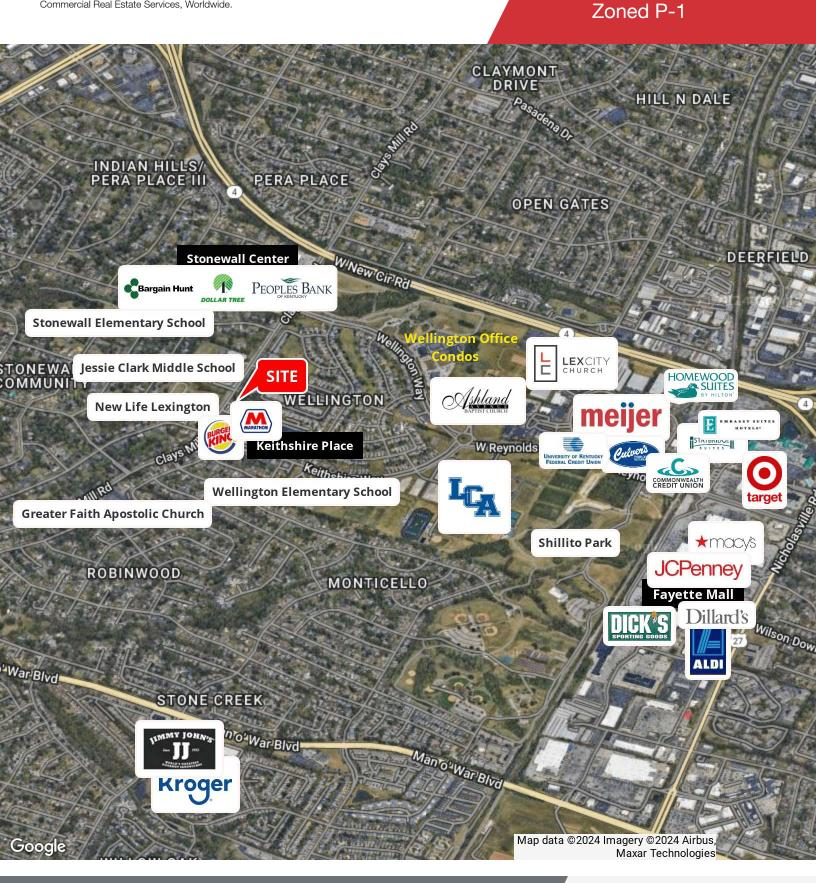
#### For More Information

#### Al Isaac

President
O: 859 422 4400
alisaac@naiisaac.com | KY #223721



# For Sale 0.5 Acres | \$499,900

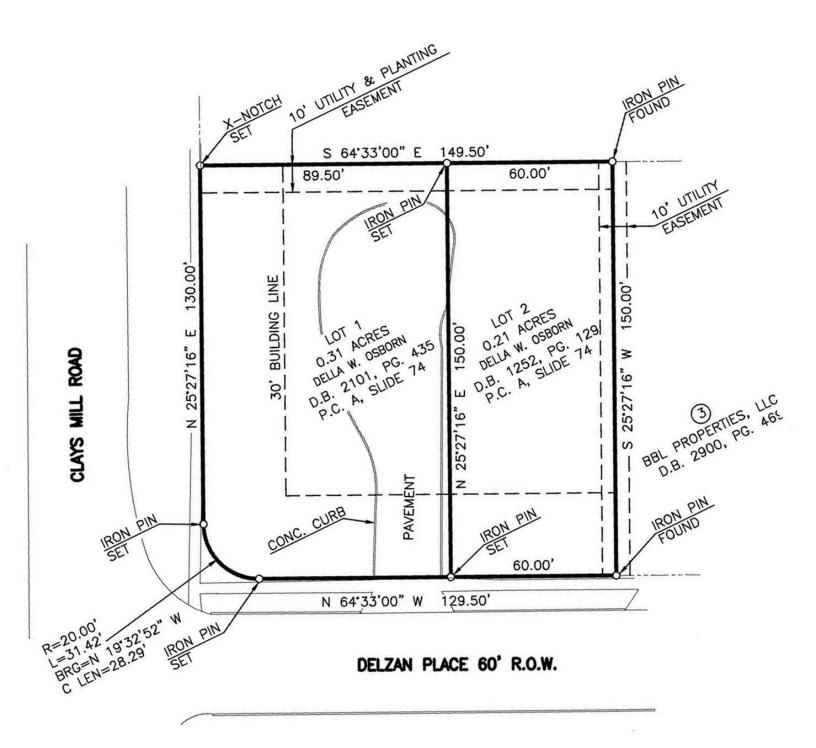




# For Sale 0.5 Acres | \$499,900 Zoned P-1

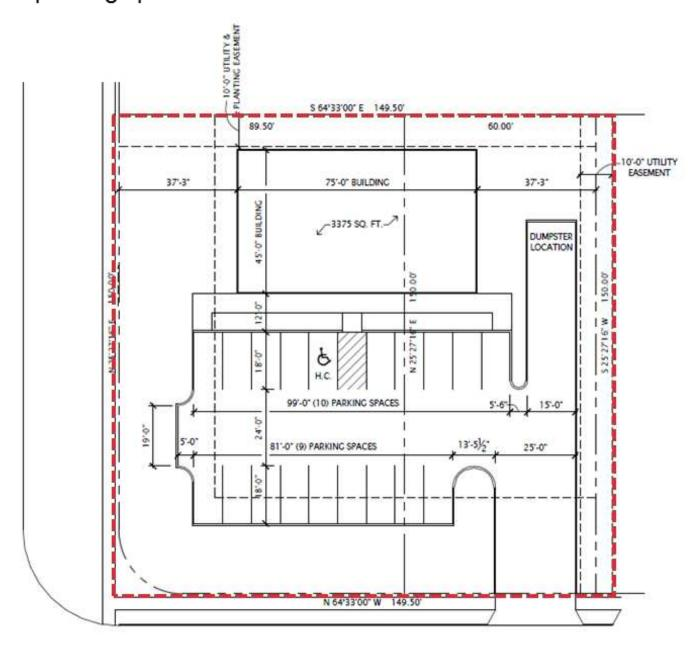






## Option 1 – Proposed Site Plan

- +3,375 SF building
- 19 parking spaces

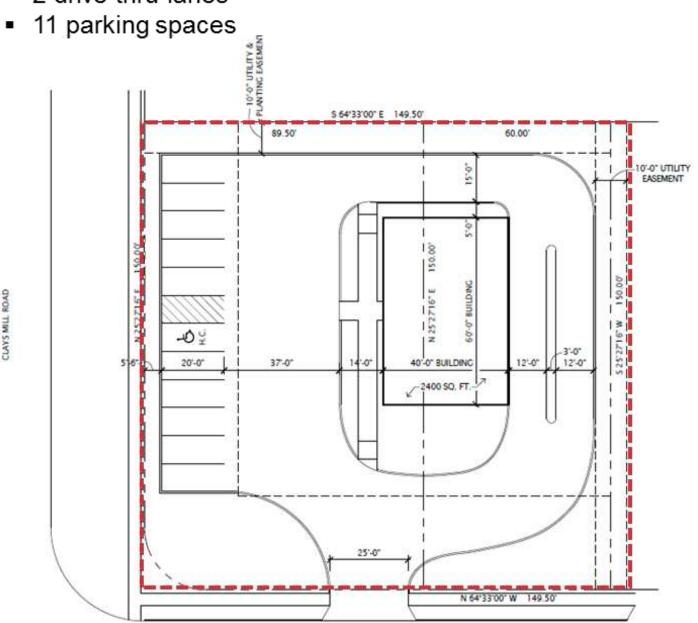


DELZAN PLACE 60' RICHT-OF-WAY



# Option 2- Proposed Site Plan

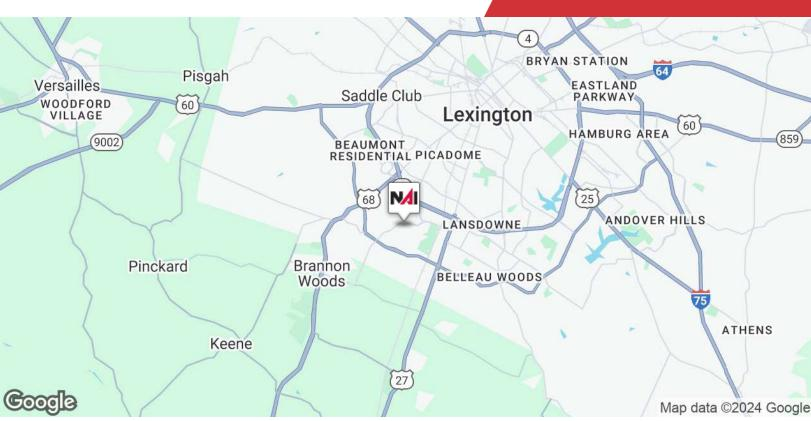
- ±2,400 SF building
- 2 drive-thru lanes



DELZAN PLACE 60' RICHT-OF-WAY



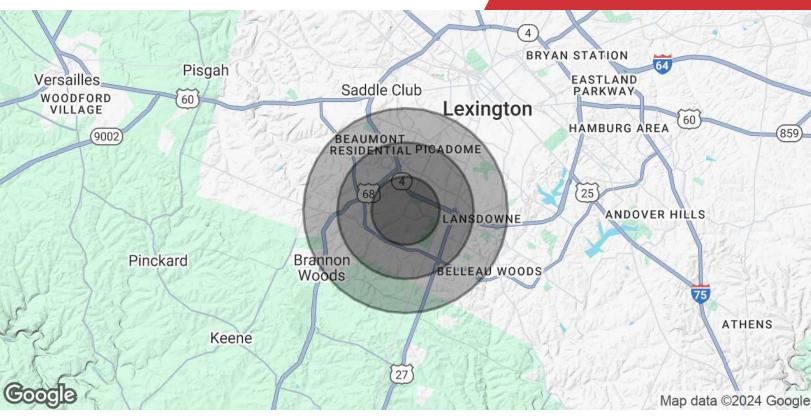
# For Sale 0.5 Acres | \$499,900 Zoned P-1







# For Sale 0.5 Acres | \$499,900 Zoned P-1



Population	1 Mile	2 Miles	3 Miles
Total Population	9,369	48,272	93,167
Average Age	43.1	39.9	38.9
Average Age (Male)	40.3	37.9	37.0
Average Age (Female)	45.4	41.5	40.5
Households & Income	1 Mile	2 Miles	3 Miles
Total Households	3,788	20,619	40,593
# of Persons per HH	2.5	2.5	2.4
Average HH Income	\$111,644	\$108,875	\$102,382
Average House Value	\$240,325	\$218,296	\$215,137

Demographic data derived from 2023 STDB