
RETAIL/COMMERCIAL SITE

OLD TRIANGLE RD. & FULLER HEIGHTS RD., TRIANGLE, VA 22172



SALE PRICE \$1,600,000

OFFERING SUMMARY

Lot Size: 1.1 Acres

Zoning: B-1

Market: Washington DC

Submarket: Woodbridge/I-95

Corridor

Parcel ID: 8188-63-6982, 8188-

63-5891, 8188-63-6286, & 8188-63-

7194

PROPERTY OVERVIEW

Approximately 1.1 acres zoned B-1 General Business. Many uses permitted by-right such as retail, gyms, restaurant, salon, child-care or craft brewery. Site also approved for a fuel station with 12 pumps and a convenience store. Existing 1,400 SF 2-bay auto repair shop can be utilized if purchaser continues to operate within the existing Nonconforming Use status.

LOCATION OVERVIEW

Located at the intersection of newly constructed traffic circle at Fuller Heights Rd. and bridge leading directly to entrance road to Quantico Marine Corps Base. Site is just over a tenth of a mile off Rt. 1/Main St. and less than 1 mile from I-95. Property has three frontages on Post St., Old Triangle Rd. and Fuller Heights Road. 7,400 VPD on Fuller Heights Rd. (2021 - pre-construction). This property is located in a Qualified HUBZone!

PRESENTED BY:

CARMELA PATRICK
COMMERCIAL AGENT

703.330.1224

carmela@weber-rector.com

COMMERCIAL REAL ESTATE SERVICES
9401 Battle StreetManassas, VA 20110
www.Weber-Rector.com

RETAIL/COMMERCIAL SITE

18704 OLD TRIANGLE RD TRIANGLE, VA 22172

ADDITIONAL PHOTOS







PRESENTED BY:

CARMELA PATRICK COMMERCIAL AGENT

703.330.1224

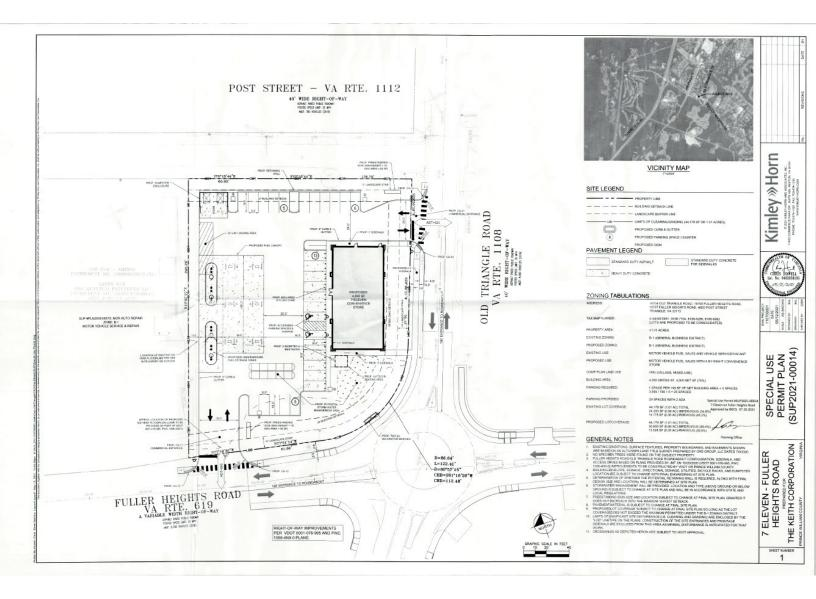
carmela@weber-rector.com

9401 Battle StreetManassas, VA 20110 www.Weber-Rector.com

RETAIL/COMMERCIAL SITE

OLD TRIANGLE RD. & FULLER HEIGHTS RD., TRIANGLE, VA 22172

SPECIAL USE PERMIT PLAN



PRESENTED BY:

CARMELA PATRICK
COMMERCIAL AGENT

703.330.1224

carmela@weber-rector.com

RETAIL/COMMERCIAL SITE

OLD TRIANGLE RD. & FULLER HEIGHTS RD., TRIANGLE, VA 22172

LOCATION MAP



PRESENTED BY:

CARMELA PATRICK COMMERCIAL AGENT

703.330.1224

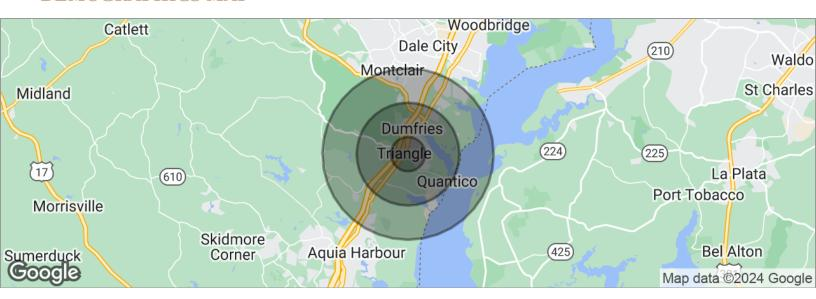
carmela@weber-rector.com



RETAIL/COMMERCIAL SITE

OLD TRIANGLE RD. & FULLER HEIGHTS RD., TRIANGLE, VA 22172

DEMOGRAPHICS MAP



POPULATION	1 MILE	3 MILES	5 MILES
Total population	6,819	32,777	74,361
Median age	34.0	31.9	34.9
Median age (male)	30.5	30.4	33.4
Median age (Female)	37.7	33.2	36.6
HOUSEHOLDS & INCOME	1 MILE	3 MILES	5 MILES
HOUSEHOLDS & INCOME Total households	1 MILE 2,138	3 MILES 10,193	5 MILES 24,140
Total households	2,138	10,193	24,140

^{*} Demographic data derived from 2020 ACS - US Census



CARMELA PATRICK COMMERCIAL AGENT

703.330.1224

carmela@weber-rector.com



RETAIL/COMMERCIAL SITE

OLD TRIANGLE RD. & FULLER HEIGHTS RD., TRIANGLE, VA 22172

ZONING INFORMATION

Prince William County B-1 By Right Uses		
Adult day-care facility	Mortuary, funeral home (except in shopping centers or shopping malls)	
Alarm systems operations, office	Motor vehicle parts, retail	
Ambulance service (commercial)	Nursing or convalescent care facility	
Assisted living facility	Office	
Barber shop or beautician studio, tanning and toning salon (one set of toning equipment only)	Office equipment sales, lease and service	
Business school	Optical and eye care facility	
Cafeteria/lunchroom/snack bar/automat	Package, telecommunications and courier service	
Catering—Commercial (off premises)	Pet store, in accordance with the provisions of section 32-	
Catering—Commercial (on or off premises)	Photographic processing laboratory	
Child-care facility	Place of religious worship or assembly	
Civic club	Private school (no boarding)	
College, university or seminary	Quick service food store	
Commercial artist or photographer's studio	Radio or TV broadcasting station	
Commercial bus station	Recording studio	
Computer and network services	Recreation facility, commercial (indoor)	
Craft brewery (not to exceed production of 10,000 barrels	Recycling collection points, subject to the standards in	
per year, May or may not be associated with a restaurant)	section 32-250.84	
Cultural arts center	Religious institution	
Dry cleaning/garment processing facility, retail, less than 3,000 square feet	Restaurant	
Dry cleaning pick-up facility	Restaurant, carry-out	
Event center/meeting hall	Retail store, less than 80,000 square feet	
Financial institution	School of special instruction	
Garden center	Shoe repair	
Greenhouse or nursery	Shopping center A, B, C or D (See Part 100)	
Hospital	Tailor, seamstress shop	
Hotel or motel	Theater (drive-in)	
Household equipment and appliance service	Theater (indoor)	
Institute for special education and training	Tool and equipment rental (minor)	
Interior design and decorating shop	Trade, conference or convention center	
Laundromat	Trade, technical and vocational school	
Lawn mower service	Travel agency	
Locksmith	Veterinary hospital	
Medical or dental laboratory	Wedding Chapel (except in shopping centers or shopping malls)	
Medical or dental office and clinic	11 to 12 to	

Aerial Video

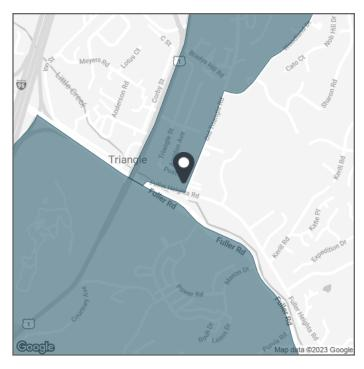


Offering is subject to errors, omissions, prior sale, change in price, or withdrawal without notice.



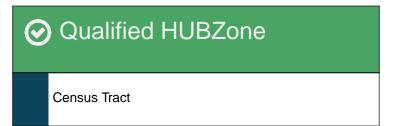
SBA HUBZone Qualification Report

View on HUBZone Map





38.545531°, -77.333063°



Designation Details

Census Tract	
Tract ID:	51153900901
County:	Prince William County
State:	VA