BARKER LOGISTICS CENTER





PROPERTY FEATURES

BUILDING SITE: Grade Level

SQUARE FOOTAGE: 100,000 SF

Demisable to 22,000 SF

OFFICE AREA: Build to Suit

CLEAR HEIGHT: 36'

POST CONFIG: 55' X 65'+

INSULATION: R-30 Roof Deck

R-16 Wall

OVERHEAD DOORS: 8 - Grade Level

56 - Dock High

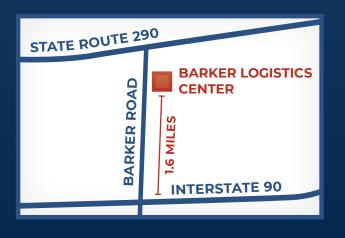
LIGHTING: LED

ELECTRICAL: 2,500 amp; 480 volt

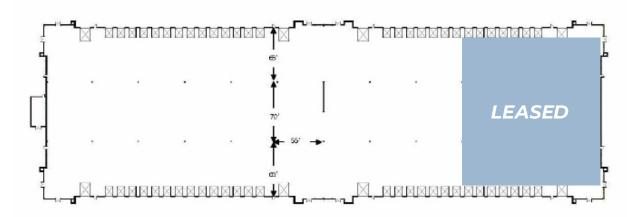
FIRE SPRINKLER: ESFR

TYPE OF LEASE: NNN

SHELL RATE \$0.69 PSF/MO NNN



BUILDING LAYOUT - PHASE 1



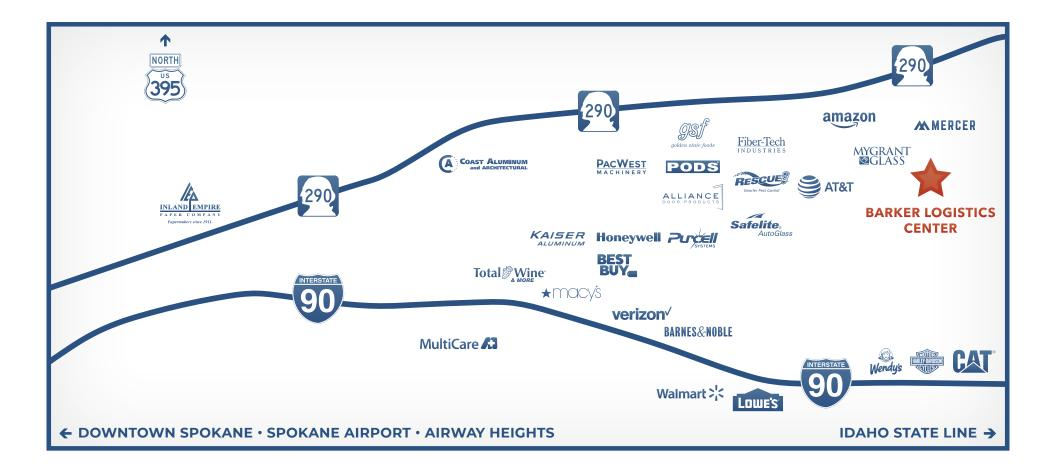
KEY FEATURES



20 Minute Drive to Spokane International Airport



Easy 1-90 and SR 290 Access



SPOKANE, THE CONNECTION CITY

Barker Logistics Center is located in the heart of the greater Spokane/Coeur d'Alene industrial corridor. Adjacent to the 5,000,000 square foot Spokane Business and Industrial Park and Amazon's new 1.3 million square foot fulfillment center, this location is ground zero for some of the nation's largest distribution and manufacturing companies. Nearby Interstate 90 offers quick and easy freeway access to all points from Seattle to Missoula. Crown West Realty, developers of Barker Logistics Center, control over 5,000,000 square feet of industrial product in the Spokane market. This depth of product and market share allows Crown West to provide the most competitive lease rates in the market. In addition, our in-house team of management, maintenance and construction personnel make every project seamless from beginning to end.



BARKER LOGISTICS CENTER

BARKER ROAD & GARLAND AVENUE

The largest city between Seattle and Minneapolis, Spokane is a natural site for distribution and logistics companies. Interstate 90, a major trans-continental highway, runs through the center of Spokane County, bisecting the cities of Liberty Lake, Spokane Valley, and Spokane. It is the northernmost, east-west, coast-to-coast highway in the country providing access from Seattle to New York. I-90 is the longest Interstate Highway in the United States at over 3,000 miles. Seattle is 279 miles west of Spokane, an approximate fourhour drive. North-south routes include US Highways 195, 395, 2 and I-95 and connect Spokane and North Idaho to the Canadian border 110 miles to the north, and as far as Mexico to the south.





20 Minute Drive to Spokane International Airport



Easy 1-90 and SR 290 Access

