

38 AC JACKSON TWP ROUTE 53 FARM

23815 S State Route 53 Elwood IL 60421

For more information contact:

Mark Goodwin 1-815-741-2226 mgoodwin@bigfarms.com

Goodwin & Associates Real Estate, LLC is an AGENT of the SELLERS.



County:	Will			
Township:	Jackson			
Gross Land Area:	38.26			
Property Type:	Agricultural Farmland			
Total Investment:	\$2,486,900.00			
Unit Price:	\$65,000 per acre			
Productivity Index (PI):	135.8			
Buildings:	Yes			
Utilities:	Near Site			
Zoning:	A-1, Agriculture			





38 acre parcel located on the northeast corner of Route 53 and W Millsdale Road just south of Joliet, IL in Jackson Township with prime development potential. This is an excellent location with frontage on Rt. 53 and zoned B-3 in the City of Joliet. There are multiple public transportation options, and located only a few miles south from Chicagoland Speedway and Route 66 Raceway. There is a good mix of commercial, industrial, residential, and agriculture in this area, including a Intermodal Terminal for Union Pacific Railroad and the BNSF Intermodal. There is an old farmhouse and buildings on the property.

The vibrant south end of Joliet, IL, offers unparalleled development potential. Boasting a strategic location within a rapidly growing community, the land presents an exceptional opportunity for investors and developers alike. Its proximity to key amenities, including transportation hubs, educational institutions, and commercial centers, makes it an ideal choice for residential, commercial, or mixed-use development projects. With its favorable zoning regulations and ample space, this property provides the canvas for innovative and profitable ventures. Don't miss the chance to capitalize on this promising investment opportunity in one of Joliet's most dynamic areas.



LISTING DETAILS

GENERAL INFORMATION	
Listing Name:	38 AC Jackson Twp Route 53 Farm
Tax ID Number/APN:	10-11-03-300-005-0000
Possible Uses:	Industrial Development
Zoning:	Currently zoned B-3 in the City of Joliet.
_0	
AREA & LOCATION	
School District:	Laraway CCSD 70C (P-8) Joliet Twp HSD 204 (9-12)
Location Description:	This property is located on the northeast corner of Route 53 & W Millsdale Road, south of Joliet near the Chicagoland Speedway and Route 66 Raceway.
Site Description:	This square-shaped parcel is very flat, and near 100% tillable acres, no wetlands or flood zones.
Side of Street:	This property is located on the east side of Route 53 and the north side of W Millsdale Road.
Highway Access:	The property is located on Route 53, which connects to I-80 and Route 52.
Road Type:	Asphalt/Blacktop
Legal Description:	PART OF THE SW1/4 SW1/4; PART OF THE SE1/4 SW1/4 OF SECTION 3, TOWNSHIP 34 NORTH, 10 EAST, WILL COUNTY, ILLINOIS
Property Visibility:	The property is visible from both Route 53 and W Millsdale Road.
Largest Nearby Street:	The largest nearby street is Route 53.
Transportation:	There is a Pace Bus Stop (Route 511) right at Route 53 & Milldale Road, which this parcel sits on the northeast corner of this intersection. This current bus route goes to PACE Transit Center, located right next to Joliet Metra & Amtrak Station.
	Joliet Metra/Amtrak Station is 5.5 miles to the north from the property. Midway Airport is located 44 miles north and O'Hare International Airport is 52.1 miles.
	widway Airport is located 44 miles north and O hare international Airport is 52.1 miles.
LAND RELATED	Wildway Airport is located 44 miles north and O hare international Airport is 52.1 miles.
LAND RELATED Lot Frontage (Feet):	
LAND RELATED Lot Frontage (Feet): Lot Depth:	1,314 feet of frontage on Route 53 and 1,233 feet of frontage on W Millsdale Road. Approximately 1226 feet east & west Approximately 1315 feet north & south
Lot Frontage (Feet):	1,314 feet of frontage on Route 53 and 1,233 feet of frontage on W Millsdale Road. Approximately 1226 feet east & west
Lot Frontage (Feet): Lot Depth:	1,314 feet of frontage on Route 53 and 1,233 feet of frontage on W Millsdale Road. Approximately 1226 feet east & west Approximately 1315 feet north & south
Lot Frontage (Feet): Lot Depth: Buildings:	1,314 feet of frontage on Route 53 and 1,233 feet of frontage on W Millsdale Road. Approximately 1226 feet east & west Approximately 1315 feet north & south There is a house and farm buildings on site.
Lot Frontage (Feet): Lot Depth: Buildings: Zoning Description:	1,314 feet of frontage on Route 53 and 1,233 feet of frontage on W Millsdale Road. Approximately 1226 feet east & west Approximately 1315 feet north & south There is a house and farm buildings on site. Currently zoned B-3 in the City of Joliet. No flood plain or wetlands indicated. Please see included FEMA and Wetland Maps provided by
Lot Frontage (Feet): Lot Depth: Buildings: Zoning Description: Flood Plain or Wetlands:	 1,314 feet of frontage on Route 53 and 1,233 feet of frontage on W Millsdale Road. Approximately 1226 feet east & west Approximately 1315 feet north & south There is a house and farm buildings on site. Currently zoned B-3 in the City of Joliet. No flood plain or wetlands indicated. Please see included FEMA and Wetland Maps provided by Surety Maps. The parcel is very flat with only an approximate deviation of 1.71 feet.
Lot Frontage (Feet): Lot Depth: Buildings: Zoning Description: Flood Plain or Wetlands:	 1,314 feet of frontage on Route 53 and 1,233 feet of frontage on W Millsdale Road. Approximately 1226 feet east & west Approximately 1315 feet north & south There is a house and farm buildings on site. Currently zoned B-3 in the City of Joliet. No flood plain or wetlands indicated. Please see included FEMA and Wetland Maps provided by Surety Maps.
Lot Frontage (Feet): Lot Depth: Buildings: Zoning Description: Flood Plain or Wetlands: Topography:	 1,314 feet of frontage on Route 53 and 1,233 feet of frontage on W Millsdale Road. Approximately 1226 feet east & west Approximately 1315 feet north & south There is a house and farm buildings on site. Currently zoned B-3 in the City of Joliet. No flood plain or wetlands indicated. Please see included FEMA and Wetland Maps provided by Surety Maps. The parcel is very flat with only an approximate deviation of 1.71 feet. Please see included topographical maps provided by Surety Maps. 42.1% Elpaso silty clay loam (356A) 36.9% Chenoa silty clay loam (614A)
Lot Frontage (Feet): Lot Depth: Buildings: Zoning Description: Flood Plain or Wetlands: Topography: Soil Type:	 1,314 feet of frontage on Route 53 and 1,233 feet of frontage on W Millsdale Road. Approximately 1226 feet east & west Approximately 1315 feet north & south There is a house and farm buildings on site. Currently zoned B-3 in the City of Joliet. No flood plain or wetlands indicated. Please see included FEMA and Wetland Maps provided by Surety Maps. The parcel is very flat with only an approximate deviation of 1.71 feet. Please see included topographical maps provided by Surety Maps. 42.1% Elpaso silty clay loam (356A) 36.9% Chenoa silty clay loam (614A) 21.0% Graymont silt loam (541B) Please see included Soil Map provided by Surety Maps.

LOCATION



Address: County:



38 AC Jackson Twp Route 53 Farm 23815 S State Route 53 Elwood IL 60421



PROPERTY MAP



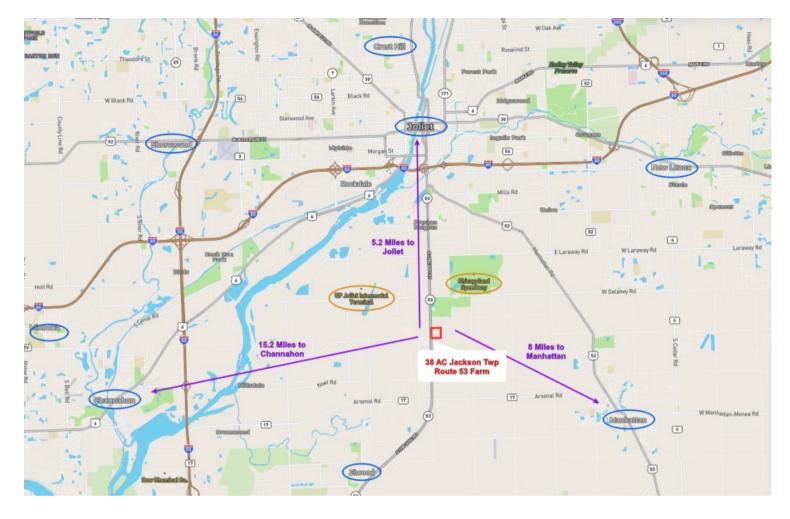


Mark Goodwin Phone: 815-741-2226 mgoodwin@bigfarms.com

Page 4 of 14

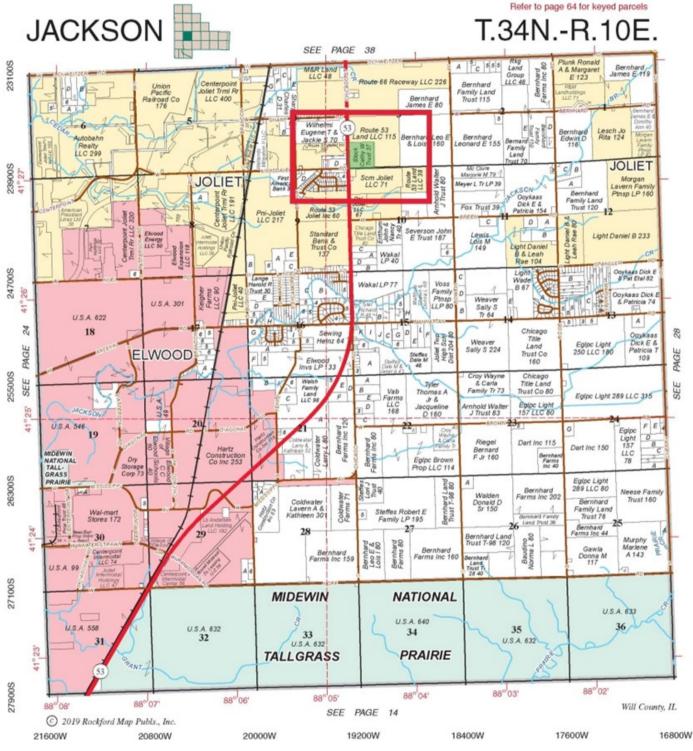


SURROUNDING AREA ROAD MAP





PLAT MAP



Plat Map reprinted with permission of Rockford Map Publishers, Inc.



Mark Goodwin Phone: 815-741-2226 mgoodwin@bigfarms.com

Page 6 of 14

www.bigfarms.com

FSA AERIAL MAP





Mark Goodwin Phone: 815-741-2226 mgoodwin@bigfarms.com

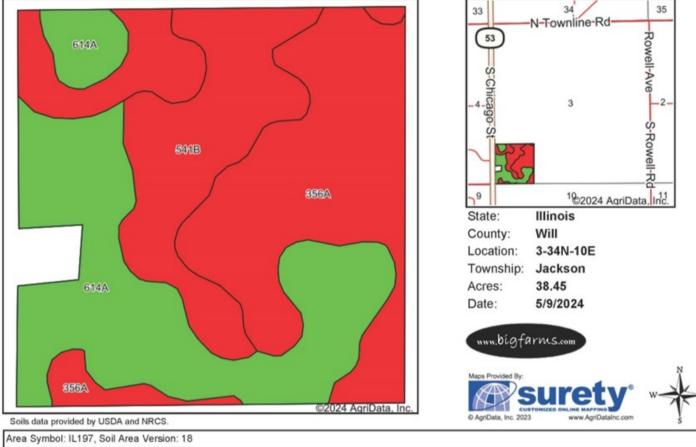
Page 7 of 14

www.bigfarms.com

38 AC Jackson Twp Route 53 Farm 23815 S State Route 53 Elwood IL 60421

www.bigfarms.com

SOIL MAP



Code	Soil Description	Acres	Percent of field	II. State Productivity Index Legend	Corn Bu/A	Soybeans Bu/A	Crop productivity index for optimum management
**356A	Elpaso silty clay loam, 0 to 2 percent slopes	16.18	42.1%		**195	**63	**144
**614A	Chenoa silty clay loam, 0 to 2 percent slopes	14.19	36.9%		**172	**56	**128
**541B	Graymont silt loam, 2 to 5 percent slopes	8.08	21.0%		**181	**56	**133
Weighted Average			183.6	58.9	135.8		

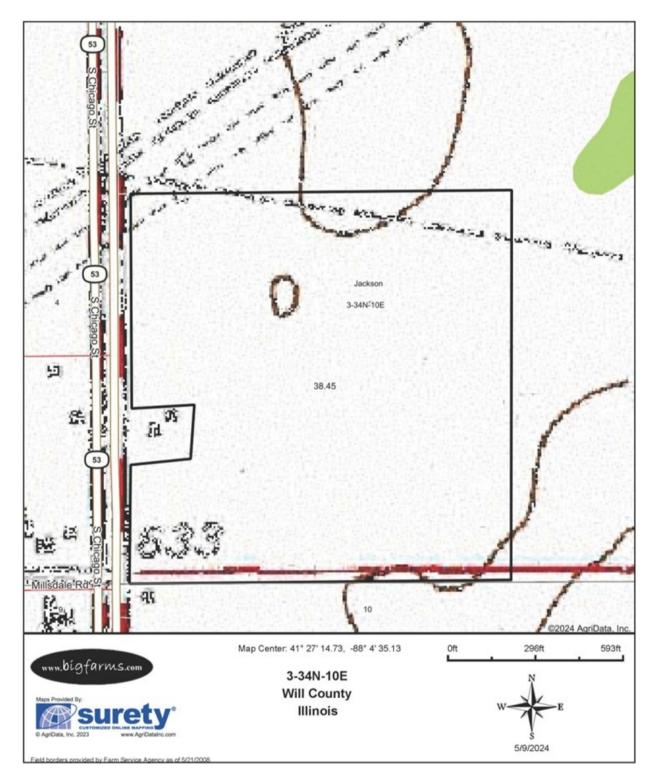
Table: Optimum Crop Productivity Ratings for Illinois Soil EFOTG are sourced from Bulletin 811 calculated Map Unit Base Yield Indices, and adjusted (Adj) for slope, erosion, flooding, and surface texture. Publication Date: 02-08-2023 Crop yields and productivity (B811 EFOTG) are maintained at the following USDA web site: 2023 Illinois Soil Productivity and Yield Indices:

https://efotg.sc.egov.usda.gov/#/state/IL/documents/section=2&folder=52809 ** Base indexes from Bulletin 811 adjusted for slope, erosion, flooding, and surface texture according to the II. Soils EFOTG





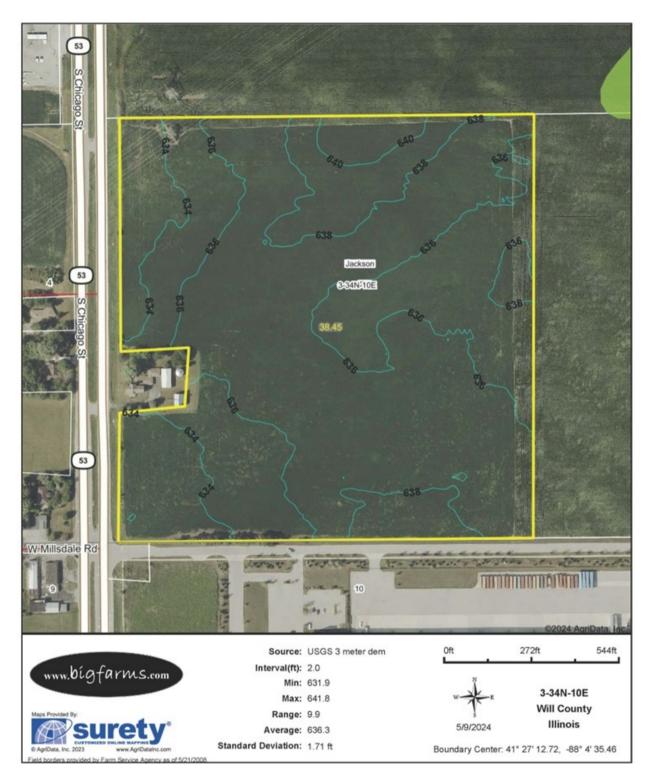
TOPO MAP







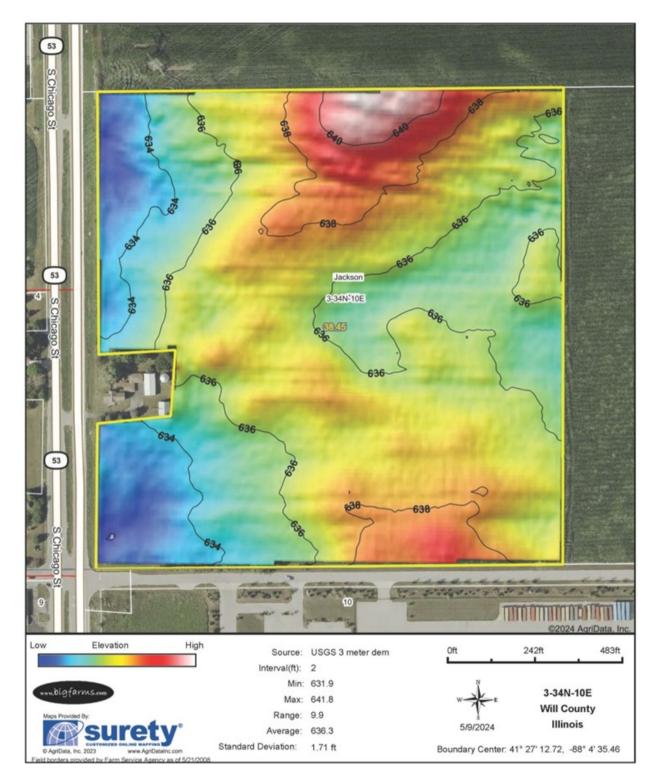
TOPO CONTOURS MAP







TOPO HILLSHADE MAP



www.bigfarms.com

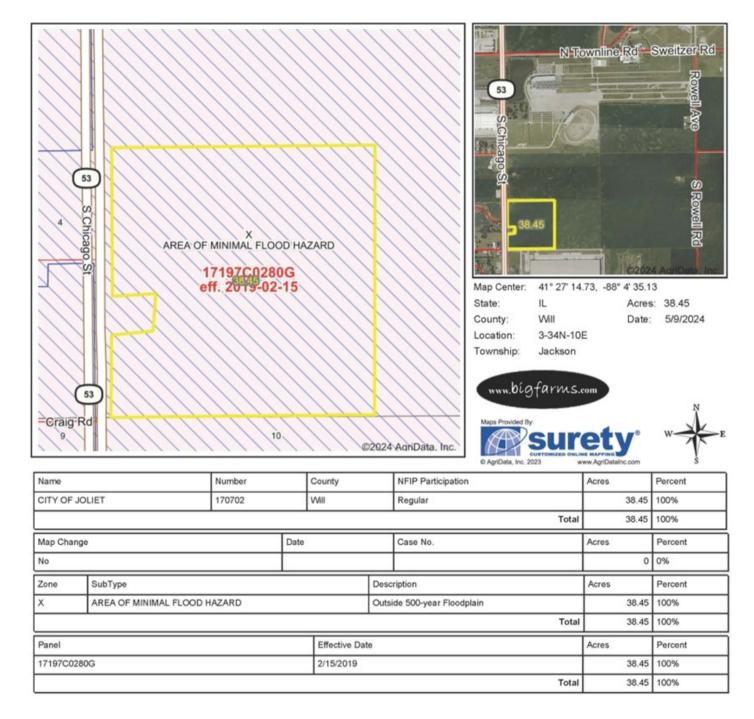
WETLAND MAP



Data Source: National Wetlands Inventory website. U.S. Dol, Fish and Wildlife Service, Washington, D.C. http://www.fws.gov/wetlands/



FEMA MAP





Mark Goodwin Phone: 815-741-2226 mgoodwin@bigfarms.com www.bigfarms.com



Goodwin & Associates Real Estate, LLC is an experienced Illinois land brokerage firm located in Shorewood, Illinois. We specialize in vacant land sales including farmland and commercial/residential development land. Managing Illinois Land Broker and owner, Mark Goodwin, has extensive background in both agriculture and Real Estate, which provides him the knowledge to effectively negotiate and close transactions.

Since 1996, Mark Goodwin has successfully provided brokerage services to landowners throughout the Midwest earning him the title of Accredited Land Consultant, (ALC) designated by the Realtors Land Institute. Throughout his life experiences Mark has acquired a unique background of understanding both the agricultural side of land sales as well as the development side and has made numerous valuable contacts with land owners, brokers and developers. Mark was awarded Illinois Land Broker of the Year in 2011 by the Illinois RLI Chapter.



www.bigfarms.com

AGENCY DISCLOSURE

Goodwin & Associates Real Estate, LLC has previously entered into an agreement with a client to provide certain real estate Illinois brokerage services through a Broker Associate who acts as that client's designated agent. As a result, **Broker Associate will not be acting as your agent but as agent of the seller**.

DISCLAIMER

These materials were prepared by Goodwin & Associates Real Estate, LLC, and contain selected information pertaining to the Property, and do not purport to be all-inclusive or to contain all of the information which prospective investors or users may desire. Additional information and an opportunity to inspect the Property will be made available upon request. Neither the Owner nor Goodwin & Associates Real Estate, LLC, nor any of their respective directors, officers, employees, shareholders or affiliates have made any representation or warranty, express or implied, as to the accuracy or completeness of this Presentation of any of its contents, and no legal commitment or obligation shall arise by reason of the Presentation or its contents. While we obtained the information above from sources we believe to be reliable, we have not verified the occupancy and make no guaranty, warranty or representation about it. It is submitted subject to the possibility of errors, corrections, change of price, or withdrawal without notice. If we have included projections, opinions, assumptions, or estimates they are for the purpose of example only, and may not represent current or future performance of the property. You, your tax, and legal advisers should conduct your own investigations of the property and the transaction.

