


10600 University Ave NW, Coon Rapids, MN

MULTI-TENANT OFFICE BUILDING FOR SALE



OFFERING MEMORANDUM

PRESENTED BY:

KW COMMERCIAL 2660 Arthur Street Roseville, MN 55113 CHAD HEER CCIM | Managing Director & Broker 0: 612.963.5147 C: 612.963.5147 chadheer@kwcommercial.com

Property Summary



VIDEO

360° VIRTUAL TOUR

PROPERTY DESCRIPTION

Introducing an exceptional investment opportunity in the city of Coon Rapids. This impressive 8,448 square foot office building, featuring 11+ suites, exudes timeless appeal and functionality. Built in 1987, the property offers a solid foundation for a range of business ventures; professional services, medical & traditional office users, with ample space for tenants to thrive. Its strategic location in Anoka county provides access to a wealth of amenities, restaurants, public transportation and business opportunities.

With its flexible layout and solid historical performance, this property is poised to deliver an attractive return on investment for discerning office building investors, or an owner-user, seeking a prime asset in a thriving market. Free, off-street parking lot in rear of building, allows tenants and their guests easy access to the main level entrance of building. A large monument in front of building, directly on University Avenue, promotes every tenant.

OFFERING SUMMARY

Sale Price:	\$ 795,000
Property Taxes (2024):	\$ 19,627
Year Built:	1987
Building Size:	8,448 SF
Traffia Counta on University (V/DD):	

Traffic Counts on University (VPD):

DEMOGRAPHICS	1 MILE	3 MILES	5 MILES
Total Households	4,620	30,718	74,537
Total Population	12,670	79,802	205,526
Average HH Income	\$99,719	\$107,850	\$121,444



Property Details

Sale Price	\$ 795,000	PROPERTY INFORMATION	
	+,	Property Type	COMMERCIAL - Office
LOCATION INFORMATION		Property Subtype	Office Building
Building Name	Coon Rapids Multi-Tenant Office Bldg for Sale	Lot Size	29,916 SF (0.69 Acres) 184 ' X 162'
Street Address	10600 University Ave NW	APN #	243124140087
City, State, Zip	Minneapolis, MN 55448		
County	Anoka	Legal Description	LOTS 3 & 4 BLK 3 LIBERTY PARK PLAT 2, SUBJ TO EASE OF REC
BUILDING INFORMATION			
Building Size	8,448 SF		
Building Class	B / C	UTILITIES & AMENITIES	
Number of Floors	2	Restrooms	4
Year Built	1987		

Additional Photos

















Additional Photos











Floor Plan | Main Level



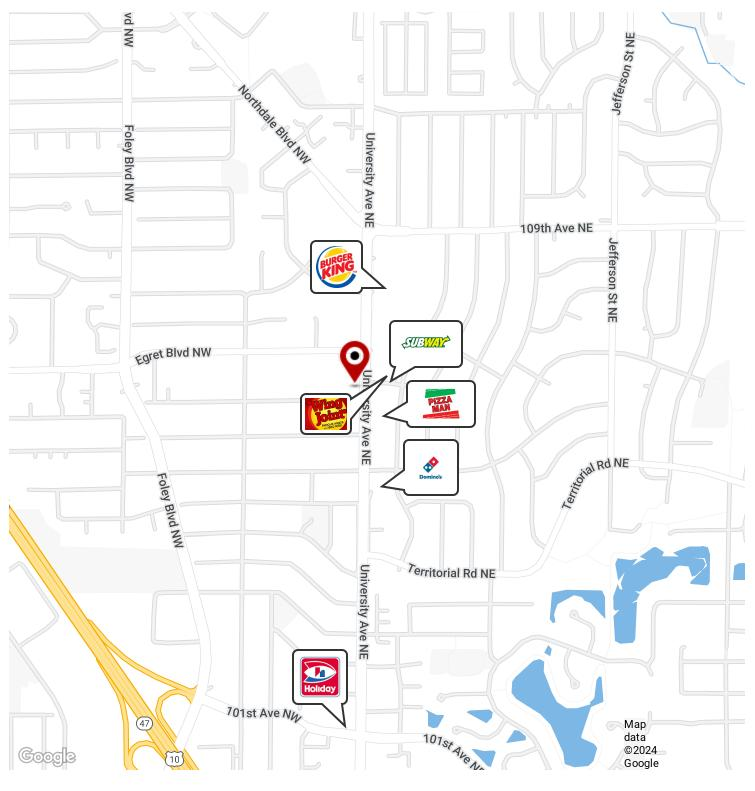


Floor Plan | Upper Level



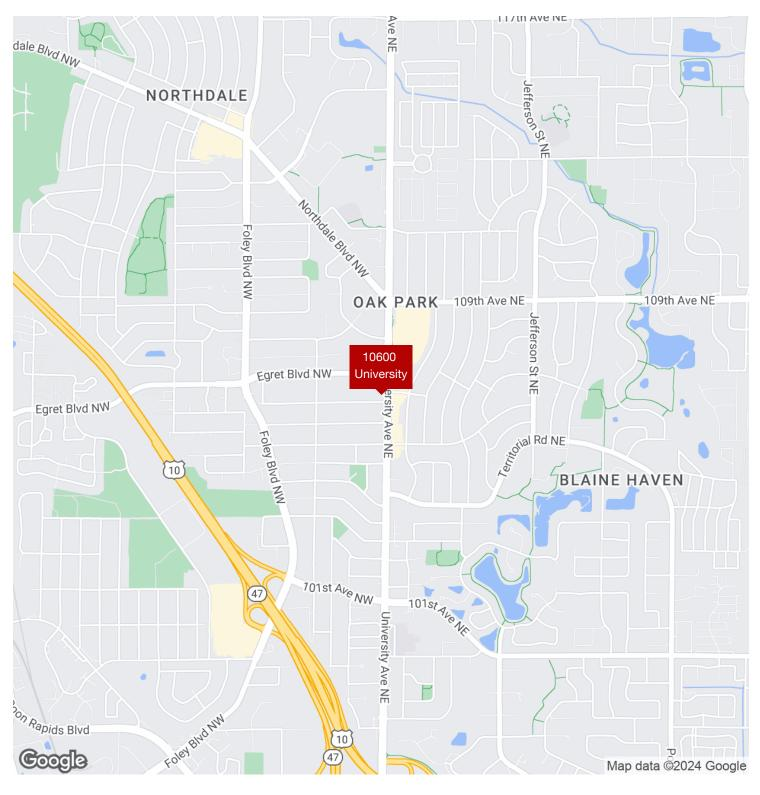


Retailer Map



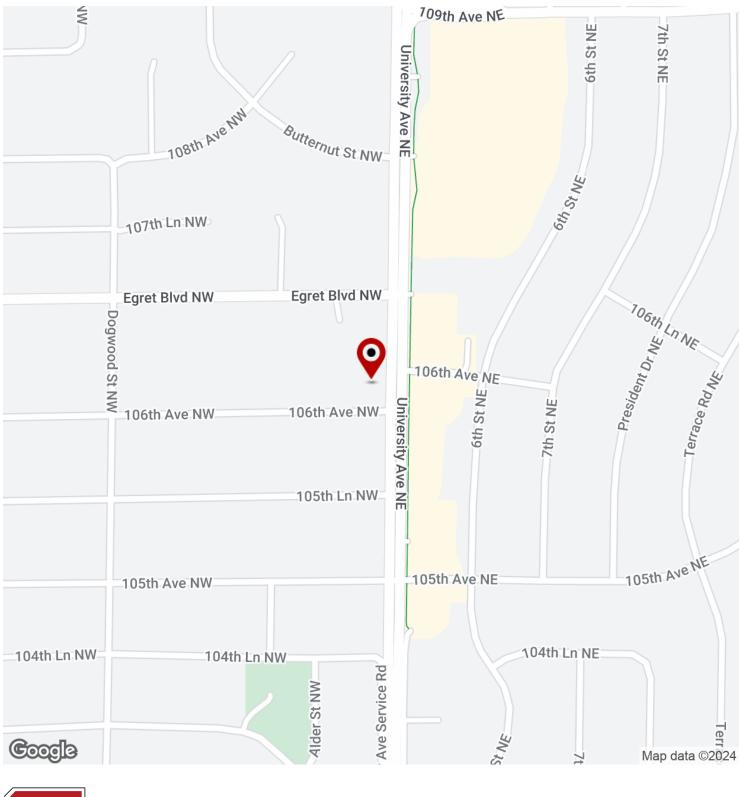


Regional Map






Location Map



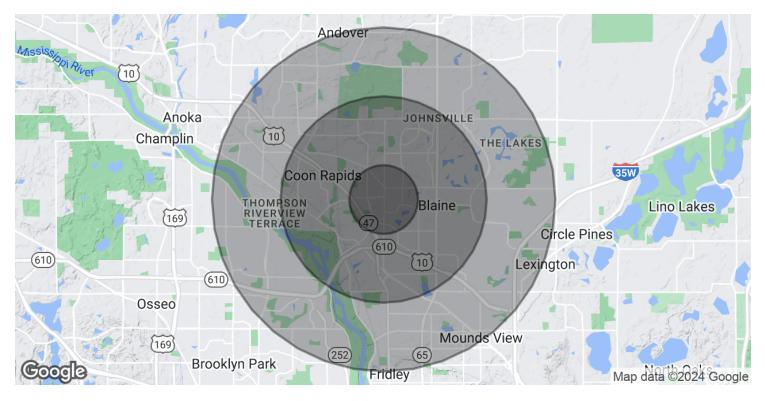


Aerial Map





Demographics Map & Report



POPULATION	1 MILE	3 MILES	5 MILES
Total Population	12,670	79,802	205,526
Average Age	39	40	39
Average Age (Male)	38	38	38
Average Age (Female)	40	41	40

HOUSEHOLDS & INCOME	1 MILE	3 MILES	5 MILES
Total Households	4,620	30,718	74,537
# of Persons per HH	2.7	2.6	2.8
Average HH Income	\$99,719	\$107,850	\$121,444
Average House Value	\$274,576	\$303,647	\$350,155
Demographics data derived from AlphaMap			

