

EXCLUSIVELY LISTED BY:

MARK SCHAFER Senior Associate mschafer@thomasduke.com



COMMERCIAL PROPERTY



EXECUTIVE SUMMARY: 48197 West Road | Wixom, MI 48393



OFFERING SUMMARY

Sale Price:	\$699,000.00
Price / Acre:	\$89,790.42
Lot Size:	7.79 Acres
Location Description:	South side of West Rd, west of Beck Rd
APN:	22-08-200-003
Zoning:	M1 - Light Industrial
Utilities:	Gas, Electric, Water, Sewer
Surrounding Businesses:	Glass and Mirror Craft, Diskraft, Car-O-Liner, Kord Industrial, Fiberclass, BLM Group

PROPERTY HIGHLIGHTS

- Redevelopment opportunity for industry
- Existing structure could be used for office
- Access to I-96 via Beck or Wixom Rd interchanges
- Water feature bisects the site
- Depth of site would allow for outside storage with Special Use Approval.
- Right turn in, right turn out to I-96 via Beck Rd or Wixom Rd interchanges

DEMOGRAPHICS	1 Mile	5 Miles	10 Miles
Total Households:	1,733	40,507	155,075
Total Population:	2,911	99,939	396,606
Average HH Income:	\$37,007	\$91,361	\$100,720

PROPERTY DETAILS: 48197 West Road | Wixom, MI 48393

PROPERTY ADDRESS:	48197 West Rd Wixom, MI 48393
LOCATION MARKET:	South side of West Rd, west of Beck Rd.
APN:	22-08-200-003
LEGAL DESCRIPTION:	T1N, R8E, SEC 8 PART OF NE 1/4 BEG AT PT DIST E 505.50 FT FROM N 1/4 COR, TH E 189.40 FT, TH S 00-23-00 E 1697.24 FT, TH W 210.25 FT, TH N 00-19-20 E 1695.50 FT TO BEG 7.79 A
ZONING:	M1 - Light Industrial
TAXES:	2021 Summer = \$6118.00 2020 Winter = \$150.11
	Capped Value: \$175,240.00 SEV & Assessed Value: \$219,880.00
SURROUNDING BUSINESSES:	Glass and Mirror Craft, Diskraft, Car-O-Liner, Kord Industrial, Fiberclass, BLM Group
UTILITIES DESCRIPTION:	Gas, Electric, Water, Sewer
TRAFFIC COUNT & STREETS:	West Rd = 7,268 (2 Way- CoStar 2015)
SIZE:	Land: 7.79 Acres Frontage: 189.40' on West Rd Ranch Home: 1,476 SF
SALE PRICE:	\$699,000.00 Cash Or land contract with minimum down payment of \$200,000.00

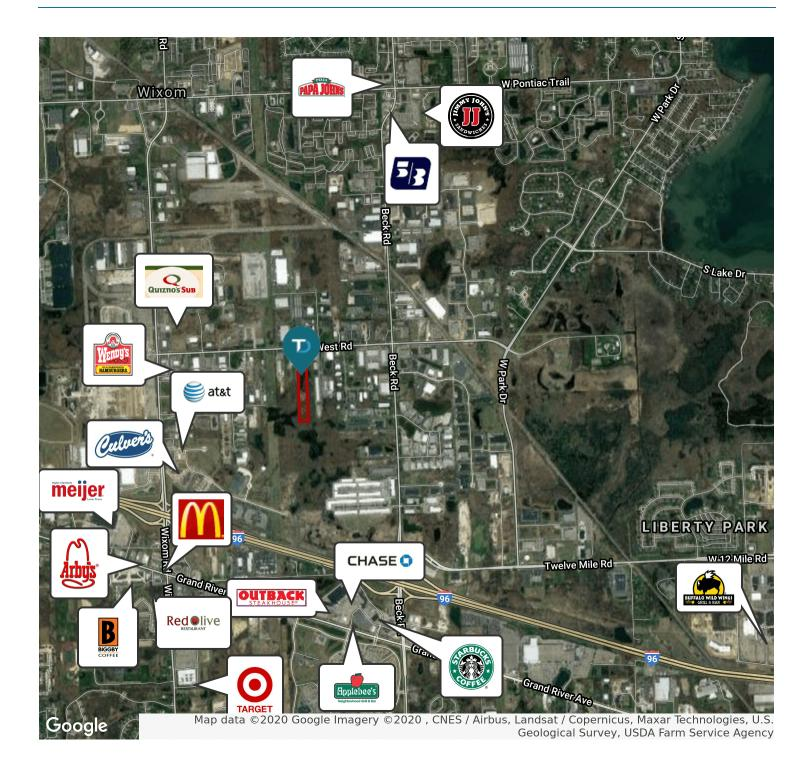


ADDITIONAL PHOTOS: 48197 West Road | Wixom, MI 48393

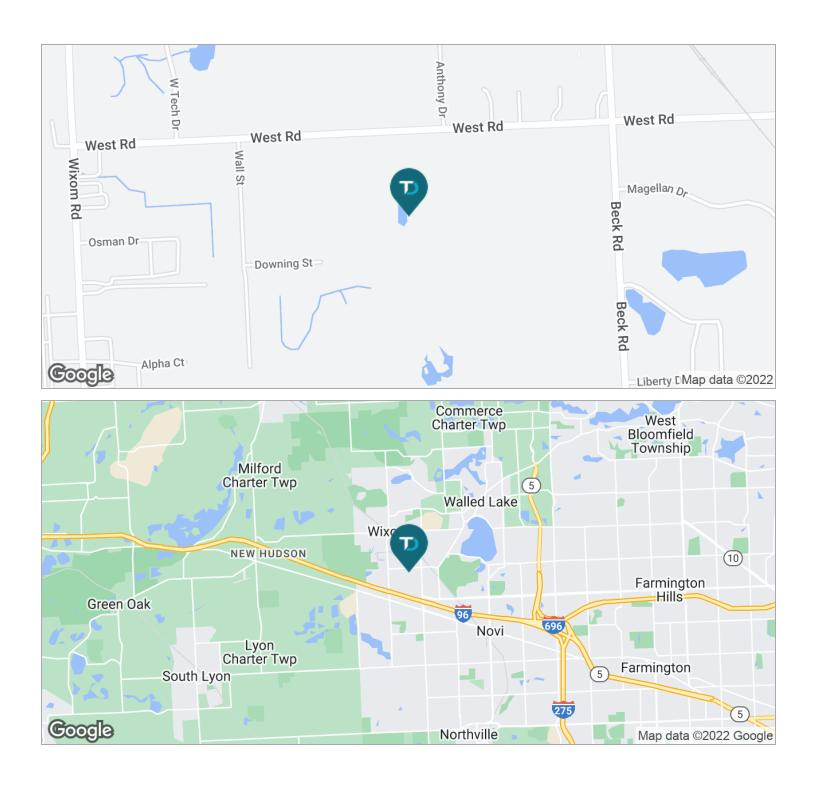


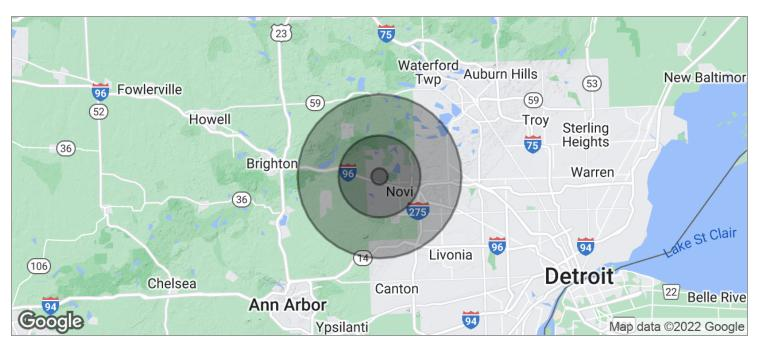
THOMAS DUKE COMPANY

AERIAL MAP: 48197 West Road | Wixom, MI 48393



LOCATION MAPS: 48197 West Road | Wixom, MI 48393





DEMOGRAPHICS MAP: 48197 West Road | Wixom, MI 48393

POPULATION	1 MILE	5 MILES	10 MILES	
TOTAL POPULATION	2,911	99,939	396,606	
MEDIAN AGE	27.1	37.6	40.1	
MEDIAN AGE (MALE)	28.5	37.0	39.0	
MEDIAN AGE (FEMALE)	26.3	38.1	41.2	
HOUSEHOLDS & INCOME	1 MILE	5 MILES	10 MILES	
TOTAL HOUSEHOLDS	1,733	40,507	155,075	
TOTAL HOUSEHOLDS # OF PERSONS PER HH	1,733 1.7	40,507 2.5	155,075 2.6	
	,)	

* Demographic data derived from 2010 US Census