
## 4 MILE FORK HOUSE - RETIAL/OFFICE

10702 Patriot Hwy Fredericksburg, VA 22408



**SALE PRICE** 

PRICE REDUCED TO \$1,200,000



### 4 MILE FORK HOUSE - RETIAL/OFFICE

10702 Patriot Hwy Fredericksburg, VA 22408



#### PROPERTY DESCRIPTION

The last lot at 4 Mile Fork

The Best Visibility at the intersection

Zoned C-3

Great for Office or Retail Business 800 sf Building on the Property

Concrete Pad at Rear of Property

Great Access from Rt 1 and Courthouse Road

#### **LOCATION DESCRIPTION**

One of the busiest corners in the Fredericksburg Region At the Corner of 4 Mile Fork Intersection

Right Next to Hardees

Across the Street from Pohanka Nissan & Sheehy Buick GMC

Rt 1 and Courthouse Road

#### **OFFERING SUMMARY**

Average HH Income

Sale Price:			\$1,200,000
Lot Size:			0.21 Acres
Building Size:			800 SF
DEMOGRAPHICS	1 MILE	3 MILES	5 MILES
Total Households	1,742	15,922	39,268
Total Population	4,565	43,223	108,751

\$81,883

\$80,274

\$80,481



## 4 MILE FORK HOUSE - RETIAL/OFFICE

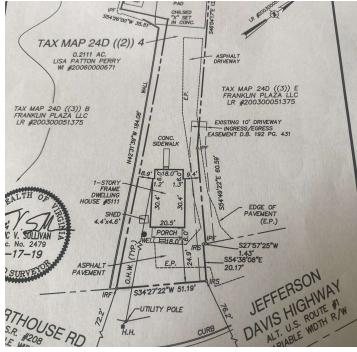
10702 Patriot Hwy Fredericksburg, VA 22408













## 4 MILE FORK HOUSE - RETIAL/OFFICE

10702 Patriot Hwy Fredericksburg, VA 22408

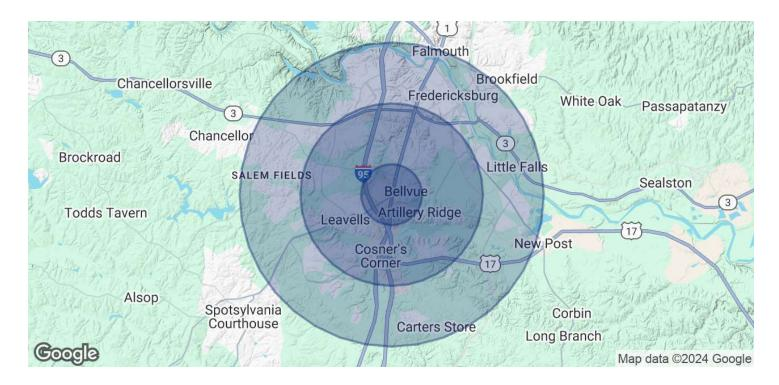






## 4 MILE FORK HOUSE - RETIAL/OFFICE

10702 Patriot Hwy Fredericksburg, VA 22408



POPULATION	1 MILE	3 MILES	5 MILES
Total Population	4,565	43,223	108,751
Average Age	36	35.9	34.2
Average Age (Male)	35.5	34.2	32.7
Average Age (Female)	36.5	36.8	35.5
HOUSEHOLDS & INCOME	1 MILE	3 MILES	5 MILES
Total Households	1,742	15,922	39,268
# of Persons per HH	2.6	2.7	2.8
Average HH Income	\$81,883	\$80,274	\$80,481
Average House Value	\$282,595	\$301,026	\$330,801

<sup>\*</sup> Demographic data derived from 2020 ACS - US Census

