

Map data ©2023 Imagery ©2023 . CNES / Airbus, Maxar Technologies, U.S. Geological

EXCLUSIVELY LISTED BY: JOHN PORTH

Rd

Vice President jkporth@thomasduke.com MARK SZERLAG Senior Partner mszerlag@thomasduke.com

> THOMAS DUKE COMPANY COMMERCIAL PROPERTY



Maltby Rd 16-08-100-0 Whitmore Lake Rd 23 13103-100-029 1027 11001023 13-03-100-014 13.013.000.027 -100-010 23 Fieldcrest Ur 100-004

EXECUTIVE SUMMARY: 10 Acres Whitmore Lake Road | Brighton, MI 48116

OFFERING SUMMARY

64

8-100-011

Sale Price:	\$2,500,000.00	
Lot Size:	10+/- Acres	
APN:	16-08-100-022	
Zoning:	LI - Light Industrial	
Price / AC:	\$250,000.00	
Utilities:	City Water available; Sewer (at Maltby Road)	
Location Description:	Located on the west side of Whitmore Lake Road, just south of Maltby Road.	

PROPERTY HIGHLIGHTS

- Visibility from US23.
- Easy freeway access.
- Near regional shopping mall. ٠
- Commercial/Office/Industrial

DEMOGRAPHICS	1 Mile	5 Miles	10 Miles
Total Households:	639	19,382	60,835
Total Population:	1,763	49,791	162,192
Average HH Income:	\$79,609	\$86,445	\$87,418

PROPERTY DETAILS: 10 Acres Whitmore Lake Road | Brighton, MI 48116

\$2,500,000.00

SALE PRICE

LOCATION INFORMATION

Building Name	10 Acres Whitmore Lake Road
Street Address	7202 Whitmore Lake Road
City, State, Zip	Brighton, MI 48116
County/Township	Livingston County

LAND

Irrigation	Yes
Water	Yes
Telephone	Yes
Cable	Yes
Sewer	Yes

PROPERTY DETAILS

Property Type	Land
2017 Traffic Count	Whitmore Lake Road = 6,637
	US23 = 33,420
	Maltby Rd = 3,230
Zoning	LI - Light Industrial
Lot Size	10+/- Acres
APN#	16-08-100-022
Legal Description	SEC 8 T1N R6E COMM N 1/4 COR OF
	SEC, TH S 01*W 667.32 FT FOR POB,
	TH S 01*W 326.80 FT, TH N 89*W
	1334.10 FT, TH N 01*E 326.80 FT, TH S
	89*E 1334.67 FT TO POB, 10.01AC,
	SPLIT FROM 001, 10-81, PARCEL F
Taxes	2021 Winter = \$2,696.99
	2022 Summer = \$4,716.37

PARKING & TRANSPORTATION

Street Parking

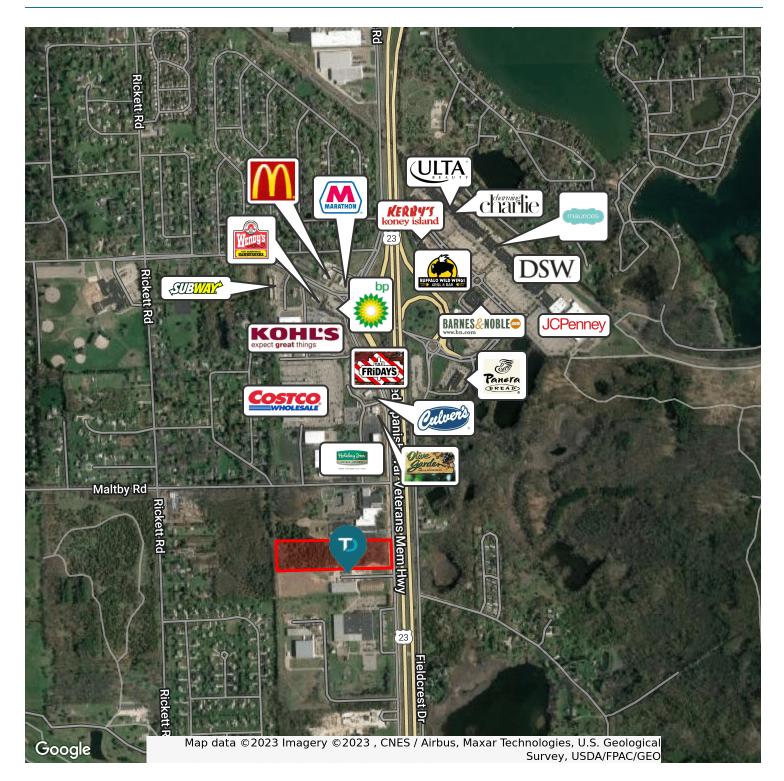
Yes

UTILITIES & AMENITIES

Power Utilities Description V

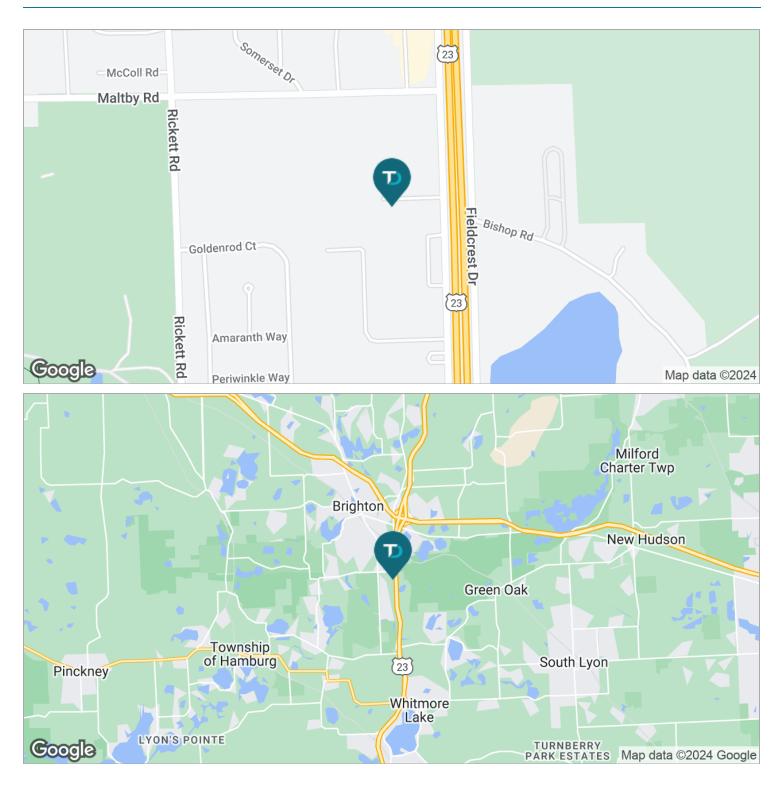
Yes Water & Sewer (at Maltby Road)

THOMAS DUKE COMPANY

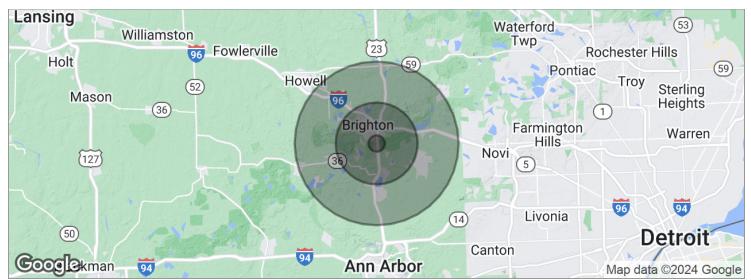


RETAILER MAP: 10 Acres Whitmore Lake Road | Brighton, MI 48116

THOMAS DUKE COMPANY



LOCATION MAPS: 10 Acres Whitmore Lake Road | Brighton, MI 48116



DEMOGRAPHICS MAP: 10 Acres Whitmore Lake Road | Brighton, MI 48116

POPULATION	1 MILE	5 MILES	10 MILES
Total population	1,763	49,791	162,192
Median age	39.2	42.2	40.0
Median age (male)	40.7	42.2	39.4
Median age (Female)	36.5	42.1	40.6
HOUSEHOLDS & INCOME	1 MILE	5 MILES	10 MILES
Total households	639	19,382	60,835
# of persons per HH	2.8	2.6	2.7
Average HH income	\$79,609	\$86,445	\$87,418
Average house value	\$236,123	\$248,725	\$261,625

* Demographic data derived from 2020 ACS - US Census