


William Low, Jr.
President
413.237.9692
bill@lowpicard.com



OFFICE PROPERTY FOR SALE

43 WEST SCHOOL ST

43 W School St West Springfield, MA 01089

L&P Commercial 200 North Main Street, Suite 3 413.595.8008 | lowpicard.com

43 W School St West Springfield, MA 01089



OFFERING SUMMARY

| Sale Price: | \$375,000 |
|------------------|---------------------|
| Building Size: | 5,416 SF |
| Available SF: | 2,010 |
| Lot Size: | 0.45 Acres |
| Number of Units: | 2 |
| Price / SF: | \$69.24 |
| Year Built: | 1930 |
| Zoning: | ВВ |
| Assessment: | \$312,400 |
| Tax: | \$9,459.47 |
| Market: | Western Ma. |
| Submarket: | Greater Springfield |

PROPERTY OVERVIEW

Building has newer HVAC system, first floor subdivided to create a 2,000 SF vacancy with offices or apartment on second floor. McNeill HVAC has 3,000 SF on the left side of the building with a new heating system. 13,000 SF parking/yard area.

PROPERTY HIGHLIGHTS

- - 5,416 SF building
- - 2 units
- - Built in 1930
- Zoned BB
- · Western MA location
- 60% occupancy



Tenant's Waiting Area







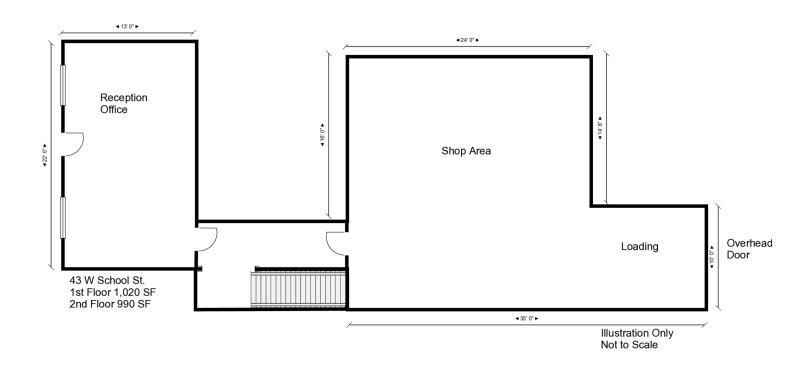
Tenant Warehouse & Vacant Shop Area







Floor Plan of Vacant Right Side



AVAILABLE SPACES

| SUITE | TENANT | SIZE | ТҮРЕ | RATE | DESCRIPTION | |
|-------|--------|------|------|-------|-------------|--|
| SUITE | | GIZE | | IVALL | | |

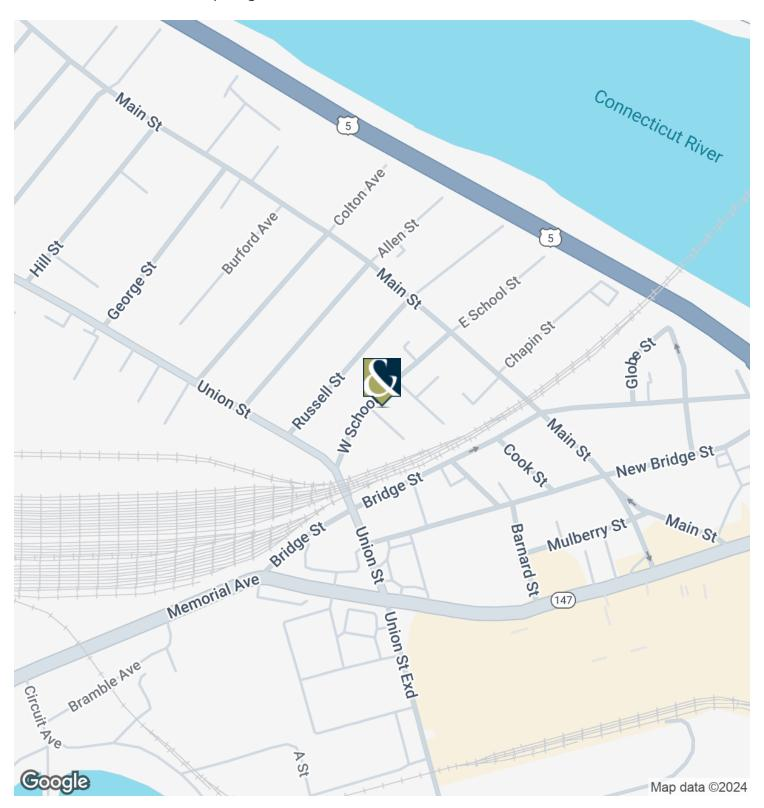


Plot Plan



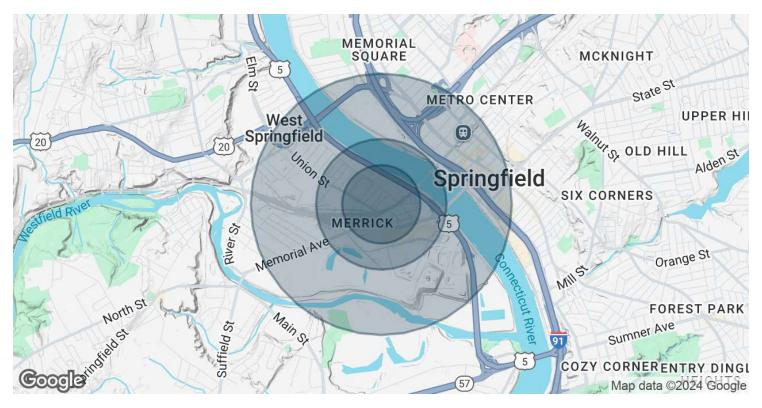


43 W School St West Springfield, MA 01089





43 W School St West Springfield, MA 01089



| POPULATION | 0.3 MILES | 0.5 MILES | 1 MILE |
|----------------------|-----------|-----------|--------|
| Total Population | 1,671 | 2,662 | 7,394 |
| Average Age | 34 | 34 | 37 |
| Average Age (Male) | 34 | 34 | 36 |
| Average Age (Female) | 34 | 35 | 38 |

| HOUSEHOLDS & INCOME | 0.3 MILES | 0.5 MILES | 1 MILE |
|---------------------|-----------|-----------|-----------|
| Total Households | 560 | 908 | 3,151 |
| # of Persons per HH | 3 | 2.9 | 2.3 |
| Average HH Income | \$52,470 | \$54,104 | \$52,248 |
| Average House Value | \$249,073 | \$244,323 | \$220,332 |

Demographics data derived from AlphaMap

