

#### **DESCRIPTION**

A TRACT OR PARCEL OF LAND CONTAINING 11.250 ACRES OR 490,034 SQUARE FEET, BEING THE SAME CALLED 11.250 ACRE TRACT DESCRIBED IN DEED TO INTERNATIONAL BANK OF COMMERCE, AS RECORDED UNDER HARRIS COUNTY CLERK'S FILE (H.C.C.F.) NO. 20120249527, SITUATED IN THE D. WHITE SURVEY, ABSTRACT NO. 881, HARRIS COUNTY, TEXAS, WITH SAID 11.250 ACRE TRACT BEING MORE PARTICULARLY DESCRIBED BY METES AND BOUNDS AS FOLLOWS, WITH ALL BEARINGS BASED ON THE TEXAS STATE PLANE COORDINATE SYSTEM, SOUTH CENTRAL ZONE (NAD 83):

BEGINNING AT A CUT "X" IN CONCRETE FOUND ON THE SOUTHERLY

RIGHT-OF-WAY (R.O.W.) LINE OF BELTWAY 8 (R.O.W. WIDTH VARIES), MARKING THE NORTHWEST CORNER OF LOT 1, BLOCK 1, MINOR SUBDIVISION PLAT OF REC-TIME SUBDIVISION, MAP OR PLAT THEREOF RECORDED UNDER FILM CODE (F.C.) NUMBER 600053, HARRIS COUNTY MAP RECORDS (H.C.M.R.) AND THE NORTHEAST CORNER OF THE HEREIN DESCRIBED TRACT; THENCE, SOUTH 02 DEG. 54 MIN. 49 SEC. EAST, ALONG THE COMMON LINE OF SAID LOT 1 AND SAID 11.250 ACRE TRACT, A DISTANCE OF 1,290.25 FEET TO THE A

CAPPED 5/8 INCH IRON ROD STAMPED "COTTON" FOUND MARKING THE SOUTHWEST CORNER OF SAID LOT 1 AND THE SOUTHEAST CORNER OF THE HEREIN DESCRIBED TRACT, FROM WHICH A 5/8 INCH IRON ROD FOUND MARKING THE SOUTHEAST CORNER OF SAID LOT 1 BEARS NORTH 86 DEG. 18 MIN. 26 SEC. EAST, A DISTANCE OF 660.04

THENCE, SOUTH 86 DEG. 18 MIN. 26 SEC. WEST, A DISTANCE OF 385.99 FEET TO A CAPPED 5/8 INCH IRON ROD STAMPED "WINDROSE" FOUND MARKING THE SOUTHEAST CORNER OF A CALLED 7.405 ACRE TRACT DESCRIBED IN DEED TO RCI HOLDINGS, INC., RECORDED UNDER H.C.C.F. NO. RP-2018-578200 AND THE SOUTHWEST CORNER OF THE HEREIN DESCRIBED TRACT;

THENCE, NORTH 02 DEG. 54 MIN. 50 WEST, ALONG THE COMMON LINE OF SAID 11.250 ACRE TRACT AND SAID 7.405 ACRE TRACT, A DISTANCE OF 1,245.89 FEET TO A CAPPED 5/8 INCH IRON ROD STAMPED "WINDROSE" FOUND ON THE CURVED SOUTH R.O.W. LINE OF SAID BELTWAY 8, MARKING THE BEGINNING OF A NON—TANGENT CURVE TO THE RIGHT, THE NORTHEAST CORNER OF SAID 7.405 ACRE TRACT AND THE NORTHEAST CORNER OF THE HEREIN DESCRIBED TRACT; THENCE, ALONG THE CURVED SOUTH R.O.W. LINE OF SAID BELTWAY 8 AND IN A NORTHEASTERLY DIRECTION ALONG SAID CURVE TO THE RIGHT, HAVING A RADIUS OF 954.93 FEET, A CENTRAL ANGLE OF 05 DEG. 10 MIN. 05 SEC., AN ARC LENGTH OF 86.13 FEET, AND A CHORD BEARING AND DISTANCE OF NORTH 77 DEG. 51 MIN. 01

SEC. EAST — 86.11 FEET TO A TEXAS DEPARTMENT OF TRANSPORTATION (T.X.D.O.T.) MONUMENT FOUND MARKING THE END OF SAID CURVE; THENCE, NORTH 80 DEG. 18 MIN. 17 SEC. EAST, CONTINUING ALONG THE SOUTH R.O.W. LINE OF SAID BELTWAY 8, A DISTANCE OF 303.09 FEET TO THE PLACE OF BEGINNING AND CONTAINING 11.250 ACRES OR 490,034 SQUARE FEET OF LAND, AS SHOWN ON JOB NO. 54839—11.250AC., PREPARED BY WINDROSE LAND SERVICES.

### **GENERAL NOTES**

1. SURVEYOR DID NOT ABSTRACT SUBJECT PROPERTY. THIS SURVEY WAS PREPARED WITH INFORMATION CONTAINED IN TITLE COMMITMENT OF NO. CTH-FRW-CTT21739400LD OF CHICAGO TITLE INSURANCE COMPANY, EFFECTIVE DATE OF MARCH 9, 2021, ISSUED DATE OF MARCH 16, 2021, AND IS SUBJECT TO THE LIMITATIONS OF THAT COMMITMENT.

2. BEARINGS WERE BASED ON THE TEXAS STATE PLANE COORDINATE SYSTEM, SOUTH CENTRAL ZONE (NAD 83). ALL DISTANCES SHOWN HEREON ARE SURFACE DISTANCES AND MAY BE BROUGHT TO GRID BY APPLYING THE FOLLOWING SCALE FACTOR:

3. ACCORDING TO THE FEDERAL EMERGENCY MANAGEMENT AGENCY (FEMA), FLOOD INSURANCE RATE MAP (FIRM) FOR HARRIS COUNTY, TEXAS, MAP NO. 48201C1010L INSURANCE RATE MAP (FIRM) FOR HARRIS COUNTY, TEXAS, MAP NO. 48201C1010L REVISED/DATED JUNE 18, 2007, THE SUBJECT TRACT APPEARS TO LIE WITHIN SHADED ZONE "X" AND "AE" FLOOD ZONE. THIS DETERMINATION WAS DONE BY GRAPHIC PLOTTING AND IS APPROXIMATE ONLY, AND HAS NOT BEEN FIELD VERIFIED. THIS FLOOD STATEMENT DOES NOT IMPLY THAT THE PROPERTY OR STRUCTURES THEREON WILL BE FREE FROM FLOODING OR FLOOD DAMAGE. ON RARE OCCASIONS FLOODS CAN AND WILL OCCUR AND FLOOD HEIGHTS MAY BE INCREASED BY MAN—MADE OR NATURAL CAUSES. THIS FLOOD STATEMENT SHALL NOT CREATE LIABILITY ON THE PART OF WINDROSE LAND SERVICES.

4. READILY VISIBLE IMPROVEMENTS AND UTILITIES WERE LOCATED WITH THIS SURVEY, NO SUBSURFACE PROBING, EXCAVATION OR EXPLORATION WAS PERFORMED BY WINDROSE

5. ENVIRONMENTAL AND DRAINAGE ISSUES ARE BEYOND THE SCOPE OF THIS SURVEY. 6. THE SQUARE FOOTAGE TOTALS SHOWN HEREON ARE BASED ON THE MATHEMATICAL CLOSURE OF THE COURSES AND DISTANCES REFLECTED ON THE SURVEY. IT DOES NOT INCLUDE THE TOLERANCES THAT MAY BE PRESENT DUE TO THE POSITIONAL ACCURACY OF THE BOUNDARY MONUMENTATION. 7. FENCES SHOWN HEREON WITH DIMENSIONAL TIES ARE SHOWN WHERE THEY ARE PHYSICALLY MEASURED. THE FENCE MAY MEANDER BETWEEN MEASURED LOCATIONS.

8. THE WORD "CERTIFY" OR "CERTIFICATE" AS SHOWN AND USED HEREON MEANS AN EXPRESSION OF PROFESSIONAL OPINION REGARDING THE FACTS OF THE SURVEY AND DOES NOT CONSTITUTE A WARRANTY OR GUARANTEE EXPRESSED OR IMPLIED. 9. WITH REGARD TO ITEM 2 OF THE ALTA TABLE "A" OPTIONAL SURVEY RESPONSIBILITIES AND SPECIFICATIONS, ACCORDING TO THE HARRIS COUNTY APPRAISAL DISTRICT, THE ADDRESS OF THE SUBJECT TRACT (TAX ID NO. 0451850000126) IS 0 SAM HOUSTON PARKWAY, HOUSTON, TX 77047.

10. THE SUBJECT TRACT LIES WITHIN UNINCORPORATED HARRIS COUNTY. THERE IS NO ZONING DESIGNATION FOR THIS AREA. 11. WITH REGARD TO ITEM 9 OF THE ALTA TABLE "A" OPTIONAL SURVEY RESPONSIBILITIES AND SPECIFICATIONS, THERE WERE O REGULAR STRIPED PARKING SPACES AND O HANDICAPPED STRIPED PARKING SPACES ON THE SUBJECT TRACT AT THE TIME OF

12. WITH REGARD TO ITEM 16 OF THE ALTA TABLE "A" OPTIONAL SURVEY RESPONSIBILITIES AND SPECIFICATIONS, THERE WAS NO OBSERVED EVIDENCE OF EARTH MOVING WORK, BUILDING CONSTRUCTION OR BUILDING ADDITIONS ON THE SUBJECT TRACT AT THE 13. WITH REGARD TO ITEM 17 OF THE ALTA TABLE "A" OPTIONAL SURVEY RESPONSIBILITIES AND SPECIFICATIONS, THERE WAS NO OBSERVED EVIDENCE OF RECENT STREET, SIDEWELK CONSTRUCTION OR REPAIRS ON THE SUBJECT TRACT AT THE TIME OF

## SCHEDULE 'B' NOTES

10c. EASEMENT(S) FOR THE PURPOSE(S) SHOWN BELOW AND RIGHTS INCIDENTAL THERETO, AS GRANTED IN A DOCUMENT:

GRANTED TO: CITY OF PEARLAND PURPOSE: WATER AND SEWER UTILITIES

RECORDING DATE: NOVEMBER 20, 2008

RECORDING NO: HARRIS COUNTY CLERK'S FILE NO. 20080570309

AFFECTS: THE NORTH PROPERTY LINE AS SET FORTH AND DESCRIBED IN INSTRUMENT GRANTING SAME (SHOWN HEREON)

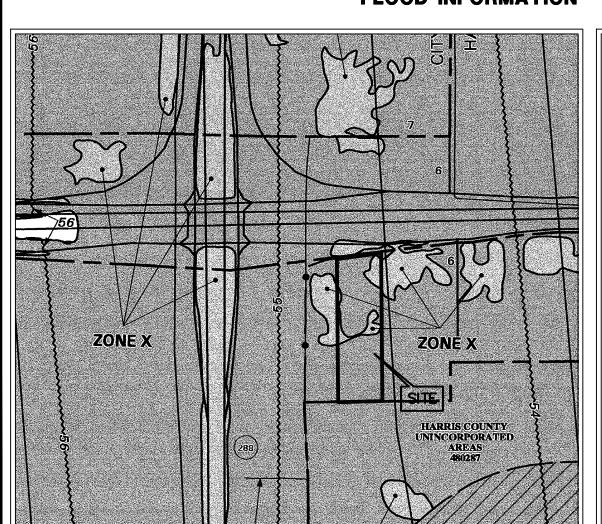
## SURVEYOR'S CERTIFICATION

TO: RCI HOLDINGS, INC INTERNATIONAL BANK OF COMMERCE CHICAGO TITLE INSURANCE COMPANY

THIS IS TO CERTIFY THAT THIS MAP OR PLAT AND THE SURVEY ON WHICH IT IS BASED WERE MADE IN ACCORDANCE WITH THE 2021 MINIMUM STANDARD DETAIL REQUIREMENTS FOR ALTA/NSPS LAND TITLE SURVEYS, JOINTLY ESTABLISHED AND ADOPTED BY ALTA AND NSPS, AND INCLUDES ITEMS 1, 2, 3, 4, 6a, 7a, 7b1, 7c, 8, 9, 11, 13, 14, 16, 17 & 19 OF TABLE A THEREOF. THE FIELD WORK WAS COMPLETED ON MARCH 22, 2021.

# FLOOD INFORMATION

FND 5/8" CAPPED IR "WINDROSE"



PANEL 1010L FLOOD INSURANCE RATE MAP HARRIS COUNTY, TEXAS AND INCORPORATED AREAS ╟┞╟┹╚ **PANEL 1010 OF 1150** , **14**, []] Notice to User: The Map Number shown below should be used when placing map orders; the Community Number shown above should be used on insurance applications for the subject MAP NUMBER 48201C1010L MAP REVISED: **JUNE 18, 2007** Federal Emergency Management Agency

# ●PP - POWER POLE

COUNTY OF HARRIS H.C.C.F. NO. G706207

BOLLARD HANDICAP ●PP/T — POWER POLE W/TRANSFORMER - GAS METER ●PP/LT - POWER POLE W/LIGHT GAS VALVE ●PP/CT - POWER POLE W/CONDUIT

 FIRE HYDRANT ●MP - METER POLE WATER METER ●SP — SERVICE POLE WATER VALVE GA← - GUY ANCHOR IRRIGATION CONTROL VALVE ----P--- - OVERHEAD POWER LINE GRATE INLET GRATE INLET ——t—— – WROUGHT IRON FENCE

MANHOLE CLEANOUT TELEPHONE PEDESTAL ELECTRIC BOX TRAFFIC SIGNAL BOX - LIGHT POLE - TRAFFIC LIGHT POLE GROUND/SPOT LIGHT

"WINDROSE"

\_\_\_\_\_\_ \_ \_ WOOD FENCE ●GP - GATE POST PER PLANS APPROX. - APPROXIMATE ——^— − HIGHBANK d − SIGN dPLM - PIPELINE MARKER

#### **LEGEND** \* SOME OF THESE ELEMENTS MAY NOT BE USED ON THIS SURVEY UNDERGROUND CABLE SIGN CATHODIC TEST LEAD MONITORING WELL

PIN FLAG/PAINT MARK TC - TOP OF CURB G – GUTTER TOP OF GRATE FLOW LINE HIGHBANK SAN - SANITARY SEWER - STORM SEWER CMP - CORRUGATED METAL PIPE

CPP - CORRUGATED PLASTIC PIPE - REINFORCED CONCRETE PIPE TELEPHONE - SOUTHWESTERN BELL TELEPHONE CO. WTR - WATER UG - UNDERGROUND

DATE

F.C. - FILM CODE B.L. - BUILDING LINE U.E. - UTILITY EASEMENT TREE/SHRUB

FND - FOUND

IRON PIPE

PAGE

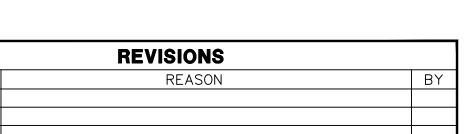
R.O.W. - RIGHT-OF-WAY


SQ. FT. - SQUARE FEET

H.C.C.F. - HARRIS COUNTY CLERK FILE

H.C.D.R. - HARRIS COUNTY DEED RECORDS


- HARRIS COUNTY MAP RECORDS





DRAWN BY:

CG





WINDROSE 11111 RICHMOND AVE, STE 150 | HOUSTON, TX 77082 | 713.458.2281

FIRM REGISTRATION NO. 10108800 | WINDROSESERVICES.COM

ALTA/NSPS LAND TITLE SURVEY OF 11.250 ACRES / 490,034 SQ. FT. SITUATED IN THE DAVID WHITE SURVEY ABSTRACT NO. 881 CITY OF PEARLAND

Copyright 🕲 windrose land services this document is copyrighted and is an instrument of service fof HE SPECIFIC PROJECT OR TRANSACTION FOR WHICH IT WAS PREPARED. REUSE, COPYING OR MODIFICATION OF THIS DOCUMENT WHETHER IN HARD COPY OR ELECTRONIC FORMAT OTHER THAN FOR THE SPECIFIC PURPOSE INTENDED, WITHOUT WRITTEN PERMISSION FROM WINDROSE LAND SERVICES IS A VIOLATION OF FEDERAL COPYRIGHT LAW. FIELDED BY: CHECKED BY: DG JOB NO. 54839-11.250ad

SHEET NO. 1 OF 1

DATE: MARCH 2021

HARRIS COUNTY, TEXAS