# Del Prado Place

24722 Del Prado Ave., Dana Point, CA



#### **Property Highlights**

Del Prado Place

- New mixed-use development plans for 18 condominiums above 4,723 SF of commercial retail
- Restaurant & Retail available
- 22 Exclusive Retail Parking stalls
- Completion is set for 2nd quarter 2025


#### **Area Highlights**

DANA POINT

Located in southern Orange County, California, Dana Point is approximately half way between Los Angeles and San Diego, and is bordered by the cities of Laguna Niguel and Laguna Beach to the north, San Juan Capistrano to the east, and San Clemente to the south.

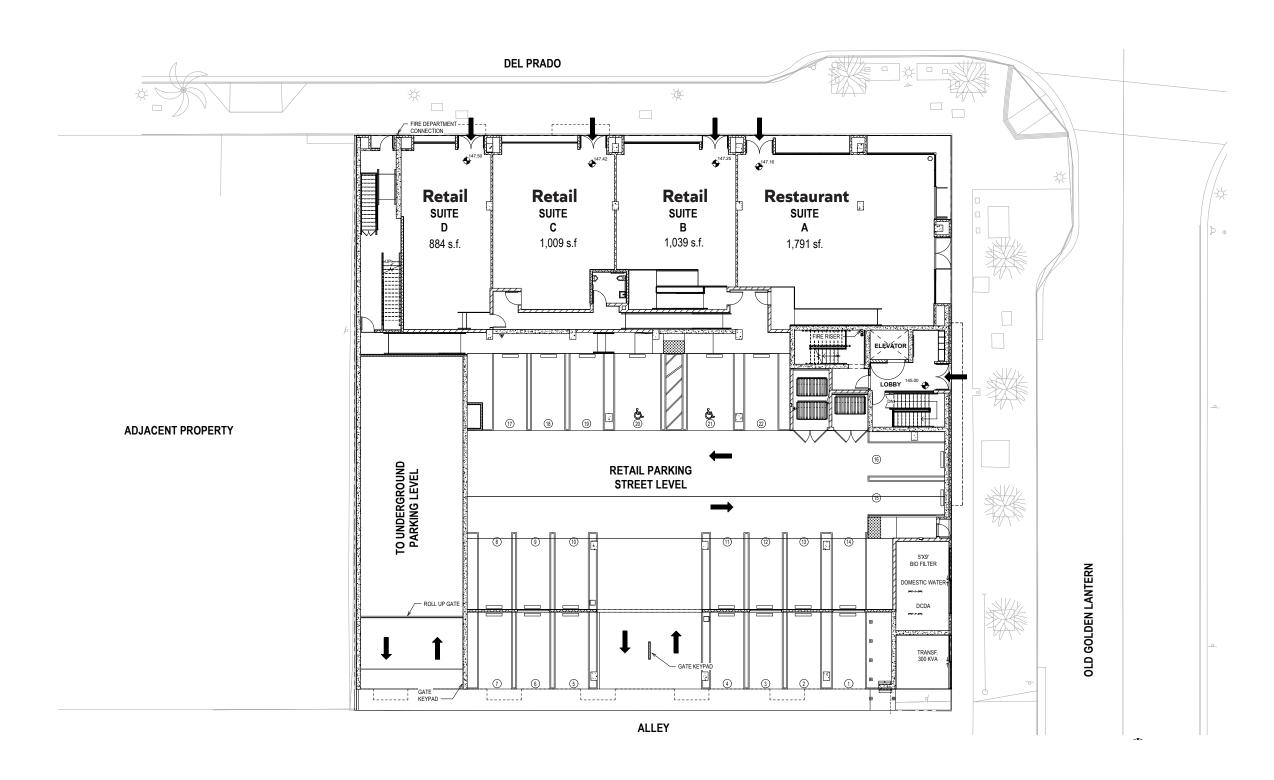
Dana Point is where the Pacific Coast Highway and Interstate-5 intersect. Interstate-5 is the most popular route to travel between San Diego and Los Angeles and the Pacific Coast Highway leads to popular Southern California beach cities.

Off shore, Dana Point Harbor acts as one of the main ports to and from Catalina Island.



# Del Prado Place

24722 Del Prado Ave., Dana Point, CA









GOLF COURSES



DANA POINT LANTERN
DISTRICT FILLED WITH
BOUTIQUE SHOPPING
WITH SCENIC DINING





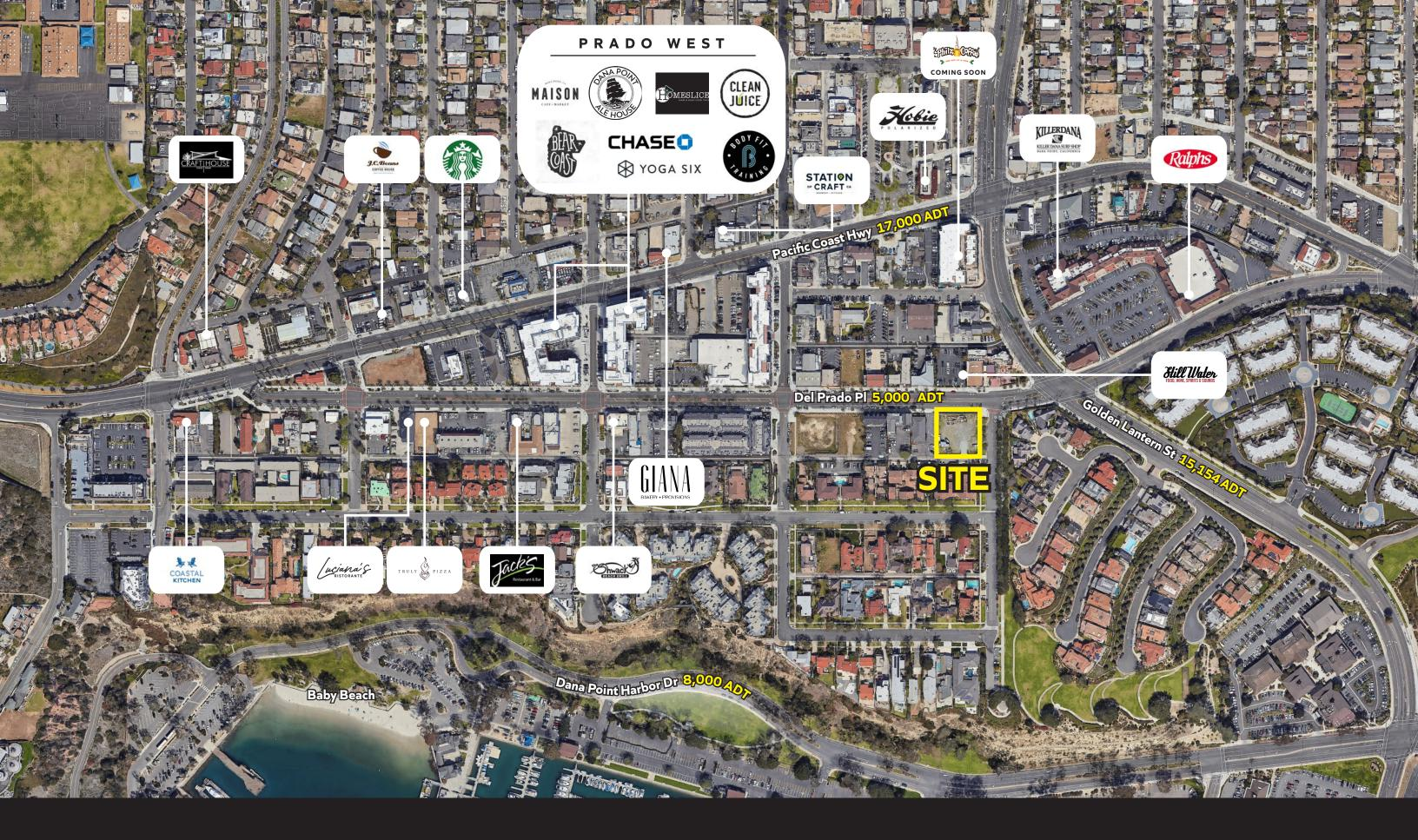


CONCERTS ON THE BEACH





OCEAN INSTITUTE



### Demographics

#### EXPANDED DEMOGRAPHIC PROFILE

Population	1 Mile	3 Miles	5 Miles
Estimated Population	12,935	59,532	133,662
Forecasted Population (2029)	13,004	59,864	133,118
Daytime Demos			
Total Daytime Population	14,407	57,896	122,621
<b>Median HH Income</b> Estimated Median Household Income	\$115,273	\$128,140	\$134,186
Median Disposable Income	\$97,185	\$105,008	\$107,972
Avg HH Income			
Estimated Avg Household Income	\$164,741	\$182,438	\$190,087
Avg Disposable Income	\$111,609	\$120,047	\$124,239
A g e			
Median Age	49.7	50.1	48.1



# Del Prado Place

24722 Del Prado Ave., Dana Point, CA

## RETAIL INSITE

Chris Hodgman | 949.284.0223 | chodgman@retailinsite.net

Connor Stevens | 949.490.1411 | cstevens@retailinsite.net

Mark Moser | 858.788.9448 | markmoser@retailinsite.net