CALL TO OFFERS WED., DEC. 4, 2024

FOR SALE

±7,182 SF hangar with offices ±1,440 SF of tie-down space All on 40 year land lease

\$2,700,000

900 AIRPORT RD - SANTA YNEZ CA - 93460

The Santa Ynez Airport, situated in the heart of California's scenic wine country, is known for its exceptional facilities and vibrant aviation community. Among these, Hangar G-7 stands out as the largest hangar available at the airport offering extensive space for a variety of aircraft needs. Uniquely, it includes a large outdoor pad, conference room, offices and storage. This is a rare opportunity, as hangars of this size are seldom available on the open market. The hangar will be delivered vacant at the close of escrow, allowing the new owner to immediately take advantage of this premium aviation asset.

STEVE GOLIS 805.879.9606

sgolis@radiusgroup.com

ROBERT RAUCHHAUS 805.705.8512

*rrauchhaus@radiusgroup.com*CA LIC. 01891927



±7,182 SF hangar on 40 year land lease Includes ±1,440 SF of exterior tie-down space

Offering Specifics

Sale Price \$2,700,000

Building Size ±7,182 SF Hangar Structure Footprint

> ±5,679 SF Open Hangar Floor Space ±2,144 SF Offices/Conference Rm/Storage*

*See Floor Plan on Page 5

Outdoor Pad ±1,440 SF Tie-Down Space

Lease Terms Expires 12/31/2064

Rent: \$5,980.22/Year

Base Rent to be revaluated every five years

APN 141-440-002

Floors 2


HVAC Window units

Sprinklers Yes

Restrooms 1 full bathroom w/ shower

Year Built 1986

Sale subject to approval of Airport Authority



scale are very rare. With its generous size, strategic location and the added pad for additional functionality, Hangar G-7 presents a prime opportunity for an aviation enthusiast or private aircraft owner seeking a long-term base in one of California's most beautiful regions. Don't miss this chance to secure a valuable piece of the limited inventory at this prestigious airfield.

Buyer to perform the proper due diligence regarding the following items:

- Usage for the hangar, which is primarily to be for aviation purposes
- Suitability of hangar for various aircraft types
- Santa Ynez Airport Rules and Regulations
- Federal Aviation Administration Rules & Regulations > See Federal Register/ Volume 81, No. 115

The information provided here has been obtained from the owner of the property or from other sources deemed reliable. We have no reason to doubt its accuracy, but we do not guarantee it.


RADIUS COMMERCIAL REAL ESTATE · 226 E DE LA GUERRA ST STE 100 · SANTA BARBARA CA 93101 · 805.965.5500

STEVE GOLIS 805.879.9606 sgolis@radiusgroup.com CA LIC. 00772218

ROBERT RAUCHHAUS 805.705.8512 rrauchhaus@radiusgroup.com CALIC 01891927



±7,182 SF hangar on 40 year land lease Includes ±1,440 SF of exterior tie-down space









Property Specs

- Open Hangar Floor Space: 70 ft. wide x 82 ft. long x 24 ft. hangar height
- ±2,144 SF that can be used for office space, conference rooms and storage
- Hangar Door: 62 ft. wide x 19'7" high
- Roll-up Door: 12 ft. x 12 ft. (This is a drive-in entrance for an owner's vehicle)
- Full fire sprinkler system, smoke detectors and fire pull stations
- Window mounted air conditioning units on upper floor
- Full bathroom with shower on ground floor
- Laundry hookups
- Built-in storage cabinets

The information provided here has been obtained from the owner of the property or from other sources deemed reliable. We have no reason to doubt its accuracy, but we do not guarantee it.

RADIUS COMMERCIAL REAL ESTATE · 226 E DE LA GUERRA ST STE 100 · SANTA BARBARA CA 93101 · 805.965.5500

STEVE GOLIS 805.879.9606 sgolis@radiusgroup.com ROBERT RAUCHHAUS 805.705.8512 rrauchhaus@radiusgroup.com

±7,182 SF hangar on 40 year land lease Includes ±1,440 SF of exterior tie-down space

Santa Ynez Valley Airport Specs

Elevation 674.3 ft. / 205.5 m (surveyed)

Variation 14E (2000)

From City 1 mile SE of SANTA YNEZ, CA

Time Zone UTC -7 (UTC -8 during Standard Time)

Communications CTAF: 122.8 UNICOM: 122.8

WX AWOS at IZA: 118.075 (805) 686-5325

WX ASOS at SBA: (16 nm SE): 132.65 (805-967-0283)

WX AWOS-3 at LPC: (20 nm W): 133.875

(805-735-3075)

Runway Info Runway edge lights: medium intensity

Surface: asphalt, in good condition Dimensions: 2804 x 75 ft. / 855 x 23m

RUNWAY 8

RUNWAY 26

Traffic Pattern Right Left

Runway Heading 084 Magnetic, 098 true 264 Magnetic, 278 true

Markings Nonprecision Instrument Basic

Markings Conditions Excellent Excellent

Latitude 34-6.525N36-2 34-36-22.554N

Longitude 120-04-48.579W 120-04-15.379W

Elevation 651.8 ft. 671.0 ft.

Threshold Crossing Height – 20 ft. AGL

Visual Glide Path Angle – 3.40 Degrees

Visual Slope Indicator – 2-box VASI on Left

The information provided here has been obtained from the owner of the property or from other sources deemed reliable. We have no reason to doubt its accuracy, but we do not guarantee it.

STEVE GOLIS 805.879.9606 sgolis@radiusgroup.com

CA LIC. 00772218

ROBERT RAUCHHAUS 805.705.8512

MIKE LOPUS
805.879.9637

rrauchhaus@radiusgroup.com mlo

mlopus@radiusgroup.com

CA LIC. 01970736



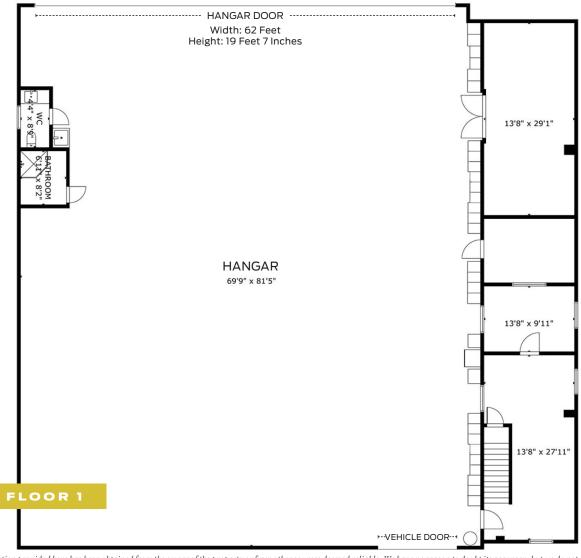


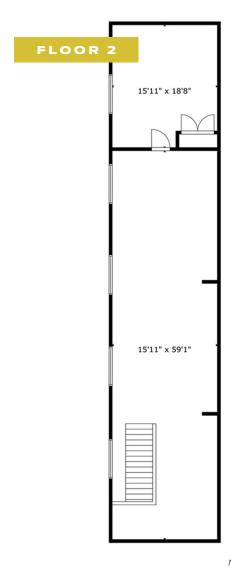




±7,182 SF hangar on 40 year land lease Includes ±1,440 SF of exterior tie-down space

Floor Plan





The information provided here has been obtained from the owner of the property or from other sources deemed reliable. We have no reason to doubt its accuracy, but we do not guarantee it.

RADIUS COMMERCIAL REAL ESTATE · 226 E DE LA GUERRA ST STE 100 · SANTA BARBARA CA 93101 · 805.965.5500

Not to scale

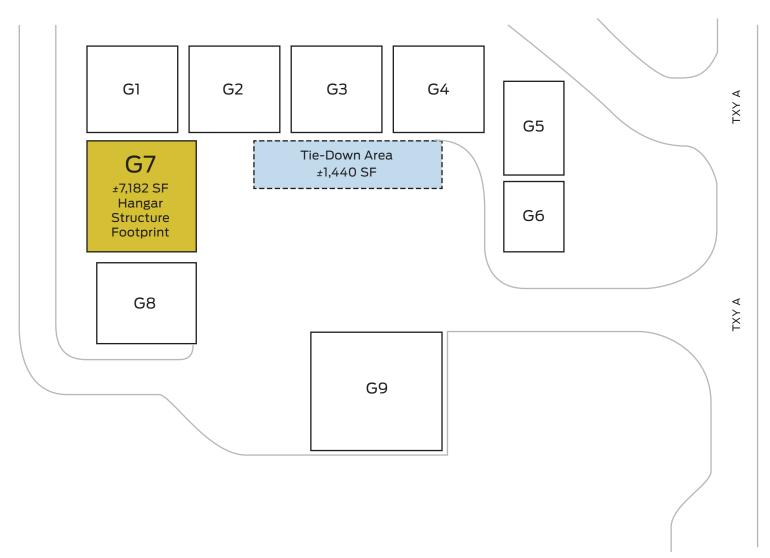
STEVE GOLIS 805.879.9606 sgolis@radiusgroup.com CA LIC. 00772218

ROBERT RAUCHHAUS 805.705.8512 rrauchhaus@radiusgroup.com



±7,182 SF hangar on 40 year land lease Includes ±1,440 SF of exterior tie-down space

Hangar G-7 Tie-Down Area



The information provided here has been obtained from the owner of the property or from other sources deemed reliable. We have no reason to doubt its accuracy, but we do not guarantee it.

RADIUS COMMERCIAL REAL ESTATE · 226 E DE LA GUERRA ST STE 100 · SANTA BARBARA CA 93101 · 805.965.5500

STEVE GOLIS 805.879.9606 sgolis@radiusgroup.com CA LIC. 00772218

ROBERT RAUCHHAUS 805.705.8512 rrauchhaus@radiusgroup.com



±7,182 SF hangar on 40 year land lease Includes ±1,440 SF of exterior tie-down space







STEVE GOLIS 805.879.9606 sgolis@radiusgroup.com

CA LIC. 00772218

ROBERT RAUCHHAUS 805.705.8512 rrauchhaus@radiusgroup.com

MIKE LOPUS 805.879.9637 mlopus@radiusgroup.com



RADIUSGROUP.COM