

LANDMARK NORTH



October 2024

Landmark Mixed-Use Development San Antonio, Texas





NORTH
SP1-030524

LANDMARK MASTER PLAN

SAN ANTONIO

TEXAS

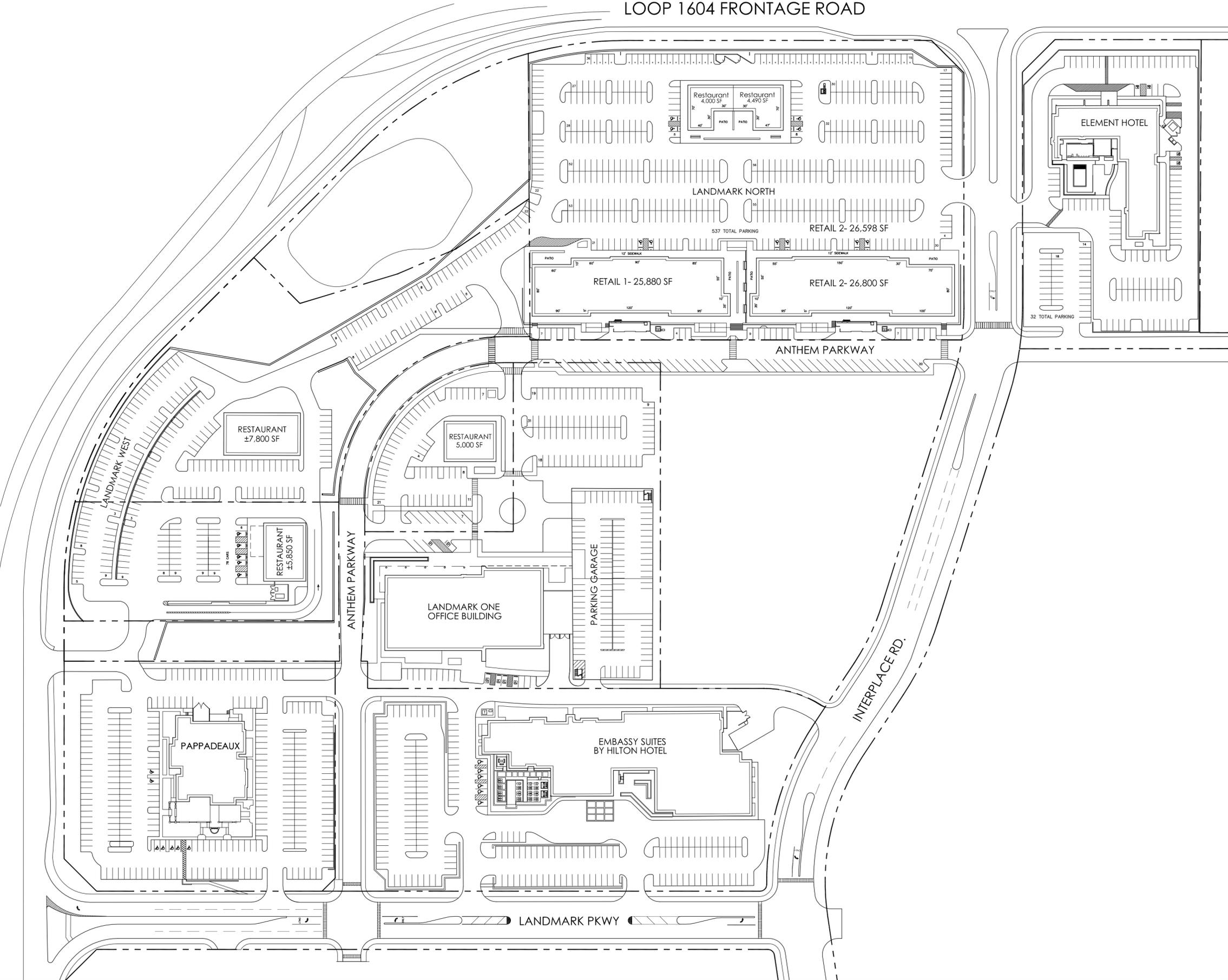
fulcrum
DEVELOPMENT

VILLA PARK
ARCHITECTURE / PLANNING / INTERIORS
PH: (210) 384-8900

NOTE: THIS CONCEPTUAL SITE PLAN IS FOR MARKETING PURPOSES ONLY, & HAS BEEN PREPARED FOR CLIENT BASED UPON PRELIMINARY AVAILABLE SITE INFORMATION. ALL DIMENSIONS, GRADES & AREAS ARE SUBJECT TO VERIFICATION BY A PROFESSIONAL CIVIL ENGINEER FOR COMPLIANCE WITH ALL NATIONAL, STATE, & LOCAL REGULATIONS. NOT FOR REGULATORY PERMITTING OR CONSTRUCTION.

LOOP 1604 FRONTAGE ROAD

INTERSTATE HIGHWAY 10

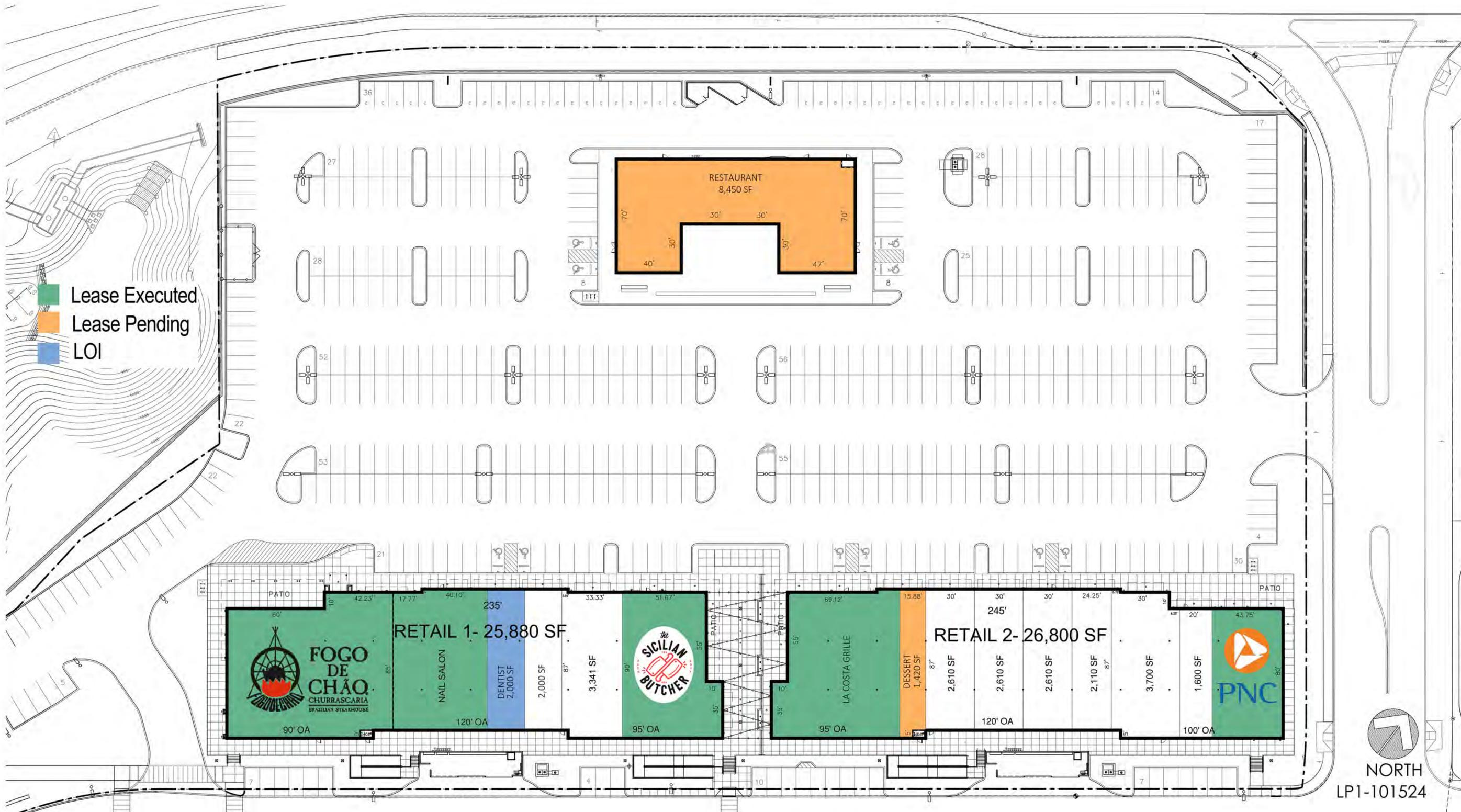
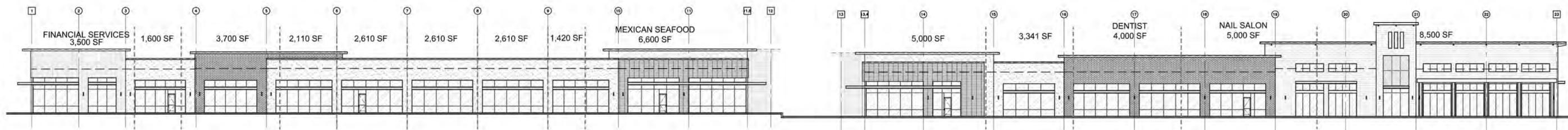


fulcrum
DEVELOPMENT

LANDMARK MASTER PLAN
SAN ANTONIO TEXAS

VILLA PARK
ARCHITECTURE/PLANNING/INTERIORS
PH: (210) 384-8900

NOTE: THIS CONCEPTUAL SITE PLAN IS FOR MARKETING PURPOSES ONLY, & HAS BEEN PREPARED FOR CLIENT BASED UPON PRELIMINARY AVAILABLE SITE INFORMATION. ALL DIMENSIONS, GRADES & AREAS ARE SUBJECT TO VERIFICATION BY A PROFESSIONAL CIVIL ENGINEER FOR COMPLIANCE WITH ALL NATIONAL, STATE, & LOCAL REGULATIONS. NOT FOR REGULATORY PERMITTING OR CONSTRUCTION.



NOTE: THIS CONCEPTUAL SITE PLAN IS FOR MARKETING PURPOSES ONLY, & HAS BEEN PREPARED FOR CLIENT BASED UPON PRELIMINARY AVAILABLE SITE INFORMATION. ALL DIMENSIONS, GRADES & AREAS ARE SUBJECT TO VERIFICATION BY A PROFESSIONAL CIVIL ENGINEER FOR COMPLIANCE WITH ALL NATIONAL, STATE, & LOCAL REGULATIONS. NOT FOR REGULATORY PERMITTING OR CONSTRUCTION.

Landmark Mixed-Use Development
San Antonio, Texas

Landmark North Conceptual Rendering



Landmark North

Landmark Mixed-Use Development
San Antonio, Texas



Landmark Mixed-Use Development
San Antonio, Texas

Landmark North Conceptual Rendering



Landmark Mixed-Use Development
San Antonio, Texas

Landmark North Conceptual Rendering



Landmark Mixed-Use Development
San Antonio, Texas

Landmark North Conceptual Rendering



Landmark Mixed-Use Development
San Antonio, Texas

Landmark North Conceptual Rendering



Landmark Mixed-Use Development
San Antonio, Texas

Landmark North Conceptual Rendering





CUASO DESIGN STUDIO IS NOT RESPONSIBLE FOR ANY MODIFICATIONS MADE TO THIS DRAWING BY OTHER PARTIES. DIMENSIONS AND AREAS ON THIS DOCUMENT ARE APPROXIMATE AND SUBJECT TO CHANGE.



CUASO DESIGN STUDIO IS NOT RESPONSIBLE FOR ANY MODIFICATIONS MADE TO THIS DRAWING BY OTHER PARTIES. DIMENSIONS AND AREAS ON THIS DOCUMENT ARE APPROXIMATE AND SUBJECT TO CHANGE.

CUASO DESIGN STUDIO



LANDMARK NORTH

Conceptual Rendering

4

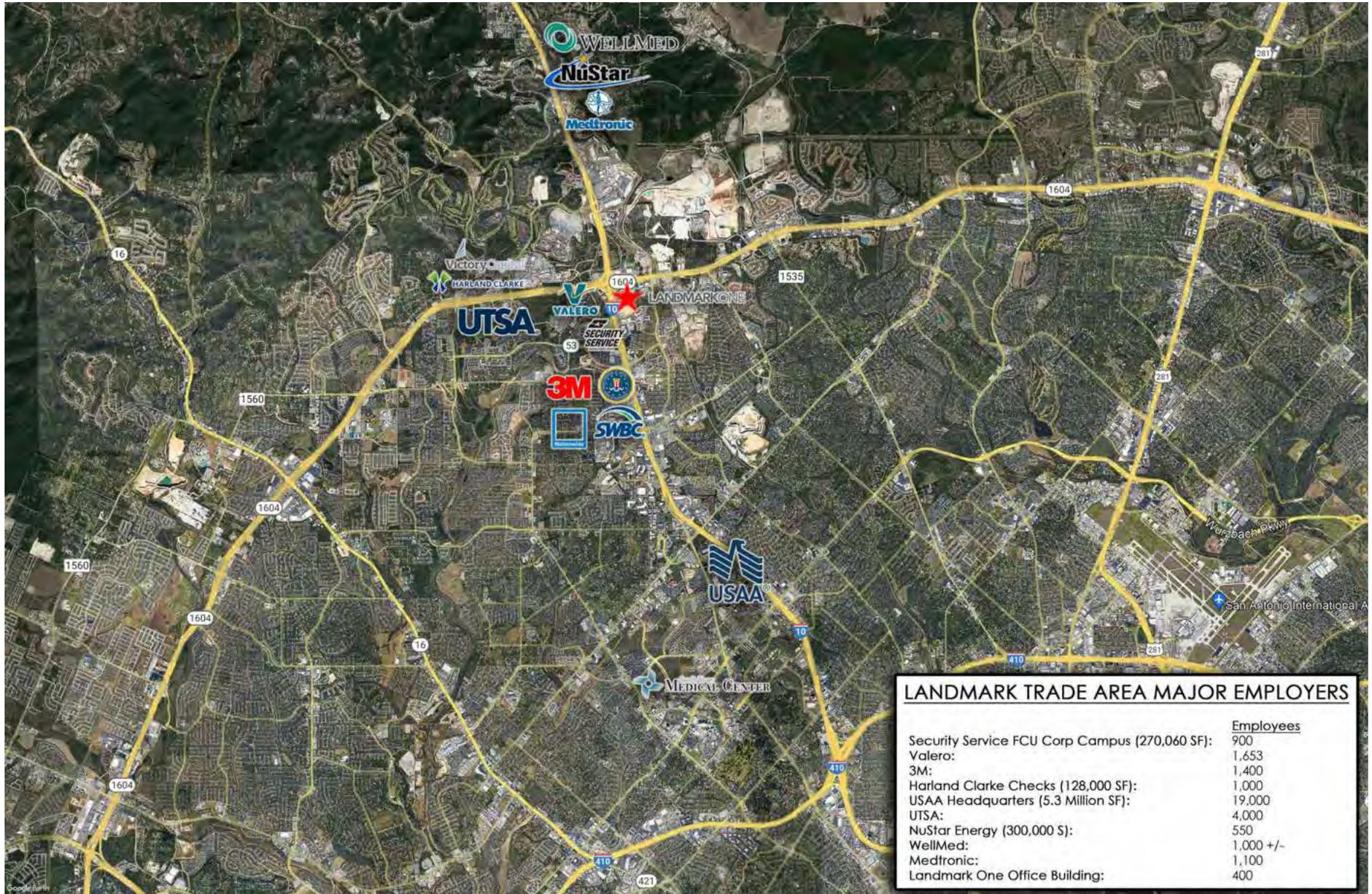
01.27.2022

Landmark Mixed-Use Development
San Antonio, Texas

Landmark North Conceptual Rendering

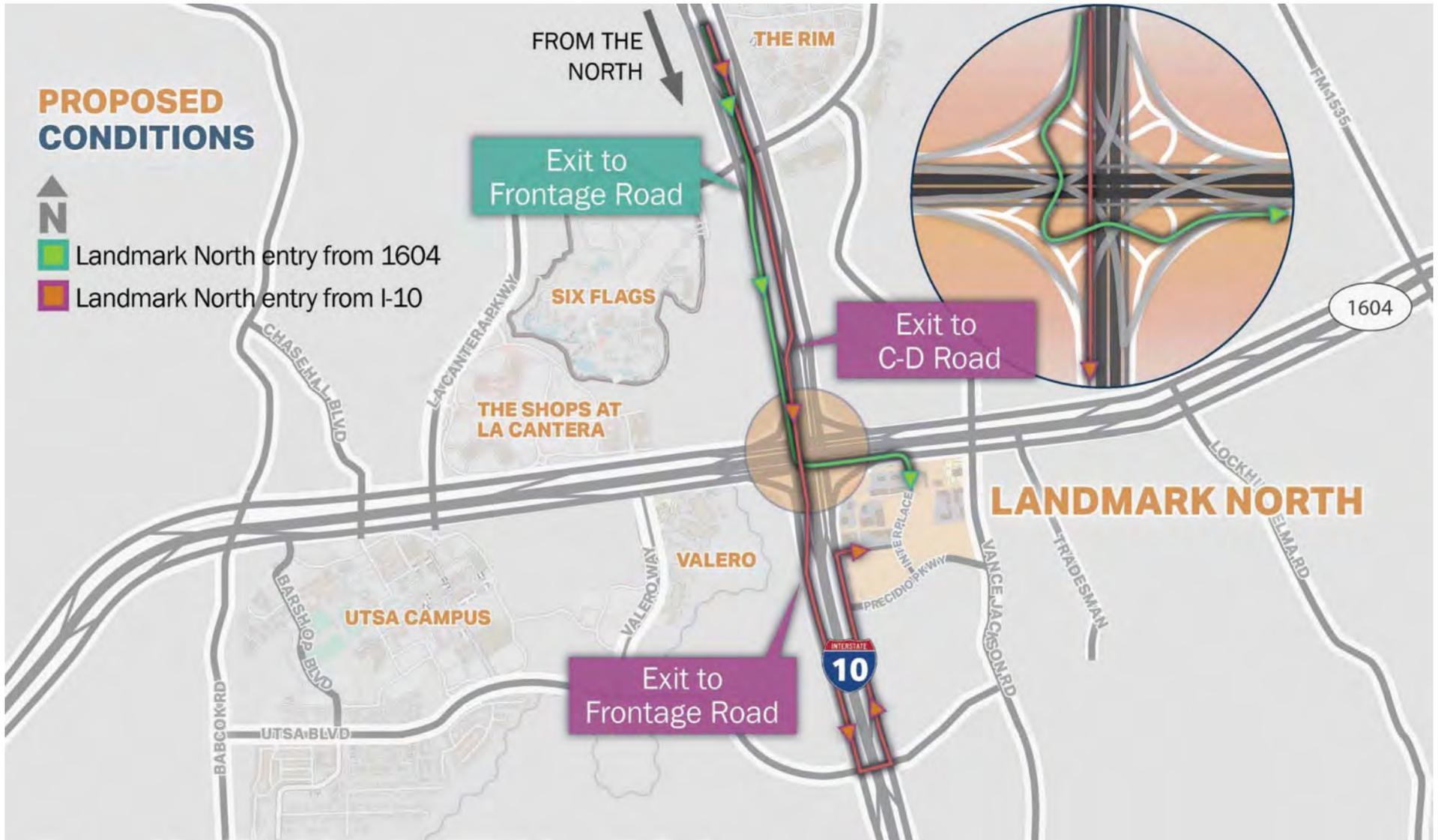


Landmark Mixed-Use Development San Antonio, Texas



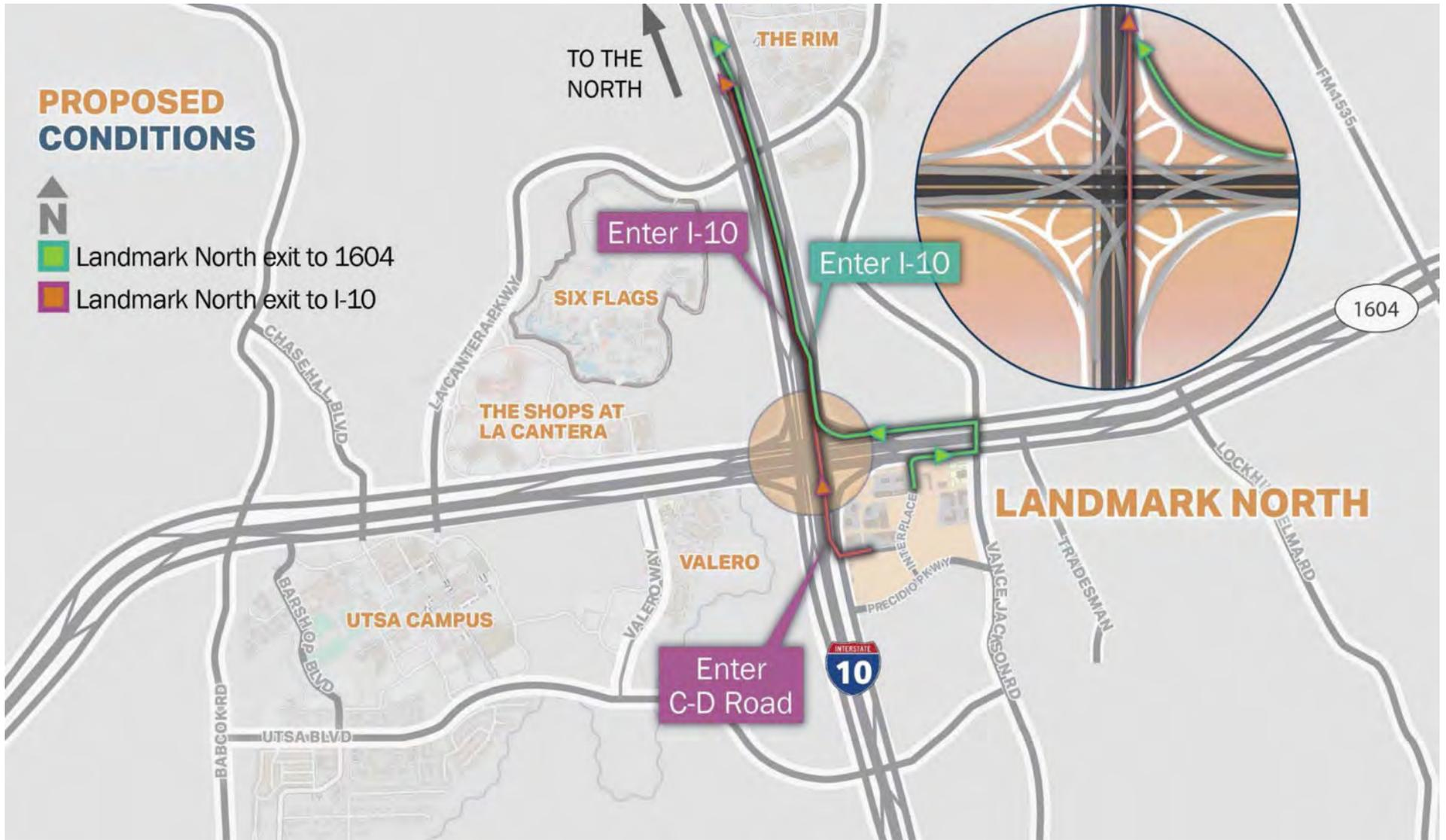
Landmark Mixed-Use Development San Antonio, Texas

Routes to Landmark - Entering from North



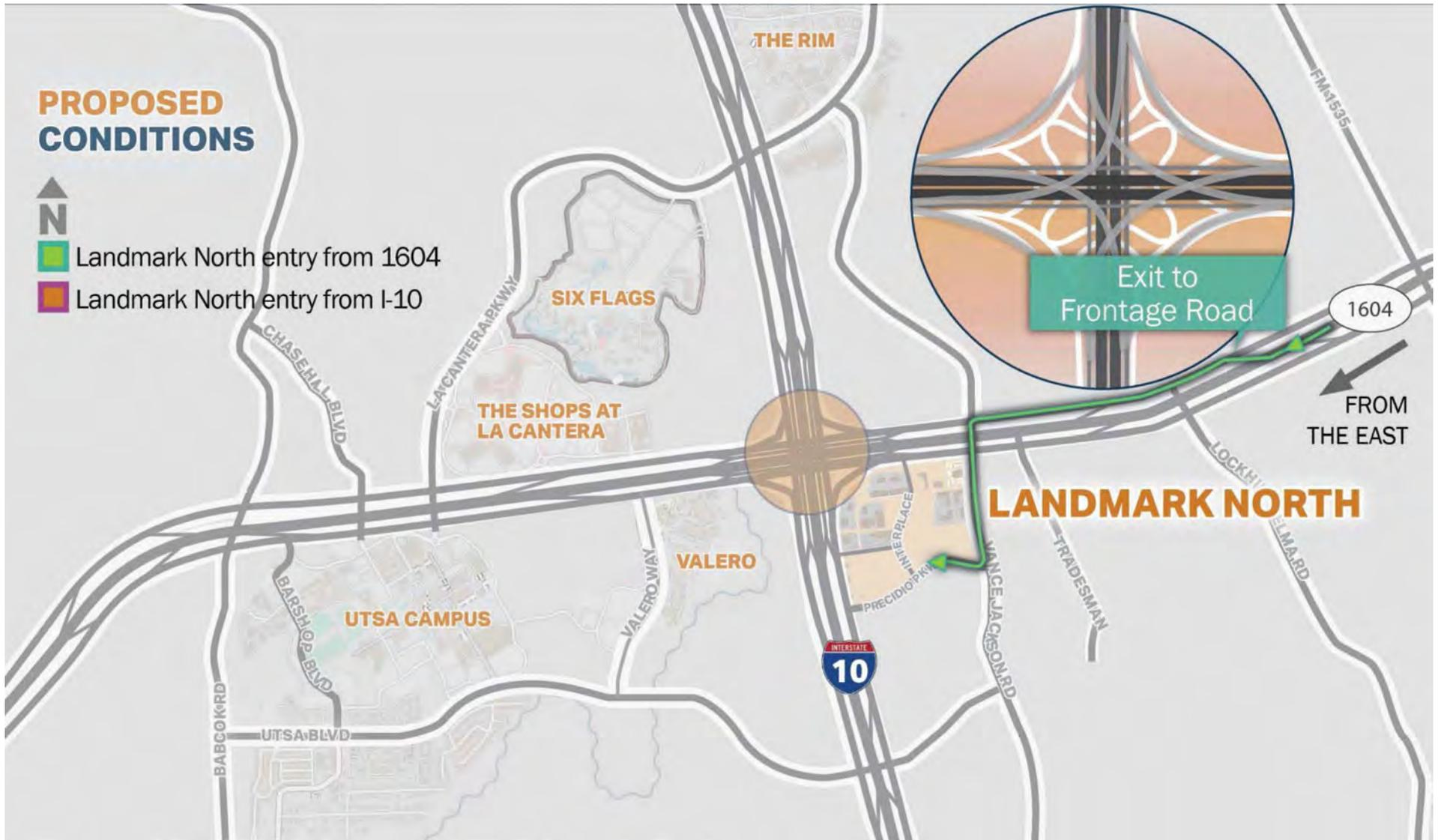
Landmark Mixed-Use Development
San Antonio, Texas

Routes from Landmark - Exiting to North



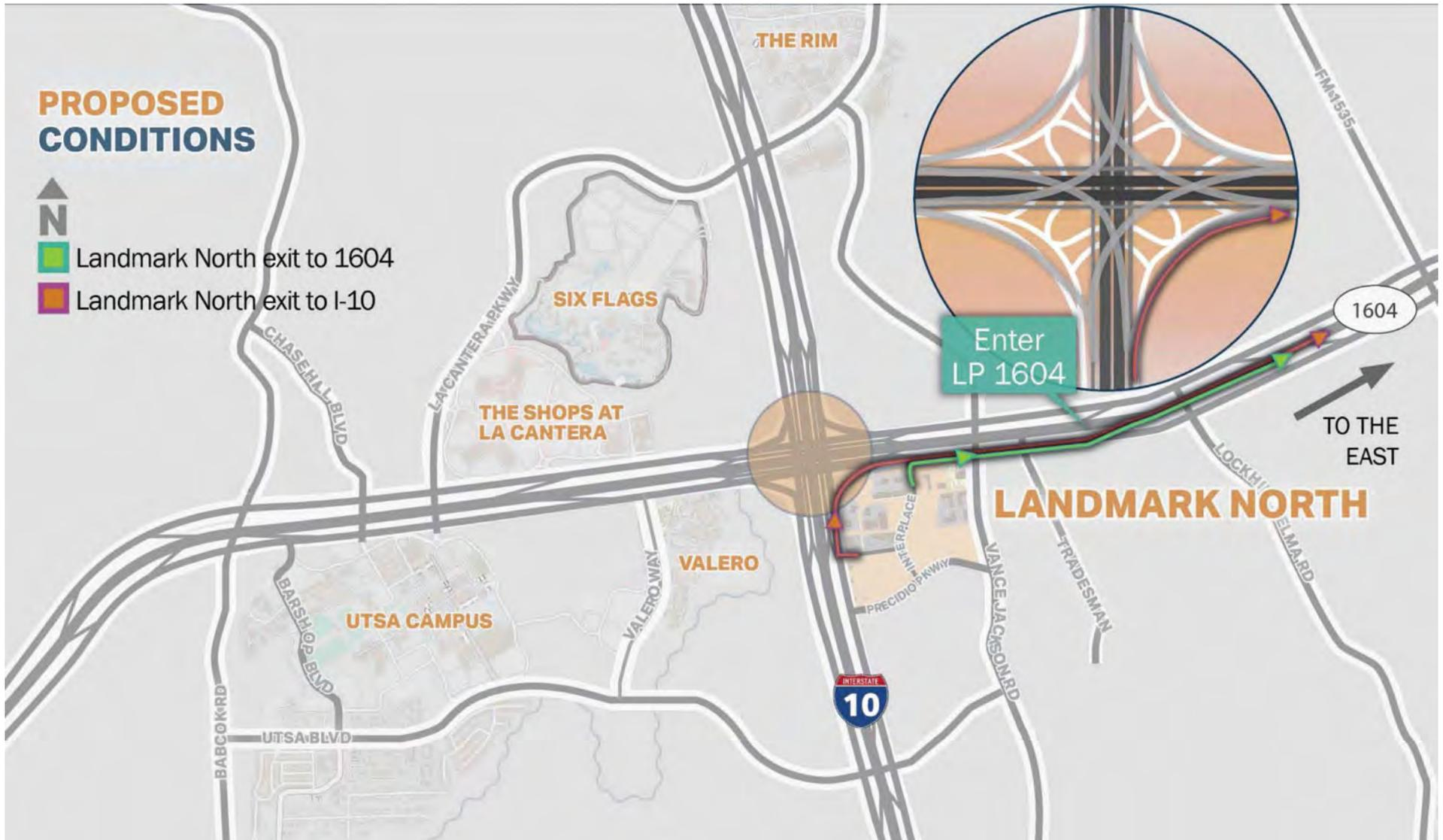
Landmark Mixed-Use Development San Antonio, Texas

Routes to Landmark - Entering from East



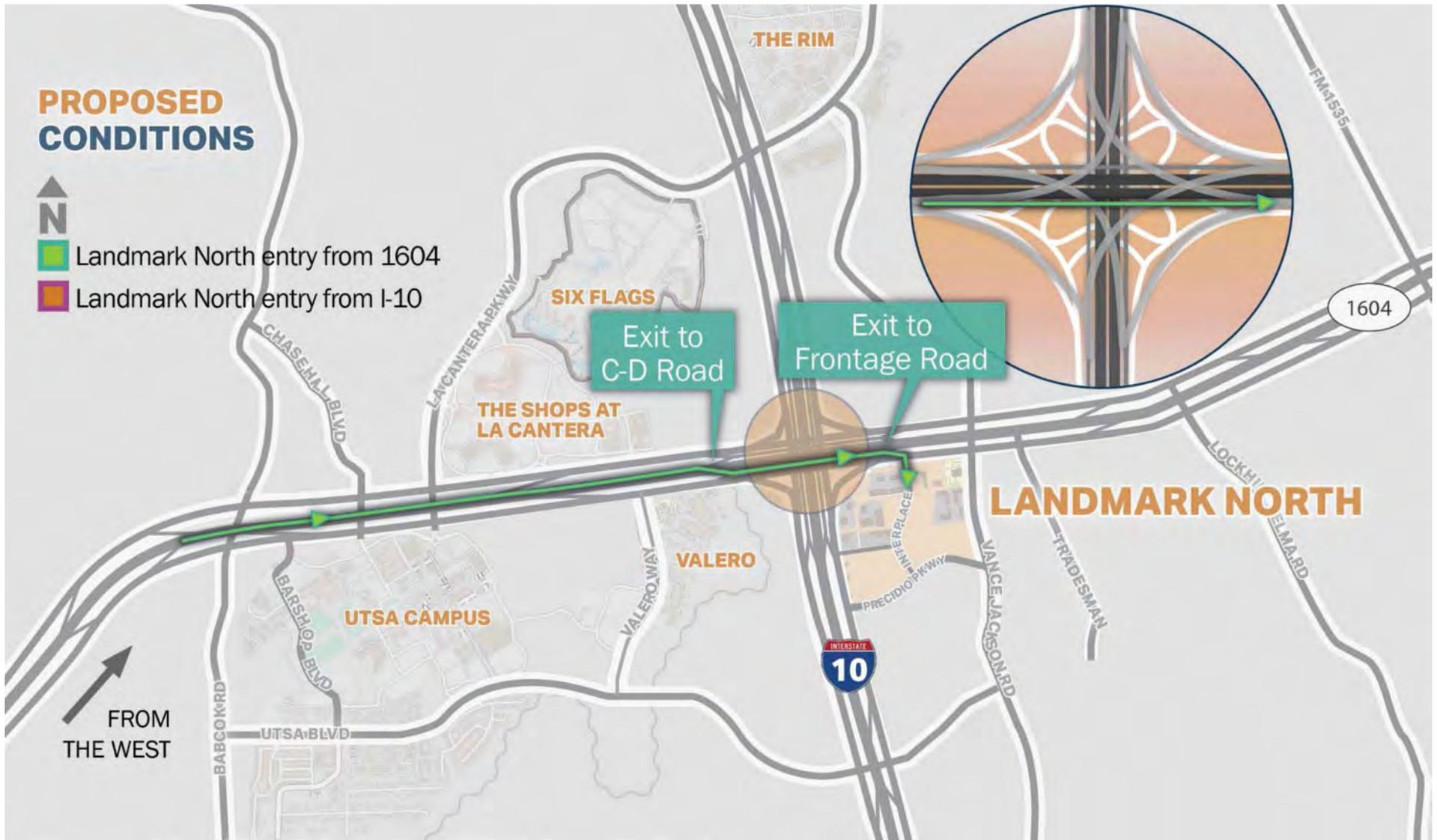
Landmark Mixed-Use Development
San Antonio, Texas

Routes from Landmark - Exiting to East



Landmark Mixed-Use Development San Antonio, Texas

Routes to Landmark - Entering from West



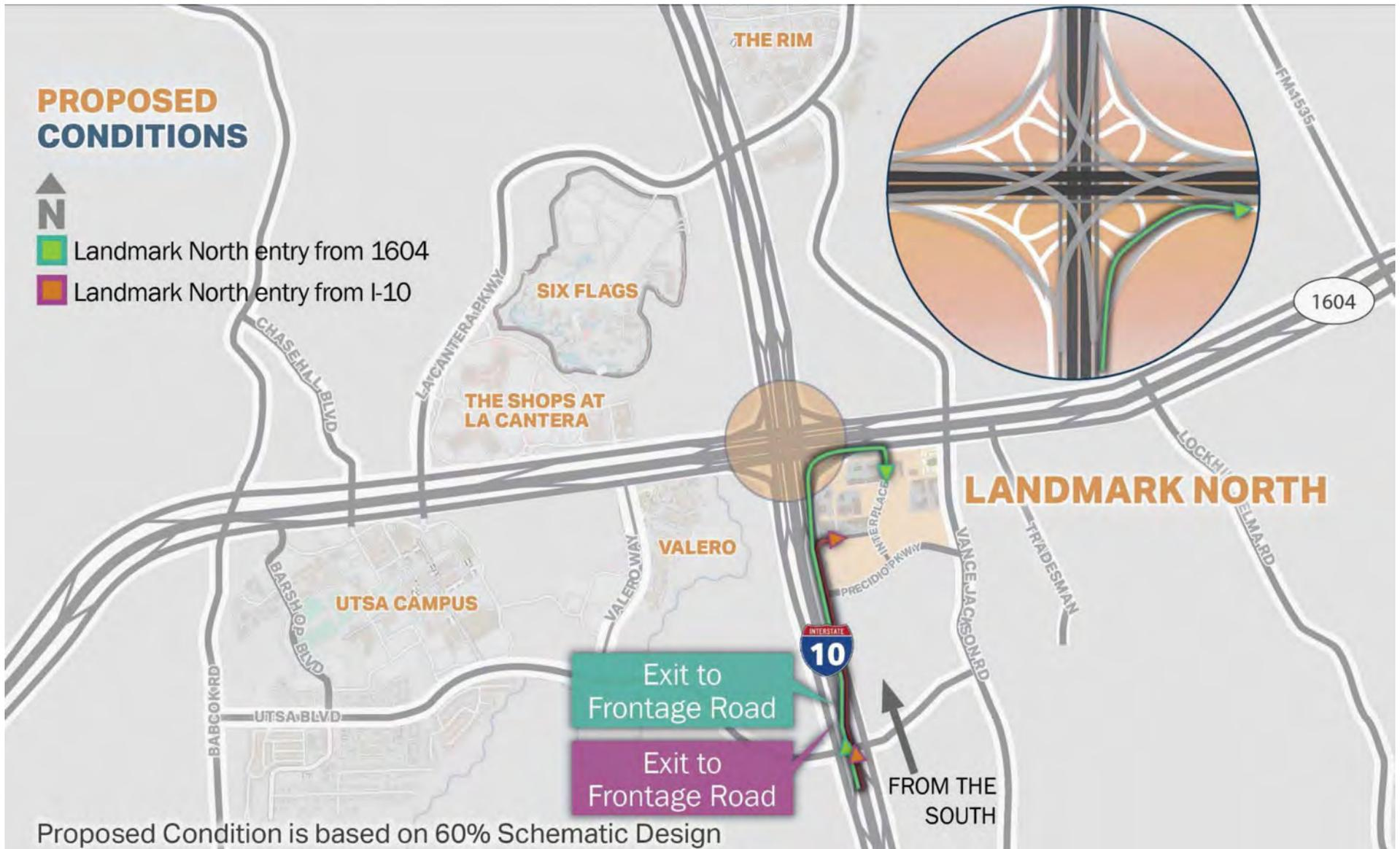
Landmark Mixed-Use Development San Antonio, Texas

Routes from Landmark - Exiting to West



Landmark Mixed-Use Development San Antonio, Texas

Routes to Landmark - Entering from South



Landmark Mixed-Use Development
San Antonio, Texas

Routes from Landmark - Exiting to South

