A ROME

ABOUT 200 MONTICIELLO AVE

200 Monticello is a new development, mixed use building of 38-unit residential rentals and 3 storefronts, gym and a rooftop lounge.

12 ft ceilings allowed uses are recreation usage, pickleball, badminton, gyms, dance studios, retail, restaurant, medical, office and more.

The 200 Monticello Ave building has great visibility, heavy foot traffic and sits steps from the McGinley Square. Hundreds of new residential units constructed in the immediate area.



Jersey City, NJ Commercial

SPACE TYPE

STOREFRONTS

Three

PRICE

\$30 per sqft

ABOUT THE SPACE

• Space: 1st floor, 2,331sqft

• Terms: negotiable

• Rental Rate: \$30/sqft

• Space Use: Flex

• Lease rate does not include utilities, property • Condition: New, Year Built: 2024 expenses or building services

- Central Air and Heating
- Available: January 1, 2025
- Zone 1: Historic Neighborhood Mixed-Use Zone of the Jackson Hill Redevelopment Plan



OPTIONS

Available Units breakdown:

- can be delivered as 1 open space (2,331 sq ft)
- can be divided into 2 open spaces
- can be divided into 3 open spaces

COMMERCIAL SPACE:

CONTACT INFORMATION

AGENTS

Natalia Rawska Kevin Oliveira

PHONE

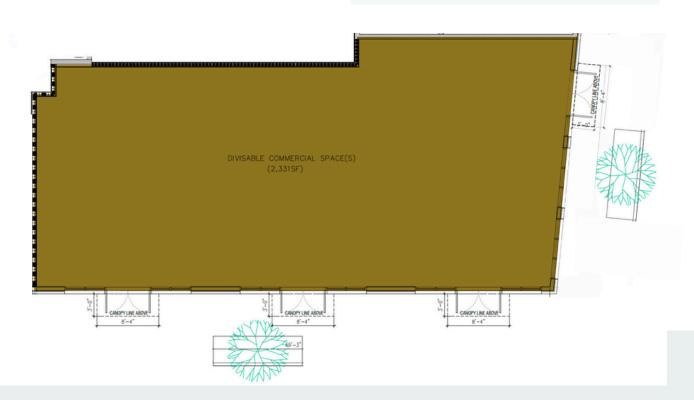
631-377-2756 973-868-1704

EMAIL

natalia.r@serhant.com kevinoliveira@serhant.com

BROKERAGE

Serhant



200 Monticello Ave

- Fersey City

Transportation

TRANSIT/SUBWAY:

- Journal Square Path: 10min drive, 1.4miles
- Grove Street Path: 10min drive, 1.8miles
- Newport Station Lightrail: 15min drive, 2.6miles
- Jersey Avenue Lightrail: 8 min drive, 1.5miles

COMMUTER RAIL:

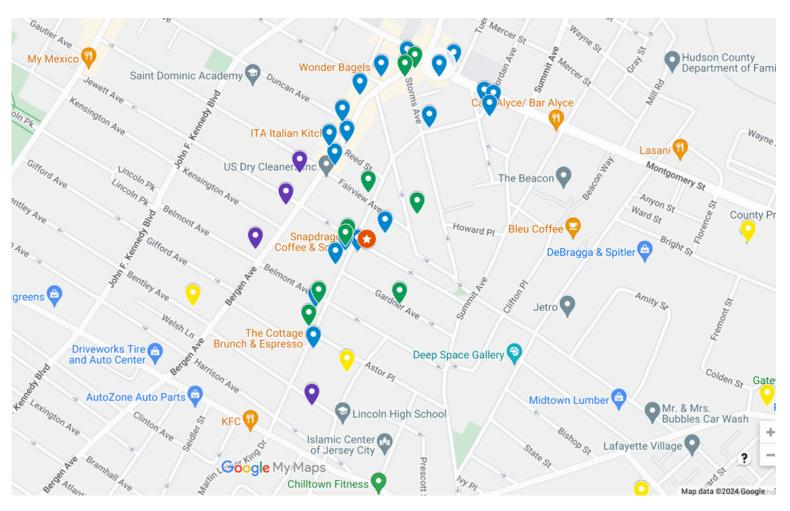
- Hoboken Terminal: 19min drive, 3.6miles
- Secaucus Junction: 22min drive, 4.7miles
- New York Penn Station: 30min drive, 7.9miles
- Grand Central Terminal: 40min drive, 7.3miles

AIRPORT:

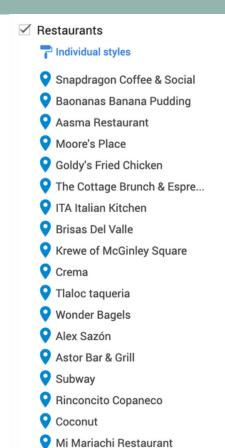
- Newark Liberty International: 18min drive, 8.5miles
- LaGuardia: 50min drive, 16miles

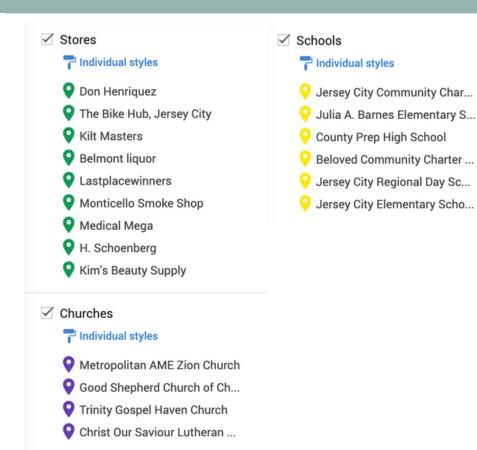


Neighborhood Map



DETAILS





Population

POPULATION	0.25 MILES	0.5 MILES	1 MILE
Total Population	6,704	25,302	77,313
Average Age	34.3	35.4	35.5
Average Age (Male)	35.0	35.3	34.8
Average Age (Female)	34.3	36.1	36.2
HOUSEHOLDS & INCOME	0.25 MILES	0.5 MILES	1 MILE
Total Households	3,374	11,573	33,583
# of Persons per HH	2.0	2.2	2.3
Average HH Income	\$63,944	\$69,308	\$80,917
Average House Value	\$242,107	\$321,666	\$375,574

77,815 PEOPLE WITHIN 1 MILE

\$80,870 AVERAGE INCOME PER HOUSEHOLD

Space

MAY 2024: CONSTRUCTION PROGRESS







OCTOBER 2024: CONSTRUCTION PROGRESS







RENDERINGS:







ThankYou

AGENTS

Natalia Rawska & Kevin Oliveira

PHONE

631-377-2756, 973-868-1704

EMAIL

natalia.r@serhant.com, kevinoliveira@serhant.com

BROKERAGE

SERHANT.

