



2993 Victory Drive

2993 Victory Drive Columbus, Georgia 31901

Property Overview

Zoned LMI (Light Manufacturing/ Industrial) suitable for warehousing, distribution, trucking and light manufacturing.

Property is located at the intersection of Victory Dr. and 30th Avenue, approximately two blocks north of the intersection of Victory Dr. and North Lumpkin Rd. and less than one mile north of the new Victory Dr. Walmart and less than 2 miles from the Main Gate at Fort Benning.

Offering Summary

 Sale Price:
 \$350,000

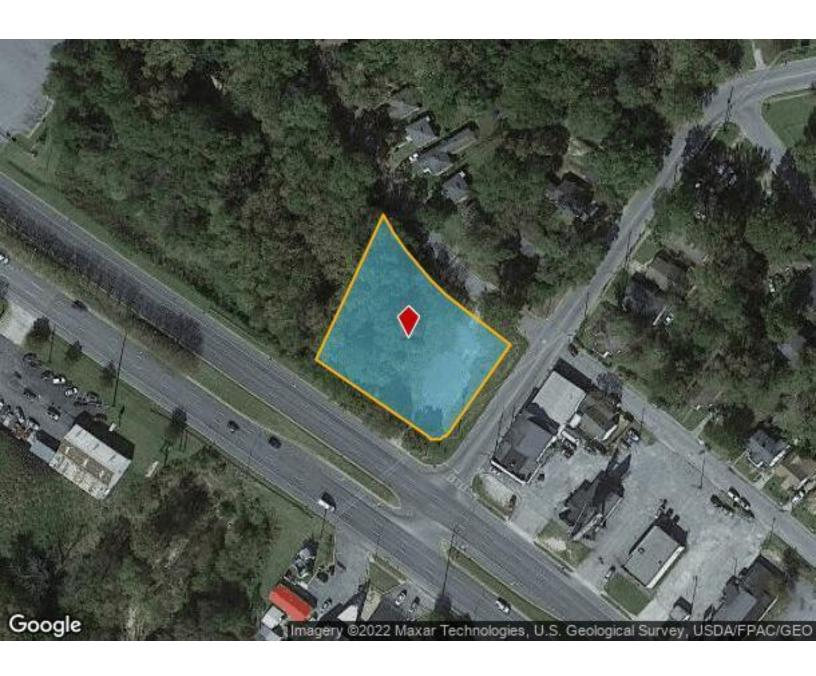
 Lot Size:
 1.122 Acres

For More Information

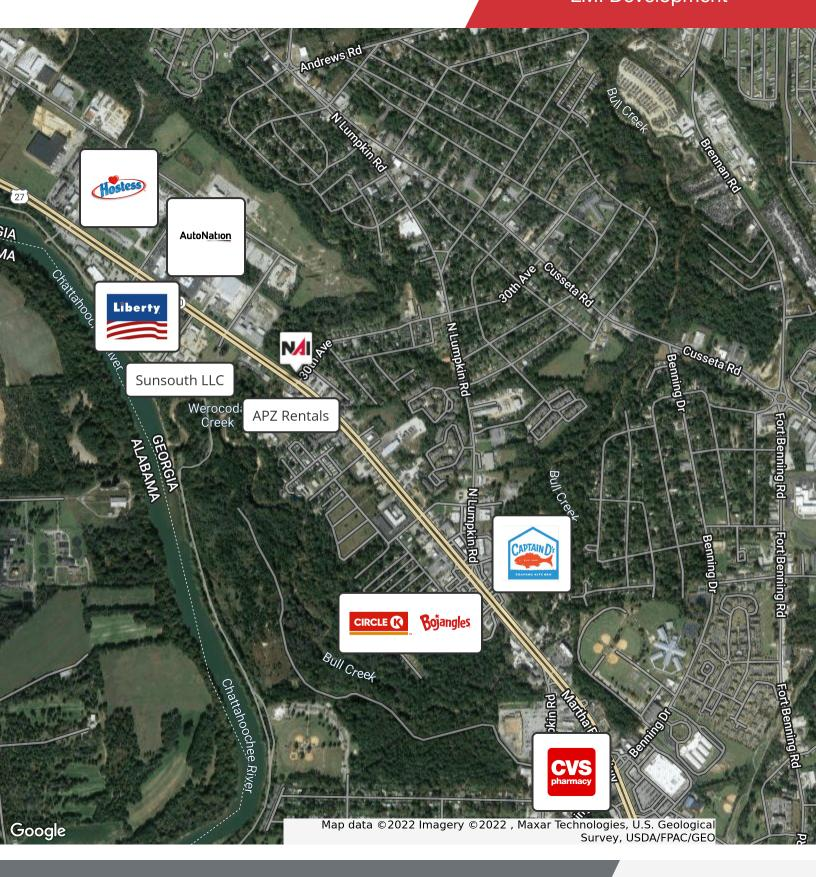
Lakshmi Karthik

Commercial Advisor
O: 706 660 5418 | C: 706 332 0031 | Karthik@g2cre.com

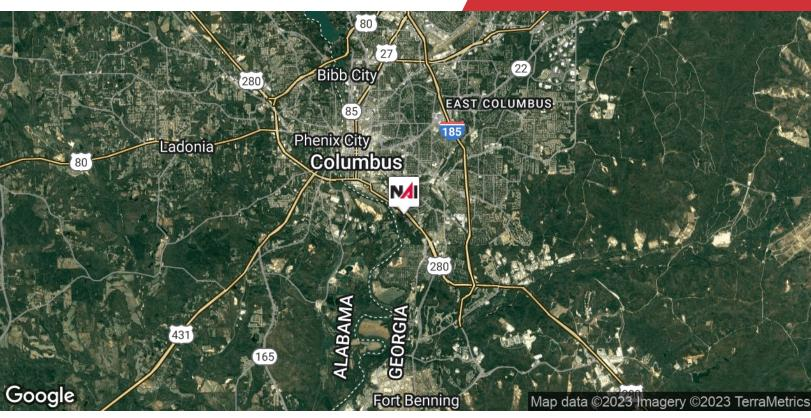


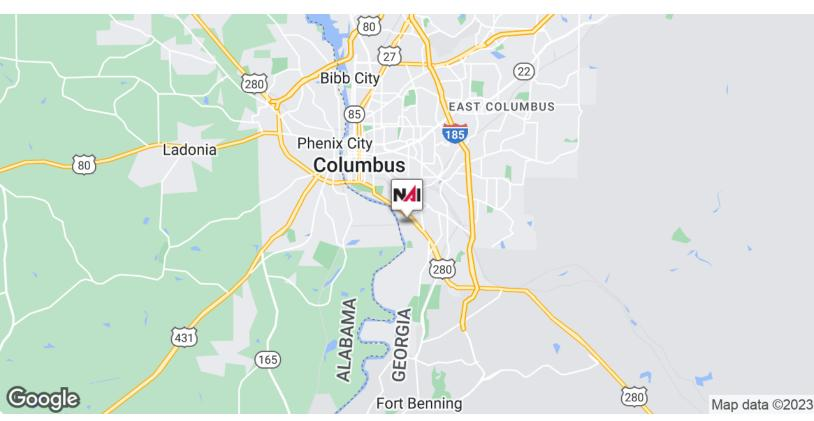




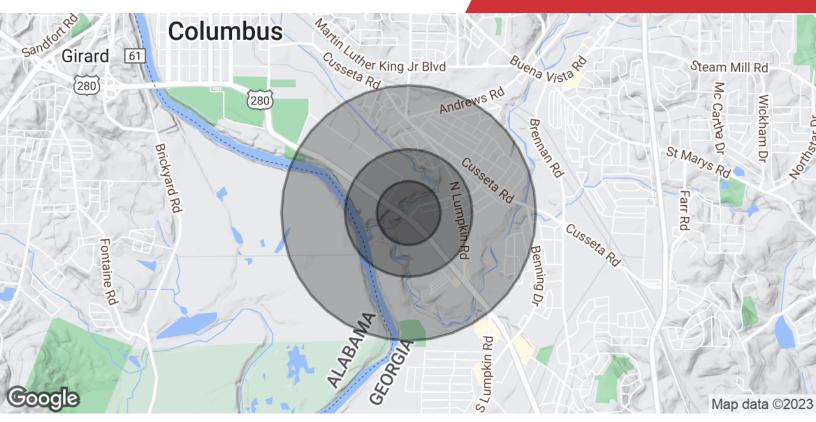












Population	0.25 Miles	0.5 Miles	1 Mile
Total Population	336	1,341	4,645
Average Age	27.4	27.6	29.8
Average Age (Male)	24.4	25.1	28.8
Average Age (Female)	31.7	31.5	36.5
Households & Income	0.25 Miles	0.5 Miles	1 Mile
Households & Income Total Households	0.25 Miles	0.5 Miles 568	1 Mile 2,411
Total Households	136	568	2,411

^{*} Demographic data derived from 2020 ACS - US Census