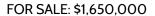

13.77 ACRES MINUTES FROM HWY 59

17419 FARM TO MARKET 1485, NEW CANEY, TX 77357

PROPERTY SUMMARY | LAND





PROPERTY DESCRIPTION

- -13.77 acres
- -Unrestrictted
- -Public water/septic
- -Minutes from Hwy 59
- -15,246 traffic count

LOCATION DESCRIPTION

FROM HUMBLE: Head north on I-69. Take exit 159A toward FM 1485/New Caney. Turn left onto FM 1485 N. After about 3.9 miles, the property will be on your right.

OFFERING SUMMARY

Average HH Income

Sale Price:		\$1,650,000		
Lot Size:	13.77 Acres			
DEMOGRAPHICS	0.3 MILES	0.5 MILES	1 MILE	
Total Households	32	188	588	
Total Population	96	575	1,792	

\$68,980



\$71.678

ADAM OLSEN, CCIM

713.614.2670

\$68.224

13.77 ACRES MINUTES FROM HWY 59

17419 FARM TO MARKET 1485, NEW CANEY, TX 77357 FOR SALE: \$1,650,000 RETAILER MAP | LAND Splendora Woodloch (242) 69 1485 Patton Village Shenandoah Roman Forest The Chateau Woodlands Woods New Caney ■Porter Heights 1314 Rayford 1314 Porter (494) Timberlane Acres Spring Map data ©2024 Google THE COMMERCIAL PROFESSIONALS

ADAM OLSEN, CCIM

713.614.2670 adam@thecommercialprofessionals.com



713.614.2670 thecommercial professionals.com 2800 Post Oak Blvd, Suite 4100, Houston, TX 77056

13.77 ACRES MINUTES FROM HWY 59

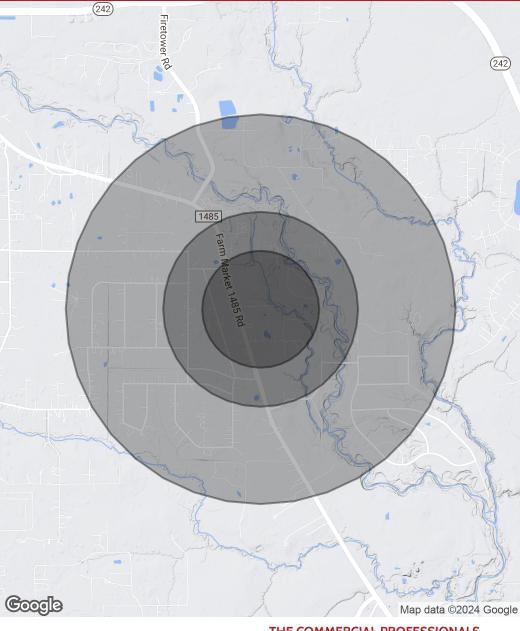
17419 FARM TO MARKET 1485, NEW CANEY, TX 77357

DEMOGRAPHICS MAP & REPORT | LAND

POPULATION	0.3 MILES	0.5 MILES	1 MILE
Total Population	96	575	1,792
Average Age	38	38	38
Average Age (Male)	38	38	38
Average Age (Female)	38	38	38

HOUSEHOLDS & INCOME	0.3 MILES	0.5 MILES	1 MILE
Total Households	32	188	588
# of Persons per HH	3	3.1	3
Average HH Income	\$68,980	\$68,224	\$71,678
Average House Value	\$275,587	\$260,330	\$272,522

Demographics data derived from AlphaMap





713.614.2670 thecommercialprofessionals.com 2800 Post Oak Blvd, Suite 4100, Houston, TX 77056

FOR SALE: \$1,650,000