

# savills

# CENTRE LOGISTIQUE POINTE-AUX-TREMBLES FOR LEASE

12100 & 12200 METROPOLITAIN BLVD. EAST



NEW INDUSTRIAL DEVELOPMENT | COMPLETED & AVAILABLE

# TWO BUILDINGS FOR LEASE UP TO ± 201,715 SF 340,000 SF

Two new industrial buildings in the heart of Montreal East, with access off of Blvd Saint-Jean Baptiste, Pointe-Aux-Trembles.

The properties offer superior visibility on Highway 40, and a location benefiting from a large surrounding labour pool.



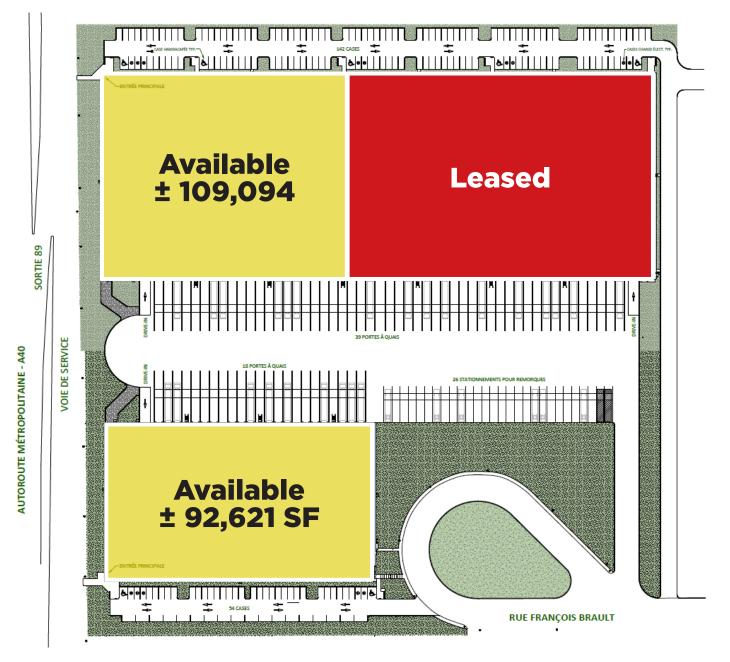
± 92,621 SF	Target Building Certification	LEED Silver
±109,094 SF <del>246,740 SF</del>	Electrical Capacity	500A /600V (12100 Métropolitain) 800A /600V (12200 Métropolitain)
36'	Lighting	High Efficiency LED
Immediately	Employee & Visitor Parking Stalls	
Industrial I1 - I2	12100 Métropolitain 12200 Métropolitain	54 spaces 60 spaces
ESFR with fire pump	Bicycle parking and electric vehicle parking available	
40' X 54' (12100 Métropolitain) 38'4" X 54' (12200 Métropolitain)		
18 loading docks & 1 drive-in door (12100 Métropolitain) 16 loading docks & 1 drive-in door (12200 Métropolitain)	Lease Rates: Please Contact Brokers	
	±109,094 SF 246,740 SF36'ImmediatelyIndustrial I1 - 12ESFR with fire pump40' X 54' (12100 Métropolitain) 38'4" X 54' (12200 Métropolitain) 18 loading docks & 1 drive-in door (12100 Métropolitain) 16 loading docks & 1 drive-in	± 92,621 SFCertification±109,094 SF 246,740 SFElectrical Capacity36'LightingImmediatelyEmployee & Visitor Parking StallsIndustrial 11 - 1212100 Métropolitain 12200 MétropolitainESFR with fire pumpBicycle parking and e Bicycle parking and e40' X 54' (12100 Métropolitain) 38'4" X 54' (12200 Métropolitain) 16 loading docks & 1 drive-in door (12100 Métropolitain)Bicycle parking and e Bicycle parking and e

# 12100 & 12200 Metropolitain Blvd. East

The Centre Logistique industrial development benefits from favourable municipal zoning regulations that can accommodate multiple light industrial uses (Class I1) and medium industrial uses (Class I2), including, but not limited to, the following sectors\*:

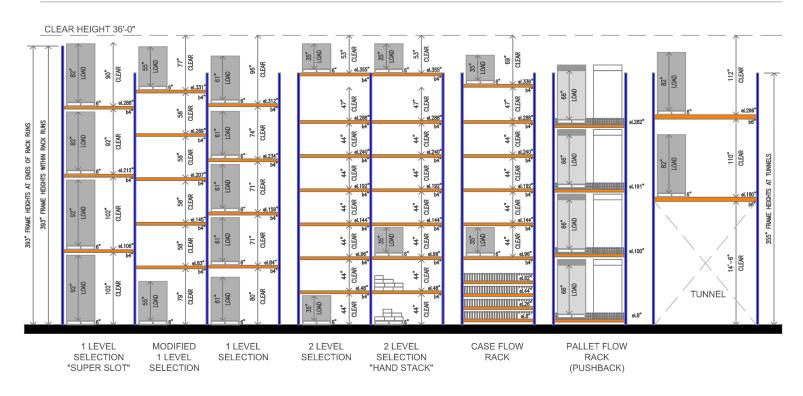
- ✤ Warehousing
- Transport & Distribution
- Manufacturing
- Life sciences and health technology
- Metals / Electronics / Plastics
- Clean technology
- Energy & Electronics
- Research and Development

\*Please refer to the City of Montreal's zoning bylaw document RCA09-Z01 for the boroughs of Rivières-des-Priaries/Pointe-aux-Trembles for more details and information.



# **ADVANTAGES OF 36' CLEAR HEIGHT**

UNDERSIDE OF ROOF DECK



For example, if a company currently using a warehouse with a 24' clear height moves to a new one at a 36' clear height, it would gain 30% – 50% more space in cubic square feet, depending on its pallet size and racking system.

If a company leasing 100,000 square feet can effectively use 30% - 50% more cubic height, it can reduce its leased space to between 67,000 - 77,000 square feet, lowering its monthly operating costs.

# **COMPLETED CONSTRUCTION**

### 12100 Blvd. Metropolitain East (+/- 92,621 SF)



### 12200 Blvd. Metropolitain East (+/- 109,094 SF)





## **LOCATION OVERVIEW**


The East-End of Montreal is comprised of 7 Montréal boroughs, representing 30% of the Montréal agglomeration area, with the second-largest industrial presence in the Greater Montreal Area (by square footage of building area). (1)

With a population over 750,000, with 52% being bilingual, including over close to 400,000 employees spread across multiple industries, this sector offers companies a diverse skilled workforce. (2)

Centre Logistique, Pointe-aux-Trembles, is strategically located on the Metropolitain Blvd (Highway 40), only 6km east of Highway 25, with easy access to the North and South Shores of Montreal, as well as Laval. This modern industrial center is only 10km from the Port of Montreal and 30km from the Montréal-Pierre Elliott Trudeau International Airport.

Employees can benefit from multiple nearby public transit options, including the Rivièredes-Prairies EXO train station (2.5km), STM bus lines 40, 81, 183 (400m), the Honoré-Beaugrand Metro station (7.3km) and the future extension of the Metro Blue Line to Highway 25 in Anjou.

(1), (2) Source: City of Montréal, "Vision de développement économique du territoire. Secteur industriel de la Pointe-de-l'Île," 2019; Eastern Montréal Chamber of Commerce, "Livre Blanc," 2019; Statistics Canada, 2021 Census; Montréal International analyses.



# **KEY HIGHLIGHTS**



Available immediatetly



Target Building Certification: LEED Silver



Montreal East labour pool of 400,000 workers, including 170,000 university graduates with bachelor degree or higher education.



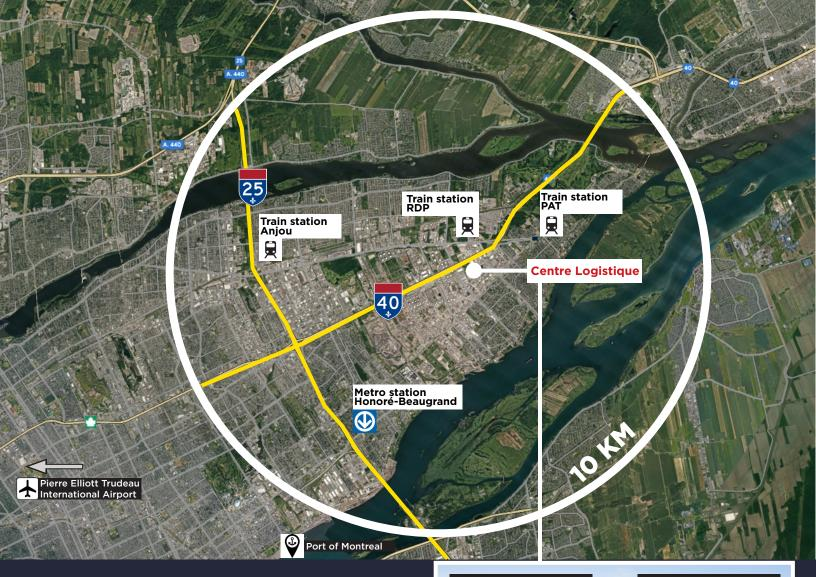
10km to the Port of Montréal, 30km to Montréal-Pierre Elliott Trudeau International Airport. 120km to Trois-Rivières and 515 km to Boston, USA



Flexible Zoning: Light industrial (class I1) and medium industrial (class I2)



**Proximity to Public Transit:** 2.5km from Rivières-des-Prairies EXO train station, 400 meters from STM bus lines (40, 81, 183), and 7.3km from Honoré-Beaugrand Metro station.



### CONTACTS

#### **Robin Blanchard**

Vice President Real Estate Broker +1 514 796 3040 rblanchard@savills.ca

#### **Antoine Dumas**

Associate Commercial Real Estate Broker +1 514 917 7760 adumas@savills.ca



3773 Côte-Vertu Boulevard, suite 160 Saint-Laurent, Québec H4R 2M3

# Savills +1 514 416 1270

The information contained in this communication has been obtained from a variety of sources believed to be reliable but has not been verified. NO WARRANTY OR REPRESENTATION, EXPRESS OR IMPLIED, IS MADE AS TO THE CONDITION OF THE PROPERTY OR ACCURACY OR COMPLETENESS OF THE INFORMATION CONTAINED HEREIN AND SAME IS SUBMITTED SUBJECT TO ERRORS, OMISSIONS, CHANGE OF PRICE, RENTAL OR OTHER CONDITIONS, WITHDRAWAL WITHOUT NOTICE AND TO ANY SPECIFIC CONDITIONS IMPOSED BY THE PROPERTY OWNER OR LESSOR.