## 2.2+/- ACTES Vacant Land 3200 Niagara Falls Boulevard, North Tonawanda, NY 14120

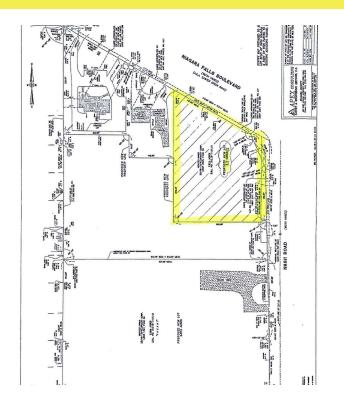


<b>OFFERING SUMMARY</b> Sale Price:	\$1,500,000	various uses including retail, office space, fast food, medical facilities gas/convenience store, hotel, assisted living, and mixed-us developments. Entire parcel is zoned C-1 commercial. Bus stop or			
Lot Size:	2.2 Acres	corner. New curbing and sidewalks. All utilities at site. Traffic counts on both roads approximately 27,000+/- Daily.			
Zoning:	Commercial	<ul><li>PROPERTY HIGHLIGHTS</li><li>2.2+/- Acres</li></ul>			
		Commercial Zoning			
		Corner Lot			
Price / SF:	\$15.65	• 280' x 340'+/-			
		Additional 5+/- Acres could be available for an additional amount			
		All Environmentals Completed			



RICK RECCKIO 716.998.4422 rick@recckio.com

## 2.2+/- ACTES VACANT LAND 3200 Niagara Falls Boulevard, North Tonawanda, NY 14120



#### LOCATION DESCRIPTION

Situated on the bustling Niagara Falls Boulevard with its strategic location provides easy access to major highways and transportation hubs, ensuring smooth connectivity for both employees and clients. The property is surrounded by a variety of amenities, including popular dining options, retail centers, and recreational facilities. It is conveniently located between Tonawanda, NY, and Niagara Falls, NY, nestled between Wal-Mart and Niagara Falls International Airport. Just 11 Mi to Rainbow Bridge Canada and 10 Minutes to NYS I-190.

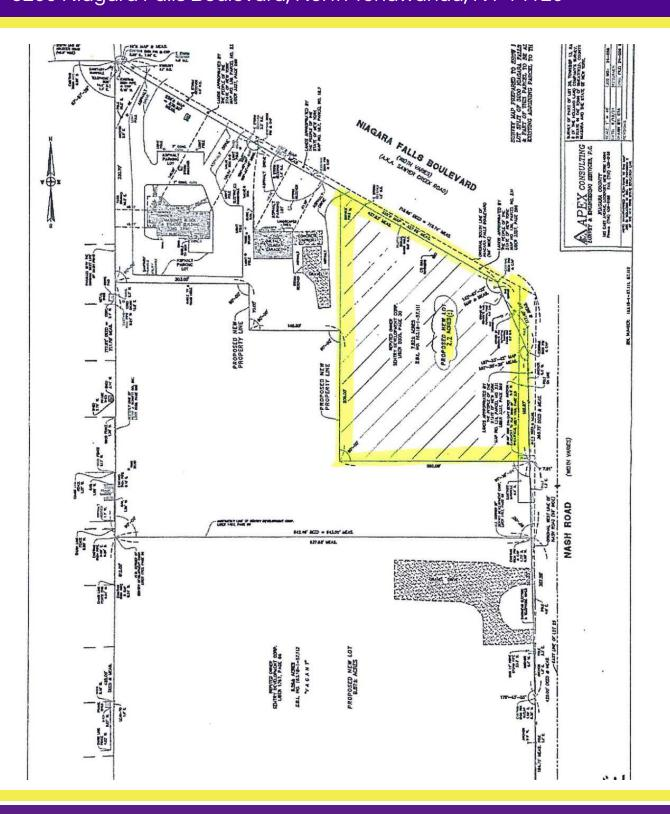




RICK RECCKIO 716.998.4422 rick@recckio.com

SITE PLANS

#### 2.2+/- ACTES VACANT LAND 3200 Niagara Falls Boulevard, North Tonawanda, NY 14120



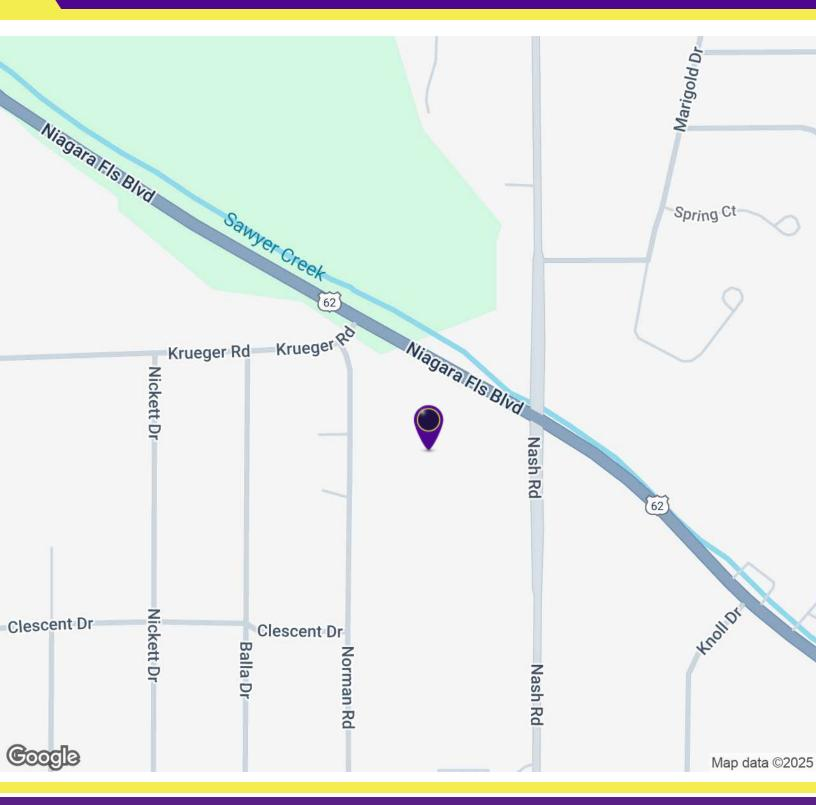


RICK RECCKIO 716.998.4422 rick@recckio.com

LOCATION MAP

## 2.2+/- Acres Vacant Land

3200 Niagara Falls Boulevard, North Tonawanda, NY 14120



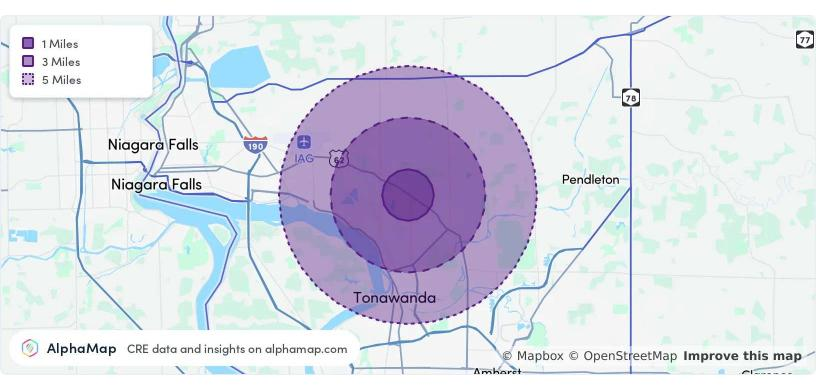


RICK RECCKIO 716.998.4422 rick@recckio.com

#### AREA ANALYTICS

# 2.2+/- Acres Vacant Land

3200 Niagara Falls Boulevard, North Tonawanda, NY 14120



POPULATION	1 MILE	3 MILES	5 MILES
Total Population	3,919	36,022	100,733
Average Age	47	45	44
Average Age (Male)	45	43	42
Average Age (Female)	48	46	45

HOUSEHOLD & INCOME	1 MILE	3 MILES	5 MILES
Total Households	1,462	15,563	44,659
Persons per HH	2.7	2.3	2.3
Average HH Income	\$132,202	\$105,171	\$95,078
Average House Value	\$287,305	\$260,069	\$254,828
Per Capita Income	\$48,963	\$45,726	\$41,338

Map and demographics data derived from AlphaMap



RICK RECCKIO 716.998.4422 rick@recckio.com