
20 Hanwell Pl, Depew, NY 14043



OFFERING SUMMARY

Year Built:

Sale Price: \$180,000

Lot Size: 0.24 Acres

Building Size: 2,760 SF

Zoning: 434

Price / SF: \$65.22

PROPERTY OVERVIEW

20 Hanwell Place, a prime commercial property just 100 feet from the bustling Transit Road in Depew, NY. This robust 70' x 150' +/- building, formerly a drive-thru car wash tunnel, presents a unique opportunity for your business headquarters. Situated on a quarter-acre lot, it offers ample space for various business needs. Adjacent to a Self Serve Car Wash located at 6283 Transit Rd, which is also available for an additional price.

LOCATION OVERVIEW

Located on the east side of Transit Rd. between Genesee St. and Broadway. 1 mile south of Genesee St. 1.5 +/- miles south of NYS Thruway I-90. Central WNY Location 2+/- miles south of from Buffalo International Airport.

PROPERTY HIGHLIGHTS

- Prime 2,760+/- SF retail/free-standing building
- LOT: 70' x 150'

Zoned: Commercial

- District of William Programme Bosses
- High-traffic location in the Depew area
- Ample parking for customers and employees
- Excellent investment opportunity in a thriving market
- Access from Transit Road



RICK RECCKIO 716.998.4422 rick@recckio.com

1969

4455 TRANSIT ROAD, SUITE 3BWilliamsville, NY 14221
(O) 716.631.5555 // (F) 716.632.6666
www.recckio.com

20 Hanwell Pl, Depew, NY 14043

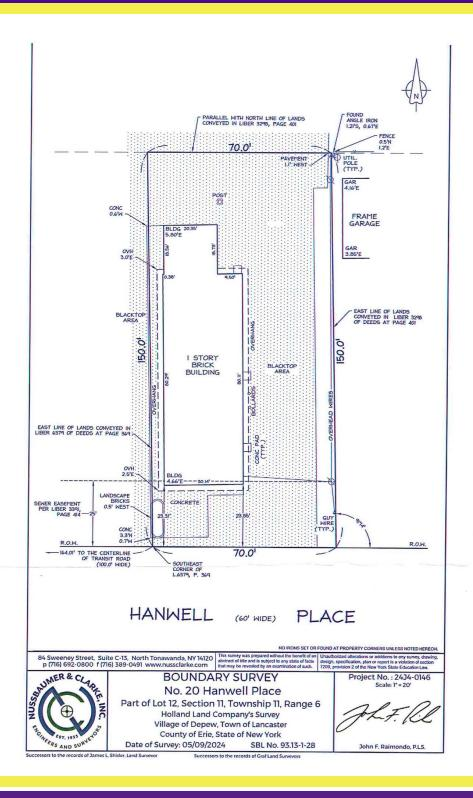






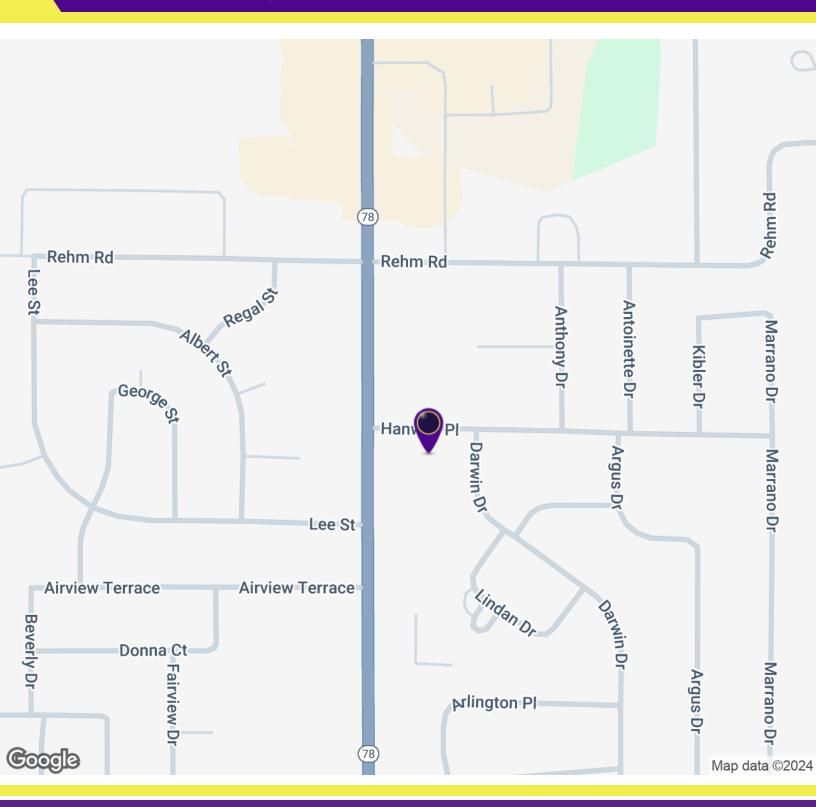


20 Hanwell Pl, Depew, NY 14043

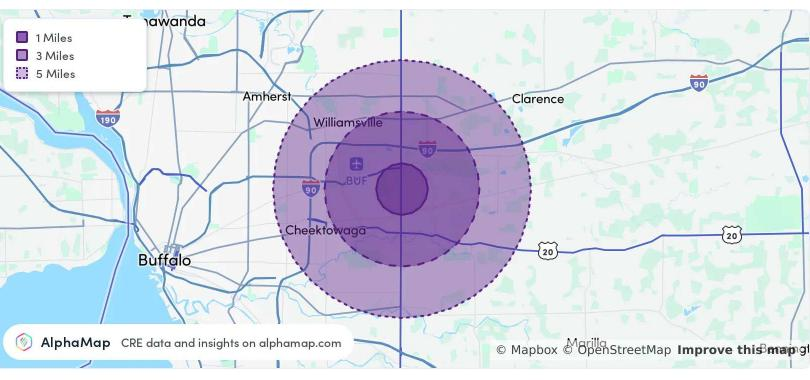




20 Hanwell Pl, Depew, NY 14043



20 Hanwell Pl, Depew, NY 14043



POPULATION	1 MILE	3 MILES	5 MILES
Total Population	9,425	56,023	164,089
Average Age	45	44	45
Average Age (Male)	44	43	43
Average Age (Female)	46	46	46
HOUSEHOLD & INCOME	1 MILE	3 MILES	5 MILES
HOUSEHOLD & INCOME Total Households	1 MILE 4,182	3 MILES 25,024	5 MILES 72,462
Total Households	4,182	25,024	72,462
Total Households Persons per HH	4,182 2.3	25,024 2.2	72,462 2.3

Map and demographics data derived from AlphaMap

