

Brokerage • Management • Investments • Accounting

Matthew Baylor 210.381.3398 mbaylor@dhrp.us





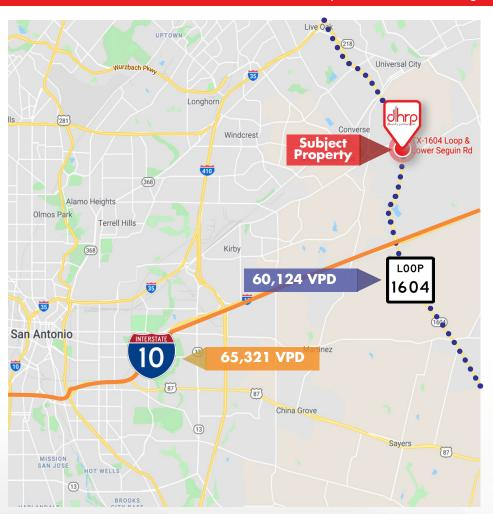
DRONE FOOTAGE:
<a href="https://youtu.be/KZF-3RSPgfw">https://youtu.be/KZF-3RSPgfw</a>

FOR SALE



# **MACARTHUR PARK PAD SITES**

E Loop 1604 & Lower Seguin Rd | Converse, TX 78109



#### LOCATION

The land parcels are located in the hard corner of East Loop 1604 & Lower Seguin Rd, across from the MacArthur Park Subdivision. Pad sites are conveniently situated next to Loop 1604, in Converse, Texas.

#### **DESCRIPTION**

5 Platted lots totaling 14.978 AC, ready for development.

#### **ZONING**

**B-3 Commercial**, City of Converse

#### **HIGHLIGHTS**

- Easy access to E Loop 1604 & IH-10
- Excellent traffic counts around the parcel
- Outstanding visibility
- Development Ready!
- Ideal for retail or office purposes
- Conceptual site plan available

#### **UTILITIES**

Water: City of Converse Sewer: City of Converse

Electric: CPS

# SALE PRICE

CONTACT BROKER



The information herein was obtained from sources deemed reliable; however, DH Realty Partners, Inc. makes no guarantees, warranties, or representations as to the completeness of accuracy thereof. The presentation of this property is submitted subject to errors, omissions, changes of price, prior to sale or lease, or withdrawal without notice. All Floor plans, property lines, areas, and dimensions are approximate and for illustration purposes only. DHRP | DH Realty Partners, Inc. ®2024. A Texas Corporation.



# **MACARTHUR PARK PAD SITES**

E Loop 1604 & Lower Seguin Rd | Converse, TX 78109

#### **AERIAL MAP**



#### PAD SITE INFORMATION

Lot		Acres	
Lot 1		1.788 AC	
Lot 2	<b>SOLD</b> (Burger King)	1.450 AC	
Lot 3	SOLD (Valero)	2.434 AC	
Lot 4		2.848 AC	
Lot 5		2.181 AC	
Lot 6		2.181 AC	
Lot 7		5.980 AC	
Land Available		14.978 AC	

#### TRAFFIC COUNTS

Environmental Systems Research Institute (ESRI) shows Loop 1604 to have up to **60,124 vehicles per day**.

The information herein was obtained from sources deemed reliable; however, DH Realty Partners, Inc. makes no guarantees, warranties, or representations as to the completeness of accuracy thereof. The presentation of this property is submitted subject to errors, omissions, changes of price, prior to sale or lease, or withdrawal without notice. All Floor plans, property lines, areas, and dimensions are approximate and for illustration purposes only. DHRP | DH Realty Partners, Inc. ®2024. A Texas Corporation.

DHRP.us 210.222.2424 78205 801 N. Saint Mary's San Antonio, TX



# **MACARTHUR PARK PAD SITES**

E Loop 1604 & Lower Seguin Rd | Converse, TX 78109

#### **LOT 1 AERIAL PHOTOGRAPHY**

1.788 AC





The information herein was obtained from sources deemed reliable; however, DH Realty Partners, Inc. makes no guarantees, warranties, or representations as to the completeness of accuracy thereof. The presentation of this property is submitted subject to errors, omissions, changes of price, prior to sale or lease, or withdrawal without notice. All Floor plans, property lines, areas, and dimensions are approximate and for illustration purposes only. DHRP | DH Realty Partners, Inc. ®2024. A Texas Corporation.



# **MACARTHUR PARK PAD SITES**

E Loop 1604 & Lower Seguin Rd | Converse, TX 78109

#### **LOTS 4 - 6 AERIAL PHOTOGRAPHY**

2.181 - 2.848 AC





The information herein was obtained from sources deemed reliable; however, DH Realty Partners, Inc. makes no guarantees, warranties, or representations as to the completeness of accuracy thereof. The presentation of this property is submitted subject to errors, omissions, changes of price, prior to sale or lease, or withdrawal without notice. All Floor plans, property lines, areas, and dimensions are approximate and for illustration purposes only. DHRP | DH Realty Partners, Inc. ®2024. A Texas Corporation.



# **MACARTHUR PARK PAD SITES**

E Loop 1604 & Lower Seguin Rd | Converse, TX 78109

#### **LOT 7 AERIAL PHOTOGRAPHY**

5.98 AC





The information herein was obtained from sources deemed reliable; however, DH Realty Partners, Inc. makes no guarantees, warranties, or representations as to the completeness of accuracy thereof. The presentation of this property is submitted subject to errors, omissions, changes of price, prior to sale or lease, or withdrawal without notice. All Floor plans, property lines, areas, and dimensions are approximate and for illustration purposes only. DHRP | DH Realty Partners, Inc. ®2024. A Texas Corporation.



# **MACARTHUR PARK PAD SITES**

E Loop 1604 & Lower Seguin Rd | Converse, TX 78109



#### **NEW COMMERCIAL DEVELOPMENT**

- Santé 51, a "Pearl-like" 51 AC Master-Planned Mixed-Use
   Development
- The Arcadian: The NRP Group, Inc. Multifamily Development at I-10 and Loop 1604 (324 units)
- Retail and Multifamily Development on FM 1516 (New Dollar General, Norte 8833 apartments, and new Valero Gas Station)
- Autumn Heights, new Retail Development on Loop 1604
- City Center, 10 New Commercial Buildings totaling 60,000
   SF including a 29,000 SF Office Park Development
- Converse Business Center, totaling over 100,000 SF
- 1 M SF Class A Industrial Development

The information herein was obtained from sources deemed reliable; however, DH Realty Partners, Inc. makes no guarantees, warranties, or representations as to the completeness of accuracy thereof. The presentation of this property is submitted subject to errors, omissions, changes of price, prior to sale or lease, or withdrawal without notice. All Floor plans, property lines, areas, and dimensions are approximate and for illustration purposes only. DHRP | DH Realty Partners, Inc. ®2024. A Texas Corporation.



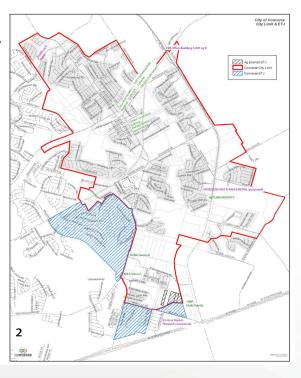
# **MACARTHUR PARK PAD SITES**

E Loop 1604 & Lower Seguin Rd | Converse, TX 78109



#### **Commercial Development**

- City Center -10 new commercial buildings totaling approx.
   60,000sq. ft for retail, restaurant, and office.
- Phase 2 of brand new industrial park off
   Fm 1976 4 buildings.
   Both phases total over 100,000 Sq ft.
- Large master planned development opportunity at IH-10 and 1604



#### **New Subdivisions**

- Approx. 3,000 new Single Family Homes platted, approved, and under construction.
- With additional multifamily developments under construction and in plans (Loop 1604, FM 1516, Kittyhawk)

# \*62 Townfignes \*214 \*350 Lots Lots \*250 Lots \*400 Lots \*400 Lots \*350 Lots \*400 Lots \*350 Lots \*400 Lots \*507 Lots

#### Major Infrastructure Improvements

- Loop1604 expansion from FM 78 to IH-10
- Toepperwein Rd realignment to create a secondary thoroughfare from Live Oak through Converse.
- FM 1516 Expansion from FM 78 to IH-10
- Rocket Lane and Schaefer Rd expansion from Loop 1604 to FM 1516



The information herein was obtained from sources deemed reliable; however, DH Realty Partners, Inc. makes no guarantees, warranties, or representations as to the completeness of accuracy thereof. The presentation of this property is submitted subject to errors, omissions, changes of price, prior to sale or lease, or withdrawal without notice. All Floor plans, property lines, areas, and dimensions are approximate and for illustration purposes only. DHRP | DH Realty Partners, Inc. ®2024. A Texas Corporation.



# **MACARTHUR PARK PAD SITES**

E Loop 1604 & Lower Seguin Rd | Converse, TX 78109



#### **CONVERSE RETAIL GAPS**

- Dry Cleaners
- Coffee Shops
- Full-Service Restaurants
- Clothing Retail
- Family Entertainment

#### **CONVERSE GROWTH**

- Converse is growing from 7 square miles to 22 square miles
- Population has increased by 7% year-overyear

2017 - 18,000 population

2021 - Over 30,000 population

#### **CONVERSE HIGHLIGHTS**

- An area of New Commercial Development
- Close proximity to Randolph AFB
- Rapid Growing Workforce
- Projected 100,000+ population in 2032
- \$1 Million retail gap





400% Growth!

Northeast san antonio region households and growing 25,000 to over median household income \$82,637 \$1 billion in buying **power** 

\$300million in public improvements

1,000 dcres

Over 6,000 households and growing

Source: City Of Converse, 2022

The information herein was obtained from sources deemed reliable; however, DH Realty Partners, Inc. makes no guarantees, warranties, or representations as to the completeness of accuracy thereof. The presentation of this property is submitted subject to errors, omissions, changes of price, prior to sale or lease, or withdrawal without notice. All Floor plans, property lines, areas, and dimensions are approximate and for illustration purposes only. DHRP | DH Realty Partners, Inc. ®2024. A Texas Corporation.



# **MACARTHUR PARK PAD SITES**

E Loop 1604 & Lower Seguin Rd | Converse, TX 78109

#### **CONCEPTUAL SITE PLAN**



The information herein was obtained from sources deemed reliable; however, DH Realty Partners, Inc. makes no guarantees, warranties, or representations as to the completeness of accuracy thereof. The presentation of this property is submitted subject to errors, omissions, changes of price, prior to sale or lease, or withdrawal without notice. All Floor plans, property lines, areas, and dimensions are approximate and for illustration purposes only. DHRP | DH Realty Partners, Inc. ®2024. A Texas Corporation.



# **MACARTHUR PARK PAD SITES**

E Loop 1604 & Lower Seguin Rd | Converse, TX 78109

#### **ZONING**

#### **B-3 COMMERCIAL OPTIONS**

- Alcohol beverage stores
- Appliance sales and service shops
- Automobile gasoline service stations
- Bowling alleys
- Butcher shops
- Convenience stores (no on-premises alcohol consumption)
- Exterminator' offices
- Hospitals (general care) and clinics
- Laundromats
- Medical/dental laboratories

- Movie theaters
- Pawn shops
- Pet shops
- Plant nurseries (sales)
- Rental or repair shops
- State vehicle inspection units
- Veterinary services
- Wholesale greenhouses
- Wholesale outlets
- Hotels/motels.

Source: City Of Converse, 2023

The information herein was obtained from sources deemed reliable; however, DH Realty Partners, Inc. makes no guarantees, warranties, or representations as to the completeness of accuracy thereof. The presentation of this property is submitted subject to errors, omissions, changes of price, prior to sale or lease, or withdrawal without notice. All Floor plans, property lines, areas, and dimensions are approximate and for illustration purposes only. DHRP | DH Realty Partners, Inc. ®2024. A Texas Corporation.



# **MACARTHUR PARK PAD SITES**

E Loop 1604 & Lower Seguin Rd | Converse, TX 78109

#### **LOCATION INFORMATION**

#### **TRAFFIC COUNTS**

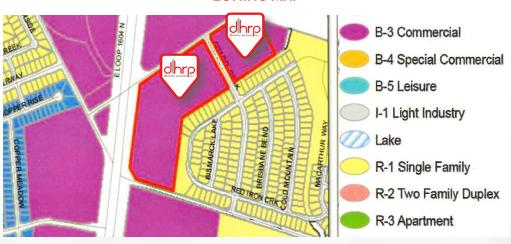
#### 24,753 Schertz 3009 183,775 Universal City Cibolo 201,844 30,694 15,425 17,651 60,124 178,250 Airport City 20,840 24,901 Windcrest 18,001 42,222 23,757 1518 24,000 18,430 1546 20,740 18,295 55,258 71,918 **52,402** 0.8 ife, CONANP, Esri, HERE, Garmin, Fourso 1604 GeoTechnologies, Inc, METI/NASA, USGS, 1516

#### **DEMOGRAPHICS**

	1 Mile	3 Mile	5 Mile
Population	7,799	57,250	173,254
Median Age	33.0	33.1	35.5
Avg Household Size	3.1	3.0	2.8
Median Household Income	\$109,274	\$91,147	\$80,783

Source: ESRI, 2023

#### **ZONING MAP**



The information herein was obtained from sources deemed reliable; however, DH Realty Partners, Inc. makes no guarantees, warranties, or representations as to the completeness of accuracy thereof. The presentation of this property is submitted subject to errors, omissions, changes of price, prior to sale or lease, or withdrawal without notice. All Floor plans, property lines, areas, and dimensions are approximate and for illustration purposes only. DHRP | DH Realty Partners, Inc. ®2024. A Texas Corporation.

DHRP.us 210.222.2424 78205 801 N. Saint Mary's San Antonio, TX



#### **HAZARDOUS MATERIAL DISCLOSURE**

Every purchaser, seller, landlord and/or tenant of any interest in real property ("Property") is notified that prior or current uses of the Property or adjacent properties may have resulted in hazardous or undesirable materials being located on the Property. These materials may not be visible or easily detected. Current or future laws may require removal or clean-up of areas containing these materials. In order to determine if hazardous or undesirable materials are present on the Property, expert inspections are necessary and removal or clean-up of these materials will require the services of experts. Real Estate Agents are not qualified experts.

If you are a seller or landlord, it is your responsibility to ensure that the transaction documents include disclosures and/or disclaimers that are appropriate for the transaction and the Property.

If you are a purchaser or tenant, it is your responsibility to ensure that the transaction documents include provisions to permit consultation with attorneys, environmental consultants and others to make prudent investigations, and further that such inspections are conducted.

#### **ADA DISCLOSURE**

In order to ensure that all business establishments are accessible to persons with a variety of disabilities, the Americans with Disabilities Act was enacted under federal law and there are also state and local laws that may require alterations to a Property in order to allow access. Texas has enacted the Architectural Barriers Removal Act to also accommodate persons with disabilities. Real Estate Agents are not qualified to advise you if the Property complies with these laws or what changes may be necessary. You should consult with attorneys, engineers and other experts to determine if the Property is in compliance with these laws.

#### FLOOD PLAIN INFORMATION DISCLOSURE

It is the sole responsibility of every purchaser, seller, landlord and/or tenant of any interest in Property to independently review the appropriate flood plain designation maps proposed and adopted by federal, state, and local resources including, but not limited to, the Federal Emergency Management Association ("FEMA") and the San Antonio River Authority ("SARA"), in order to determine the potential flood risk of their Property. Real Estate Agents are not qualified to assess and cannot warrant, guarantee, or make any representations about the flood risk of a particular piece of Property. All decisions made or actions taken or not taken by a purchaser, seller, landlord and/or tenant with respect to the flood risk of a particular piece of Property shall be the sole responsibility of such party.

The information herein was obtained from sources deemed reliable; however, DH Realty Partners, Inc. makes no guarantees, warranties, or representations as to the completeness of accuracy thereof. The presentation of this property is submitted subject to errors, omissions, changes of price, prior to sale or lease, or withdrawal without notice. All Floor plans, property lines, areas, and dimensions are approximate and for illustration purposes only. DHRP | DH Realty Partners, Inc. ®2024. A Texas Corporation.





#### **Information About Brokerage Services**

Texas law requires all real estate licensees to give the following information about brokerage services to prospective buyers, tenants, sellers and landlords.

#### TYPES OF REAL ESTATE LICENSE HOLDERS:

- A BROKER is responsible for all brokerage activities, including acts performed by sales agents sponsored by the broker.
- A SALES AGENT must be sponsored by a broker and works with clients on behalf of the broker.

#### A BROKER'S MINIMUM DUTIES REQUIRED BY LAW (A client is the person or party that the broker represents):

- Put the interests of the client above all others, including the broker's own interests;
- Inform the client of any material information about the property or transaction received by the broker;
- Answer the client's questions and present any offer to or counter-offer from the client; and
- Treat all parties to a real estate transaction honestly and fairly.

#### A LICENSE HOLDER CAN REPRESENT A PARTY IN A REAL ESTATE TRANSACTION:

AS AGENT FOR OWNER (SELLER/LANDLORD): The broker becomes the property owner's agent through an agreement with the owner, usually in a written listing to sell or property management agreement. An owner's agent must perform the broker's minimum duties above and must inform the owner of any material information about the property or transaction known by the agent, including information disclosed to the agent or subagent by the buyer or buyer's agent.

AS AGENT FOR BUYER/TENANT: The broker becomes the buyer/tenant's agent by agreeing to represent the buyer, usually through a written representation agreement. A buyer's agent must perform the broker's minimum duties above and must inform the buyer of any material information about the property or transaction known by the agent, including information disclosed to the agent by the seller or seller's agent.

**AS AGENT FOR BOTH - INTERMEDIARY:** To act as an intermediary between the parties the broker must first obtain the written agreement of each party to the transaction. The written agreement must state who will pay the broker and, in conspicuous bold or underlined print, set forth the broker's obligations as an intermediary. A broker who acts as an intermediary:

- Must treat all parties to the transaction impartially and fairly;
- May, with the parties' written consent, appoint a different license holder associated with the broker to each party (owner and buyer) to communicate with, provide opinions and advice to, and carry out the instructions of each party to the transaction.
- Must not, unless specifically authorized in writing to do so by the party, disclose:
  - that the owner will accept a price less than the written asking price;
  - o that the buyer/tenant will pay a price greater than the price submitted in a written offer; and
  - any confidential information or any other information that a party specifically instructs the broker in writing not to disclose, unless required to do so by law.

**AS SUBAGENT:** A license holder acts as a subagent when aiding a buyer in a transaction without an agreement to represent the buyer. A subagent can assist the buyer but does not represent the buyer and must place the interests of the owner first.

#### TO AVOID DISPUTES. ALL AGREEMENTS BETWEEN YOU AND A BROKER SHOULD BE IN WRITING AND CLEARLY ESTABLISH:

- The broker's duties and responsibilities to you, and your obligations under the representation agreement.
- Who will pay the broker for services provided to you, when payment will be made and how the payment will be calculated.

**LICENSE HOLDER CONTACT INFORMATION:** This notice is being provided for information purposes. It does not create an obligation for you to use the broker's services. Please acknowledge receipt of this notice below and retain a copy for your records.

DH Realty Partners, Inc. Licensed Broker /Broker Firm Name or Primary Assumed Business Name	147342 License No.	www.dhrp.us Email	(210)222-2424 Phone
Daniel Briggs Designated Broker of Firm Michael D. Hoover Licensed Supervisor of Sales Agent/ Associate	311372 License No. 391636 License No.	danielbriggs@dhrp.us Email hoover@dhrp.us Email	(210)222-2424 Phone (210)222-2424 Phone
Matthew Baylor Sales Agent/Associate's Name	510763 License No.  Buyer/Tenant/Seller/Landlord Initials	mbaylor@dhrp.us Email Date	(210)222-2424 Phone

Regulated by the Texas Real Estate Commission

Information available at www.trec.texas.gov

Untitled

IABS 1-0 Date

DH Realty Partners, Inc, 801 N Saint Marys St San Antonio, TX 78205

Phone: (210)222-2424 Fax: (210)271-0183

Produced with Lone Wolf Transactions (zipForm Edition) 717 N Harwood St, Suite 2200, Dallas, TX 75201 www.lwolf.com