205 & 255 STOCKTON ST



NON-ENDORSEMENT & DISCLAIMER NOTICE

CONFIDENTIALITY & DISCLAIMER

The information contained in the following Marketing Brochure is proprietary and strictly confidential. It is intended to be reviewed only by the party receiving it from Marcus & Millichap and should not be made available to any other person or entity without the written consent of Marcus & Millichap. This Marketing Brochure has been prepared to provide summary, unverified information to prospective purchasers, and to establish only a preliminary level of interest in the subject property. The information contained herein is not a substitute for a thorough due diligence investigation. Marcus & Millichap has not made any investigation, and makes no warranty or representation, with respect to the income or expenses for the subject property, the future projected financial performance of the property, the size and square footage of the property and improvements, the presence or absence of contaminating substances, PCB's or asbestos, the compliance with State and Federal regulations, the physical condition of the improvements thereon, or the financial condition or business prospects of any tenant, or any tenant's plans or intentions to continue its occupancy of the subject property. The information contained in this Marketing Brochure has been obtained from sources we believe to be reliable; however, Marcus & Millichap has not verified, and will not verify, any of the information contained herein, nor has Marcus & Millichap conducted any investigation regarding these matters and makes no warranty or representation whatsoever regarding the accuracy or completeness of the information provided.

All potential buyers must take appropriate measures to verify all of the information set forth herein.

NON-ENDORSEMENT NOTICE

Marcus & Millichap is not affiliated with, sponsored by, or endorsed by any commercial tenant or lessee identified in this marketing package. The presence of any corporation's logo or name is not intended to indicate or imply affiliation with, or sponsorship or endorsement by, said corporation of Marcus & Millichap, its affiliates or subsidiaries, or any agent, product, service, or commercial listing of Marcus & Millichap, and is solely included for the purpose of providing tenant lessee information about this listing to prospective customers.

RENT DISCI AIMER

Any rent or income information in this offering memorandum, with the exception of actual, historical rent collections, represent good faith projections of potential future rent only, and Marcus & Millichap makes no representations as to whether such rent may actually be attainable. Local, state, and federal laws regarding restrictions on rent increases may make these projections impossible, and Buyer and its advisors should conduct their own investigation to determine whether such rent increases are legally permitted and reasonably attainable.

ACTIVITY ID: ZAF0030301

ALL PROPERTY SHOWINGS ARE BY APPOINTMENT ONLY. PLEASE CONSULT YOUR MARCUS & MILLICHAP AGENT FOR MORE DETAILS.

Marcus & Millichap

OFFICES THROUGHOUT THE U.S. AND CANADA MARCUSMILLICHAP.COM



MATT SULAIMAN

Associate
Sacramento Office
Direct: 916.724.1275
Matt.Sulaiman@marcusmillichap.com
License CA 02117270

CHRISTOPHER K. DRAKE

Senior Associate Sacramento Office Direct: 916.724.1344 Christopher.Drake@marcusmillichap.com License CA 01963228

ABDULLAH SULAIMAN

Associate
Sacramento Office
Direct: 916.724.1328
Abdullah.Sulaiman@marcusmillichap.com
License CA 02122226

RUSS MOROZ

First Vice President Investments Sacramento Office Direct: 916.724.1310 Russ.Moroz@marcusmillichap.com License CA 01807787

JAMES BEEGHLY

Associate
Sacramento Office
Direct: 916.724.1331
James.Beeghly@marcusmillichap.com
License CA 02216588



SCAN TO LEARN MORE ABOUT THE MOROZ DRAKE GROUP



TABLE OF CONTENTS

SECTION 1
EXECUTIVE SUMMARY

06

SECTION 2
PROPERTY INFORMATION

SECTION 3
MARKET OVERVIEW

17

Marcus & Millichap
THE MOROZ DRAKE GROUP





INVESTMENT OVERVIEW

Marcus & Millichap has been exclusively retained to market for sale or lease the properties located at 205 & 255 Stockton Street, Manteca, CA. These properties consist of two (2) industrial warehouses totaling ± 30,610 square feet on a ± 1.03-acres of land (divisible into two (2) parcels). Both buildings are fully occupied by Kamprath Seeds, whose lease is set to expire on April 30th, 2025. The tenant is open to vacating the premises earlier if a prospective buyer or tenant expresses interest in immediate occupancy.

The property is currently zoned CM (Commercial Manufacturing), but it will soon be converted to DW (Downtown) due to a general plan amendment. While the specific allowable uses under DW (Downtown) zoning have yet to be published by the City, they are expected to align closely with those under CBD (Central Business District) overlay zoning. According to the City of Manteca, any prospective user can utilize the buildings for CM (Commercial Manufacturing) uses, as long as the buildings have not been vacant for more than six months prior to occupancy. For further details on zoning, please contact the City of Manteca's Planning Department at (209) 456-8518.





OFFERING SUMMARY

FINANCIAL

Lease Rate	\$0.60/SF/Month (NNN)
- Building Two: 255 Stockton	\$1,425,000
- Building One: 205 Stockton	\$1,482,950
Listing Price	\$2,907,950



\$2,907,950



GROSS SF ±30,610 SF



LEASE RATE \$0.60/SF (NNN)



NUMBER OF BUILDINGS

2 BUILDINGS

PROPERTY

Property Type	Industrial Warehouse / Commercial	
Number of Buildings	2	
Gross Square Feet	± 30,610 SF	
- Building One: 205 Stockton	± 15,610 SF	
- Building Two: 255 Stockton	± 15,000 SF	
Lot Size	± 1.03 Acres	
Zoning	CM – Commercial Manufacturing City of Manteca	







GENERAL PROPERTY OVERVIEW

SITE DESCRIPTION (PARCEL ONE)

Property Address	205 Stockton St, Manteca, CA, 95337
Assesor Parcel Number	219-390-200
Zoning	CM - Commercial Manufacturing
Lot Size	± 0.51 AC

BUILDING DESCRIPTIONS (PARCEL ONE)

Property Type	Industrial Warehouse
Gross Square Footage	± 15,610 SF
- Warehouse Space	± 10,430 SF
- Office Space (Two Story)	± 5,180 SF
Construction Type	Concrete
Year Built	Buyer to Verify
Clear Height	± 24'
Power Capacity	225 amps, 120/240v, 3p
Grade-Level Doors	Three (3)
Additional Comments	The subject building has a two-story office

SITE DESCRIPTION (PARCEL TWO)

Property Address	255 Stockton St, Manteca, CA, 95337
Assesor Parcel Number	219-390-190
Zoning	CM – Commercial Manufacturing
Lot Size	± 0.52 AC

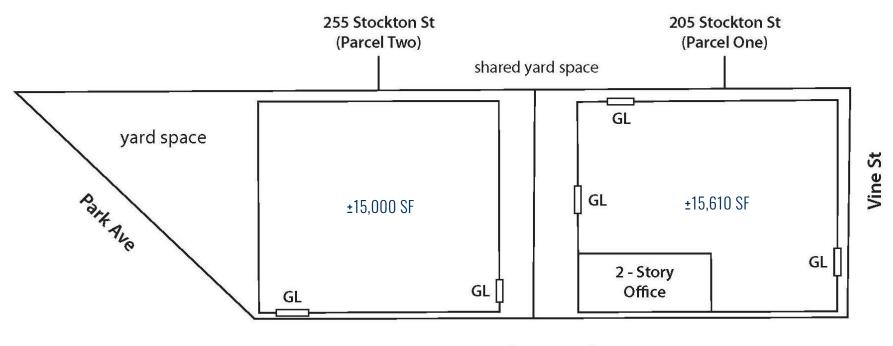
BUILDING DESCRIPTIONS (PARCEL TWO)

Property Type	Industrial Warehouse
Gross Square Footage	± 15,000 SF
Construction Type	Concrete
Year Built	Buyer to Verify
Clear Height	± 20'
Power Capacity	125 amps, 480y/277v, 3p
Grade-Level Doors	Three (3)
Additional Comments	The subject property features excess fenced yard space on the west side of the building.





SITE PLAN



Stockton St

NOT TO SCALE

STOCKTON STREET



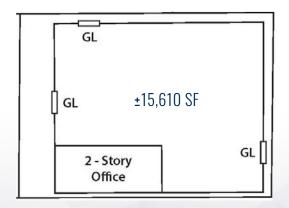












STOCKTON STREET

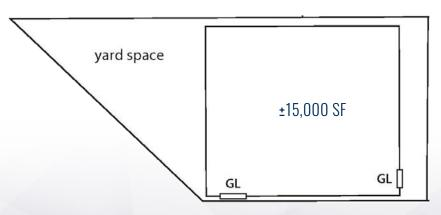




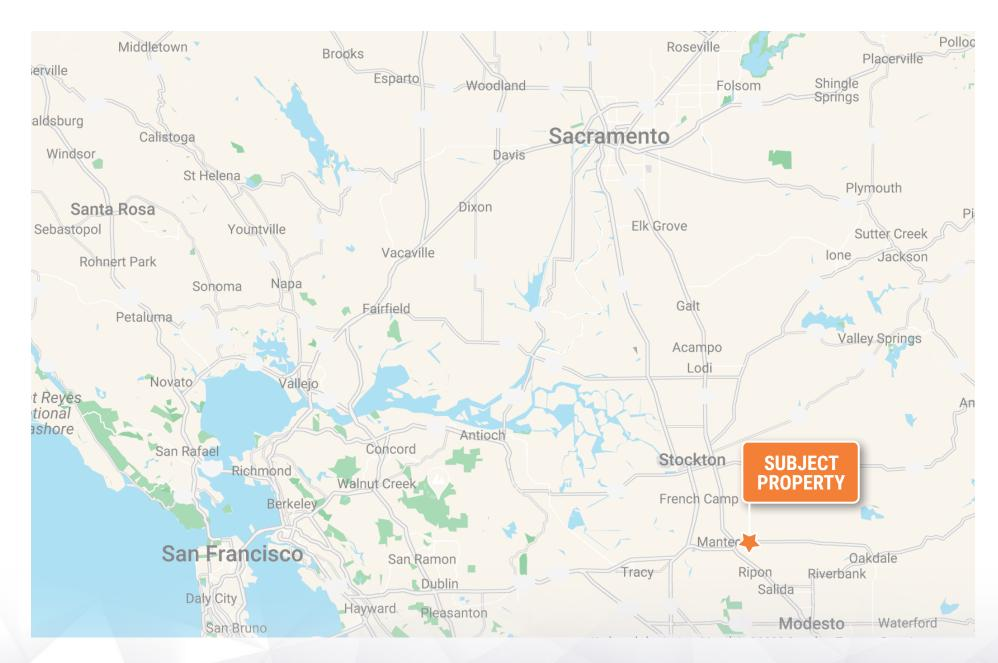








REGIONAL MAP





DEMOGRAPHICS

POPULATION	1 Mile	3 Miles	5 Miles
2028 Projection	1 Mile	O MINICS	O MINOS
Total Population	20,374	90,282	122,131
2023 Estimate	20,374	30,202	122,131
Total Population	19,751	84,908	113,059
2020 Census	19,731	04,900	113,039
	40.045	04.740	444.000
Total Population	19,915	84,749	111,333
2010 Census			
Total Population	19,288	69,890	90,098
Daytime Population			
2023 Estimate	18,487	67,417	90,985
HOUSEHOLDS	1 Mile	3 Miles	5 Miles
2028 Projection			
Total Households	6,867	29,643	39,186
2023 Estimate			
Total Households	6,626	27,842	36,280
Average (Mean) Household Size	3.0	3.1	3.1
2020 Census			
	6,488	26,779	34,568
Total Households	0,400	20,113	0.,000
Total Households 2010 Census	0,400	20,110	0 1,000

HOUSEHOLDS BY INCOME	1 Mile	3 Miles	5 Miles
2023 Estimate			
\$200,000 or More	4.9%	8.7%	8.6%
\$150,000-\$199,999	7.2%	12.4%	12.3%
\$100,000-\$149,999	13.9%	20.1%	21.0%
\$75,000-\$99,999	15.5%	16.3%	16.6%
\$50,000-\$74,999	20.1%	16.7%	16.6%
\$35,000-\$49,999	14.8%	9.5%	9.2%
\$25,000-\$34,999	7.5%	5.1%	5.0%
\$15,000-\$24,999	8.4%	5.7%	5.6%
Under \$15,000	7.9%	5.4%	5.2%
Average Household Income	\$84,204	\$113,333	\$112,901
Median Household Income	\$63,467	\$86,272	\$87,561
Per Capita Income	\$28,548	\$37,272	\$36,371
POPULATION PROFILE	1 Mile	3 Miles	5 Miles
Population By Age			
2023 Estimate Total Population	19,751	84,908	113,059
Under 20	29.1%	28.4%	28.5%
20 to 34 Years	21.9%	19.9%	19.8%
35 to 39 Years	7.1%	7.0%	7.1%
40 to 49 Years	13.0%	13.1%	13.2%
50 to 64 Years	17.2%	18.0%	17.8%
Age 65+	11.6%	13.7%	13.6%
Median Age	34.3	36.3	36.2
Population 25+ by Education Level			
2023 Estimate Population Age 25+	12,693	55,496	73,767
Elementary (0-8)	10.3%	7.7%	8.4%
Some High School (9-11)	11.4%	8.6%	8.4%
High School Graduate (12)	34.5%	30.0%	29.6%
Some College (13-15)	24.9%	26.0%	25.9%
Associate Degree Only	9.0%	10.2%	10.0%
Bachelor's Degree Only	7.7%	12.5%	12.6%
Graduate Degree	2.3%	5.1%	5.0%
Travel Time to Work			
Average Travel Time to Work in Minutes	37.0	38.0	39.0

DEMOGRAPHICS



POPULATION

In 2023, the population in your selected geography is 113,059. The population has changed by 25.48 since 2010. It is estimated that the population in your area will be 122,131 five years from now, which represents a change of 8.0 percent from the current year. The current population is 49.7 percent male and 50.3 percent female. The median age of the population in your area is 36.2, compared with the U.S. average, which is 38.7. The population density in your area is 1,438 people per square mile.



EMPLOYMENT

In 2023, 52,457 people in your selected area were employed. The 2010 Census revealed that 54 percent of employees are in white-collar occupations in this geography, and 27.5 percent are in blue-collar occupations. In 2023, unemployment in this area was 8.0 percent. In 2010, the average time traveled to work was 36.00 minutes.



HOUSEHOLDS

There are currently 36,280 households in your selected geography. The number of households has changed by 28.54 since 2010. It is estimated that the number of households in your area will be 39,186 five years from now, which represents a change of 8.0 percent from the current year. The average household size in your area is 3.1 people.



HOUSING

The median housing value in your area was \$418,866 in 2023, compared with the U.S. median of \$268,796. In 2010, there were 18,255.00 owner-occupied housing units and 9,970.00 renter-occupied housing units in your area.



INCOME

In 2023, the median household income for your selected geography is \$87,561, compared with the U.S. average, which is currently \$68,480. The median household income for your area has changed by 48.31 since 2010. It is estimated that the median household income in your area will be \$101,991 five years from now, which represents a change of 16.5 percent from the current year.

The current year per capita income in your area is \$36,371, compared with the U.S. average, which is \$39,249. The current year's average household income in your area is \$112,901, compared with the U.S. average, which is \$100,106.



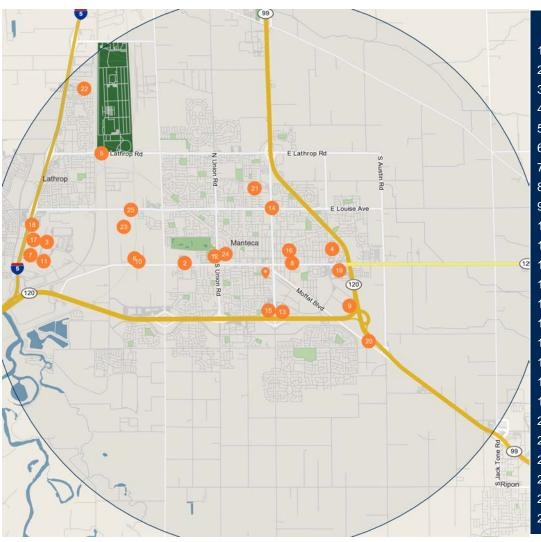
EDUCATION

The selected area in 2023 had a lower level of educational attainment when compared with the U.S averages. Only 5.0 percent of the selected area's residents had earned a graduate degree compared with the national average of 12.7 percent, and 12.6 percent completed a bachelor's degree, compared with the national average of 20.2 percent.

The number of area residents with an associate degree was higher than the nation's at 10.0 percent vs. 8.5 percent, respectively.

The area had more high-school graduates, 29.6 percent vs. 26.9 percent for the nation. The percentage of residents who completed some college is also higher than the average for the nation, at 25.9 percent in the selected area compared with the 20.1 percent in the U.S.

DEMOGRAPHICS

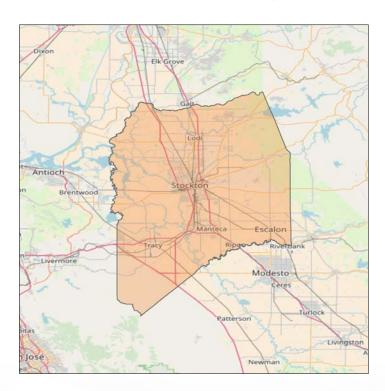


5			
		Major Employers	Employees
	1	Supermedia Inc-Dex Media	1,595
	2	Kaiser Foundation Hospitals-Kaiser Prmnnte Manteca Med Ctr	1,479
	3	Global Building Services Inc	1,039
	4	Doctors Hospital Manteca Inc	400
	5	California Natural Products-Power Automation Systems	375
	6	CRST Expedited Inc	370
1	7	Tesla Inc	335
/	8	Frontier California Inc-Verizon	298
	9	Dreyers Grand Ice Cream Inc-Nestle Dsd - Manteca DC	256
	10	Sunnyvalley Smoked Meats Inc	250
	11	Thyssenkrupp Indus Svcs NA Inc-Thyssenkrupp Industrial Servic	235
12	12	Clearpath Workforce MGT Inc	224
	13	Cal-West Concrete Cutting Inc	218
	14	Parakeet Logistics Inc	200
	15	Walmart Inc-Walmart	195
	16	Diocese Stockton Eductl Off-St Anthonys Catholic Church	191
1	17	Provena Foods Inc-Swiss-American Sausage	188
/	18	Performant Recovery Inc-DCS	184
-	19	Drd Hospitality Inc-Holiday Inn Express Manteca	160
E	20	Kamps Company	160
	21	Karma Inc-PAKSN MANAGEMENT SERVICES	160
	22	Boise Cascade Company-Boise Cascade	155
L	23	Capstone Logistics LLC	149
	24	City of Manteca	140
	25	Super Store Industries	137
T			

MARKET OVERVIEW

STOCKTON

Located in California's Central Valley, just over the Diablo Mountain Range from the San Francisco Bay Area, the Stockton metro encompasses all of San Joaquin County. A large portion of the county remains agricultural, producing a variety of crops, including almonds, pumpkins, cherries and walnuts, while the local wine industry contributes to growth in agritourism. Venues like the Bob Hope Theatre, the Children's Museum of Stockton and San Joaquin County Historical Museum add to the quality of life, while the University of the Pacific and San Joaquin Delta College contribute to a skilled labor force.



* Forecast

Sources: Marcus & Millichap Research Services; BLS; Bureau of Economic Analysis; Experian; Fortune; Moody's Analytics; U.S.

Census Bureau

METRO HIGHLIGHTS



STRATEGIC LOCATION

Located 85 miles east of San Francisco, San Joaquin County sits between Sacramento and Fresno, a convenience that supports the area's logistics activity.



MANUFACTURING AND DISTRIBUTION SECTOR

Port, airport, rail, highway and interstate systems support a manufacturing and distribution sector that provides companies with lower operating costs than the Bay Area.



COST-OF-LIVING

Lower housing and land prices than the Bay Area attract families to the metro. Entering 2024, Stockton's average effective apartment rent was nearly \$1,000 per month below the Bay Area mean.

ECONOMY

- The Port of Stockton is a deep-water inland port, with bulk cargo and breakbulk cargo facilities connected to the San Francisco Bay via the Sacramento-San Joaquin River Delta. The port can berth 14 vessels, including Panamax ships.
- Interstates 5, 205 and 580, as well as Highways 4 and 99, support a sizable distribution and manufacturing segment. Union Pacific operates an intermodal facility in Lathrop, while BNSF maintains a similar facility in Stockton.
- St. Joseph's Medical Center, Dameron Hospital and Kaiser Permanente are among the local health care providers and largest employers in the county.

DEMOGRAPHICS











MATT SULAIMAN

Associate
Sacramento Office
Direct: 916.724.1275
Matt.Sulaiman@marcusmillichap.com
License CA 02117270

CHRISTOPHER K. DRAKE

Senior Associate Sacramento Office Direct: 916.724.1344 Christopher.Drake@marcusmillichap.com License CA 01963228

ABDULLAH SULAIMAN

Associate
Sacramento Office
Direct: 916.724.1328
Abdullah.Sulaiman@marcusmillichap.com
License CA 02122226

RUSS MOROZ

First Vice President Investments Sacramento Office Direct: 916.724.1310 Russ.Moroz@marcusmillichap.com License CA 01807787

JAMES BEEGHLY

Associate
Sacramento Office
Direct: 916.724.1331
James.Beeghly@marcusmillichap.com
License CA 02216588



SCAN TO LEARN MORE ABOUT THE MOROZ DRAKE GROUP