
UPPER CIBOLO CREEK WAREHOUSE







Office Flex Space

Property Highlights

- Located in North Boerne off IH 10 W access road at Boerne Lake exit
- Warehouse space 1,760 4,200 SF
- Fenced yard space w/ automatic gate and exterior cameras
- New tenant monument signage on Upper Cibolo Creek Road
- Shared conference room, break area, mail and package delivery
- Individual office suites available separately for lease



ELIZE PRUSKE, CCIM Broker / Principal (210) 416-3491 epruske@epcommercialrealestate.com

5 Upper Cibolo Creek Road BOERNE, TX 78006

TABLE OF CONTENTS

- Property Summary 3
 - Property Photos 4
 - Regional Map 8
 - Location Maps 9
 - Business Map 10
 - Demographics 11
 - IABS Form 12
- Disclaimer / Disclosures 13

ELIZE PRUSKE, CCIM

BROKER / PRINCIPAL O: (210) 416-3491 C: 210-416-3491 epruske@epcommercialrealestate.co



PROPERTY SUMMARY

Upper Cibolo Creek Warehouse 5 Upper Cibolo Creek Road | Boerne, TX 78006



Property Summary

BUILDING SF:	0
AVAILABLE SF:	0
LEASE RATE	\$12.50 to \$15.50
(Annual):	
NNN COSTS	\$2.60
(Annual):	
ELECTRICITY:	Separately
	Metered
TYPE:	Industrial

Property Overview

28,101 sf Office Warehouse facility located in north Boerne with space availabilities ranging from 1,760 - 4,200 SF.

Fenced yard space w/ automatic gate, outdoor cameras.

Separate executive office building with shared conference room, break area, mail and package delivery, with individual office suites available separately for lease.

New tenant monument signage on Upper Cibolo Creek Road.

Location Overview

Located in North Boerne off IH 10 W access road at gateway to Boerne Lake.

















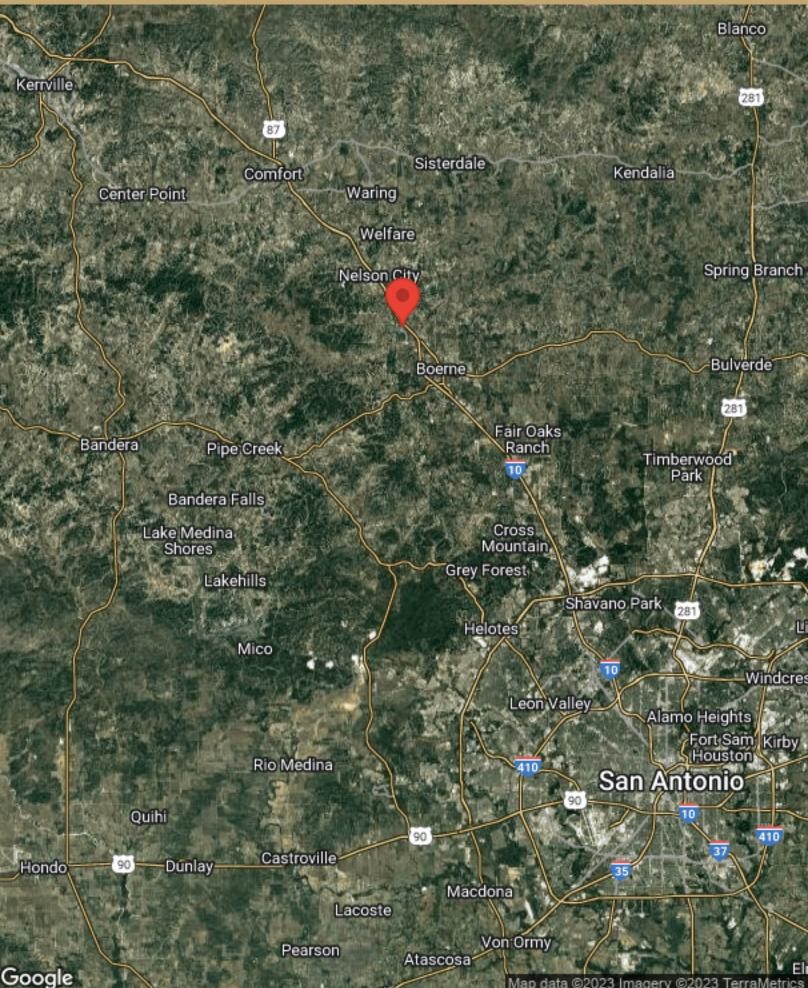






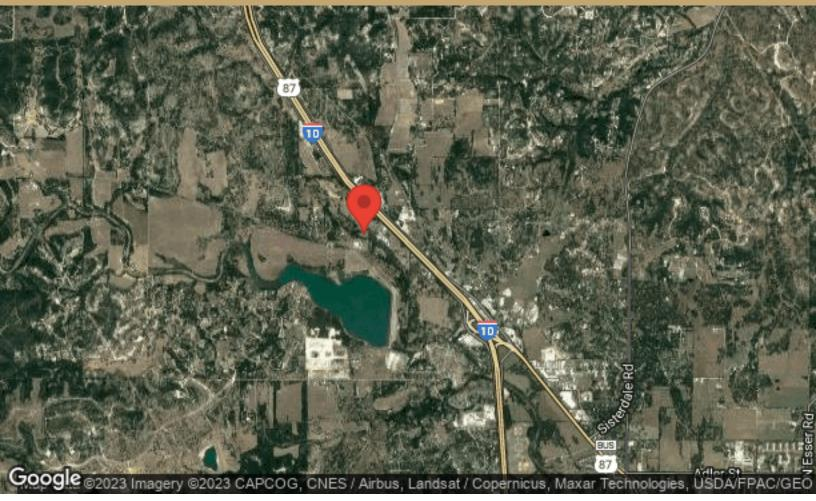
REGIONAL MAP

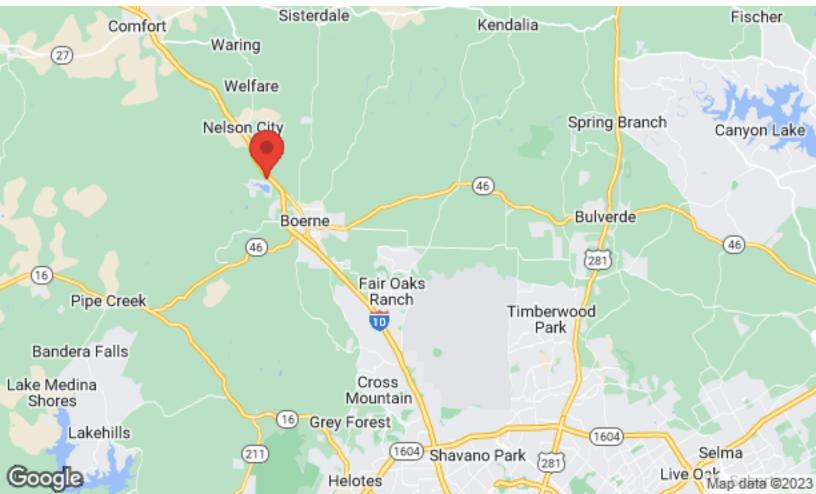
Upper Cibolo Creek Warehouse 5 Upper Cibolo Creek Road | Boerne, TX 78006



Map data ©2023 Imagery ©2023 TerraMetrics

LOCATION MAPS





BUSINESS MAP

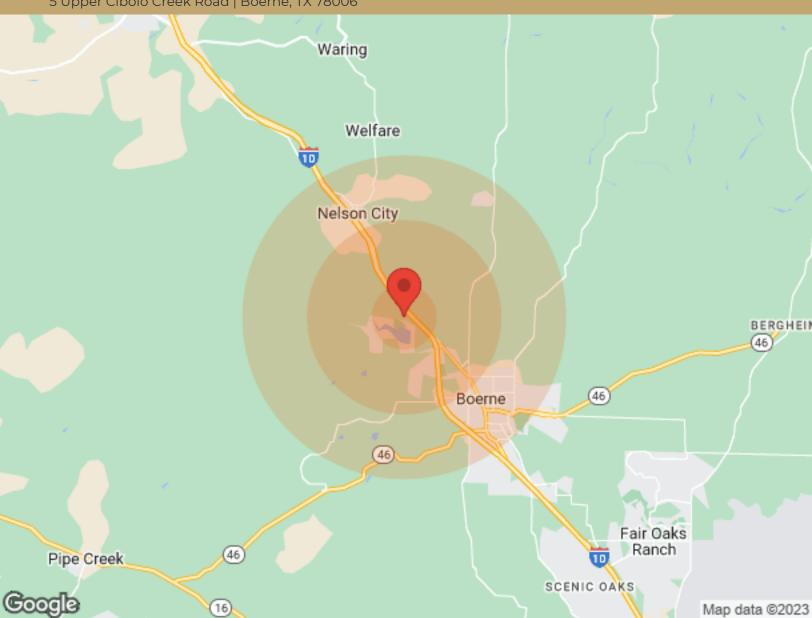
Upper Cibolo Creek Warehouse 5 Upper Cibolo Creek Road | Boerne, TX 78006

87

Boerne Lake

87





Population	1 Mile	3 Miles	5 Miles
Male	N/A	1,543	8,189
Female	N/A	1,626	9,097
Total Population	N/A	3,169	17,286
Age	1 Mile	3 Miles	5 Miles
Ages 0-14	N/A	650	3,173
Ages 15-24	N/A	398	2,312
Ages 25-54	N/A	847	5,835
Ages 55-64	N/A	476	2,472
Ages 65+	N/A	798	3,494
Race	1 Mile	3 Miles	5 Miles
White	N/A	2,987	16,247
Black	N/A	12	23
Am In/AK Nat	N/A	N/A	16
Hawaiian	N/A	N/A	N/A
Hispanic	N/A	514	3,039
Multi-Racial	N/A	292	1,936

Income	1 Mile	3 Miles	5 Miles
Median	N/A	\$63,937	\$71,168
< \$15,000	N/A	111	647
\$15,000-\$24,999	N/A	191	768
\$25,000-\$34,999	N/A	170	666
\$35,000-\$49,999	N/A	273	958
\$50,000-\$74,999	N/A	222	1,071
\$75,000-\$99,999	N/A	195	951
\$100,000-\$149,999	N/A	110	912
\$150,000-\$199,999	N/A	22	412
> \$200,000	N/A	50	390
Housing	1 Mile	3 Miles	5 Miles
Total Units	N/A	1,514	7,445
Occupied	N/A	1,310	6,746
Owner Occupied	N/A	628	4,437
Renter Occupied	N/A	682	2,309
Vacant	N/A	204	699



Information About Brokerage Services

Texas law requires all real estate licensees to give the following information about brokerage services to prospective buyers, tenants, sellers and landlords.

TYPES OF REAL ESTATE LICENSE HOLDERS:

- A BROKER is responsible for all brokerage activities, including acts performed by sales agents sponsored by the broker.
- A SALES AGENT must be sponsored by a broker and works with clients on behalf of the broker.

A BROKER'S MINIMUM DUTIES REQUIRED BY LAW (A client is the person or party that the broker represents):

- Put the interests of the client above all others, including the broker's own interests;
- Inform the client of any material information about the property or transaction received by the broker;
- Answer the client's questions and present any offer to or counter-offer from the client; and
- Treat all parties to a real estate transaction honestly and fairly.

A LICENSE HOLDER CAN REPRESENT A PARTY IN A REAL ESTATE TRANSACTION:

AS AGENT FOR OWNER (SELLER/LANDLORD): The broker becomes the property owner's agent through an agreement with the owner, usually in a written listing to sell or property management agreement. An owner's agent must perform the broker's minimum duties above and must inform the owner of any material information about the property or transaction known by the agent, including information disclosed to the agent or subagent by the buyer or buyer's agent.

AS AGENT FOR BUYER/TENANT: The broker becomes the buyer/tenant's agent by agreeing to represent the buyer, usually through a written representation agreement. A buyer's agent must perform the broker's minimum duties above and must inform the buyer of any material information about the property or transaction known by the agent, including information disclosed to the agent by the seller or seller's agent.

AS AGENT FOR BOTH - INTERMEDIARY: To act as an intermediary between the parties the broker must first obtain the written agreement of each party to the transaction. The written agreement must state who will pay the broker and, in conspicuous bold or underlined print, set forth the broker's obligations as an intermediary. A broker who acts as an intermediary:

- Must treat all parties to the transaction impartially and fairly;
- May, with the parties' written consent, appoint a different license holder associated with the broker to each party (owner and buyer) to communicate with, provide opinions and advice to, and carry out the instructions of each party to the transaction.
- Must not, unless specifically authorized in writing to do so by the party, disclose:
 - that the owner will accept a price less than the written asking price;
 - o that the buyer/tenant will pay a price greater than the price submitted in a written offer; and
 - any confidential information or any other information that a party specifically instructs the broker in writing not to disclose, unless required to do so by law.

AS SUBAGENT: A license holder acts as a subagent when aiding a buyer in a transaction without an agreement to represent the buyer. A subagent can assist the buyer but does not represent the buyer and must place the interests of the owner first.

TO AVOID DISPUTES, ALL AGREEMENTS BETWEEN YOU AND A BROKER SHOULD BE IN WRITING AND CLEARLY ESTABLISH:

- The broker's duties and responsibilities to you, and your obligations under the representation agreement.
- Who will pay the broker for services provided to you, when payment will be made and how the payment will be calculated.

LICENSE HOLDER CONTACT INFORMATION: This notice is being provided for information purposes. It does not create an obligation for you to use the broker's services. Please acknowledge receipt of this notice below and retain a copy for your records.

EP Commercial Real Estate,	LLC 9008404	epruske@epcommercialrealestate.com	(210)416-3491		
Licensed Broker /Broker Firm Na	ame or License No.	Email	Phone		
Primary Assumed Business Nar	ne				
Elize Pruske	367619	epruske@epcommercialrealestate.com	(210)416-3491		
Designated Broker of Firm	License No.	Email	Phone		
Licensed Supervisor of Sales Ag	gent/ License No.	Email	Phone		
Associate					
Elize Pruske	367619	epruske@epcommercialrealestate.com	(210)416-3491		
Sales Agent/Associate's Name	License No.	Email	Phone		
	Buyer/Tenant/Seller/Landlord	I Initials Date			
Regulated by the Texas Rea	Estate Commission	Information available at	www.trec.texas.gov		
TXR-2501			IABS 1-0 Date		
EP Commercial Real Estate, LLC, 215 West Ba	andera Road, Ste. 114-724 Boerne TX 78006	Phone: 2104163491 Fax:	5 Upper Cibolo		
Elize Pruske Produced with Lone Wolf Transactions (zipForm Edition) 231 Shearson Cr. Cambridge, Ontario, Canada N1T 1J5 www.lwolf.com					

11/2/2015

DISCLAIMER AND DISCLOSURES

GENERAL DISCLAIMER

The information provided herein has been obtained from sources believed reliable but is not warranted. You and your advisors should conduct a careful, independent investigation of the property and verify all information to determine suitability of the property for your needs. **EP Commercial Real Estate, LLC** makes no guarantees, warranties, or representations as to the completeness or accuracy thereof. The presentation of this property is submitted subject to errors, omissions, change of price or conditions, prior sale or lease, or withdrawal without notice.

DISCLOSURES

Regarding any Property lease, sale, or purchase, it is the responsibility of every Seller/Landlord and Buyer/Tenant with interest in any Property to conduct their own due diligence with affiliated professionals, experts, attorneys, advisors, or persons with experience, to advise you concerning the Property on the following matters.

- HAZARDOUS MATERIAL
- AMERICANS WITH DISABILITIES ACT
- FLOOD PLAIN DESIGNATION

EP COMMERCIAL REAL ESTATE, LLC AND ANY AFFILIATED BROKERS/AGENTS ARE <u>NOT</u> QUALIFIED EXPERTS TO DETERMINE COMPLIANCE OR MAKE SUCH ASSESSMENTS.

HAZARDOUS MATERIAL DISCLOSURE

Prior or current uses of the Property or adjacent properties may have resulted in hazardous or undesirable materials being located on the Property. These materials may not be visible or easily detected. Current or future laws may require removal or clean-up of areas containing these materials by past, present and/or future owners and/or operators.

It is the responsibility of Seller/Landlord and Buyer/Tenant to ensure transaction documents include disclosures and/or disclaimers that are appropriate for the transaction and the Property, and to retain qualified experts, attorneys, environmental consultants, and others to make prudent investigations, conduct inspections, detect, and correct such matters.

ADA DISCLOSURE

To ensure that all business establishments are accessible to persons with a variety of disabilities, the Americans with Disabilities Act ("ADA") was enacted under federal law and there are also state and local laws that may require alterations to a Property to allow access.

You should consult with attorneys, engineers, qualified design professionals, and other experts to determine if the Property is compliant with relevant laws.

FLOOD PLAIN INFORMAITON DISCLOSURE

It is the sole responsibility of Seller/Landlord and Buyer/Tenant with any interest in Property to independently review the appropriate flood plain designation maps proposed and adopted by federal, state, and local resources including, but not limited to, the Federal Emergency Management Association ("FEMA"), and the San Antonio River Authority ("SARA"), to determine the potential flood risk of their Property.

