

FOR LEASE | RETAIL SPACE 2,000 SF - 4,000 SF | 597 Marcy Ave | Retail Space for Lease

597 Marcy Ave, Brooklyn, NY 11206

Shlomi Bagdadi 718.437.6100 sb@tristatecr.com Avi Akiva 718.437.6100 x110 Avi.A@TriStateCR.com




## 2,000 SF - 4,000 SF | 597 Marcy Ave | Retail Space for Lease

597 Marcy Ave, Brooklyn, NY 11206



### **Executive Summary**



### **OFFERING SUMMARY**

Lease Rate: Call to: 718-437-6100

Available SF: 2,000 SF - 4,000 SF

Building Size: 20,933 SF

Lot Size: 5,000 SF

Zoning: R7A

#### **PROPERTY OVERVIEW**

Corner space Space is divisible ADA compliant Retail Vanilla box

### **LOCATION OVERVIEW**

 $\label{thm:located} \mbox{Located in the Bed-Stuy neighborhood of Brooklyn between Vernon Ave \& Willoughby Ave near the Myrtle - Willoughby Ave train station.}$ 

Nearest Transit: G train at Myrtle - Willoughby Ave, J & M trains at Flushing Ave, and the B54 & B43 bus lines.

Nearby tenants include Lincoln Market, Duane Reade, BKLYN Blend, Ice Cream House, Family Dollar, Shell, Chase Bank, Marcy & Myrtle, Willoughby General, The Home Depot, and more!



# 2,000 SF - 4,000 SF | 597 Marcy Ave | Retail Space for Lease 597 Marcy Ave, Brooklyn, NY 11206



### **Additional Photos**



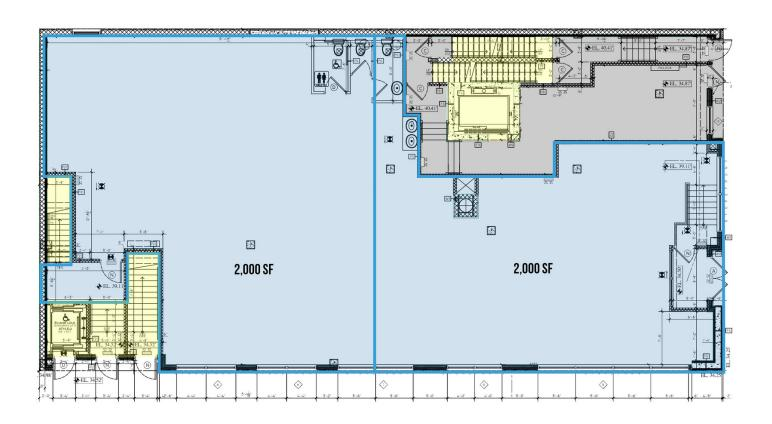




# 2,000 SF - 4,000 SF | 597 Marcy Ave | Retail Space for Lease 597 Marcy Ave, Brooklyn, NY 11206



Floor Plans



## **597 MARCY AVE**

1ST FLOOR Total available space: 4,000 SF

All square footage are approximate.

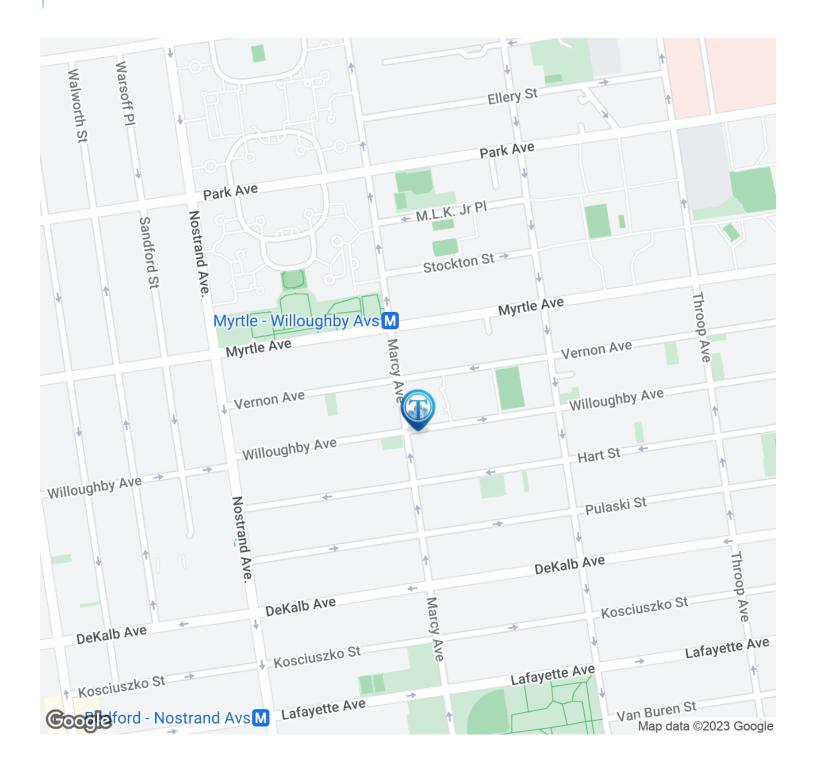


### 2,000 SF - 4,000 SF | 597 Marcy Ave | Retail Space for Lease

597 Marcy Ave, Brooklyn, NY 11206



### Location Map



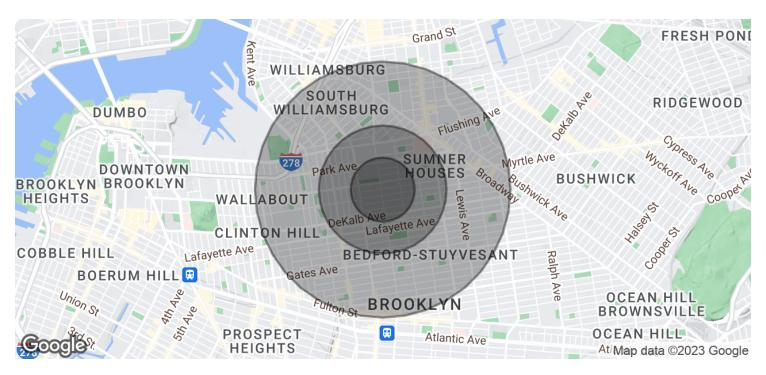


## 2,000 SF - 4,000 SF | 597 Marcy Ave | Retail Space for Lease

597 Marcy Ave, Brooklyn, NY 11206



### Demographics Map & Report



POPULATION	<b>0.25 MILES</b>	0.5 MILES	1 MILE
Total Population	13,247	51,760	198,265
Average Age	31.7	27.9	30.0
Average Age (Male)	27.6	25.7	28.3
Average Age (Female)	32.7	29.1	31.6
HOUSEHOLDS & INCOME	0.25 MILES	0.5 MILES	1 MILE
HOUSEHOLDS & INCOME Total Households	<b>0.25 MILES</b> 5,477	<b>0.5 MILES</b> 19,184	<b>1 MILE</b> 77,577
Total Households	5,477	19,184	77,577

<sup>\*</sup> Demographic data derived from 2020 ACS - US Census



# 2,000 SF - 4,000 SF | 597 Marcy Ave | Retail Space for Lease 597 Marcy Ave, Brooklyn, NY 11206



### Retailer Map



