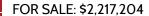
MULTI USE DEVELOPMENT OPPORTUNITY

FM 2821, HUNTSVILLE, TX 77320

PROPERTY SUMMARY | LAND





PROPERTY DESCRIPTION

MULTI USE DEVELOPMENT OPPORTUNITY: strip center, apartments, storage facility, retail

- -5.09 acre tract
- -Daul Access Points on 2821 and Industrial Dr
- -Prime location just minutes away from I-45, Hwy 75, and Hwy 19
- -Versatile in use
- -Utilities at street
- -Close proximity to Huntsville High School, Walker County Sheriff's office, Huntsville PD
- -Neighbors three 150-350 home developments

OFFERING SUMMARY

Average HH Income

Sale Price:			\$2,217,204	
Lot Size:	5.09 Acres			
DEMOGRAPHICS	0.5 MILES	1 MILE	1.5 MILES	
Total Households	157	1,116	3,062	
Total Population	1,671	6,830	11,985	

\$30.005



\$34.600

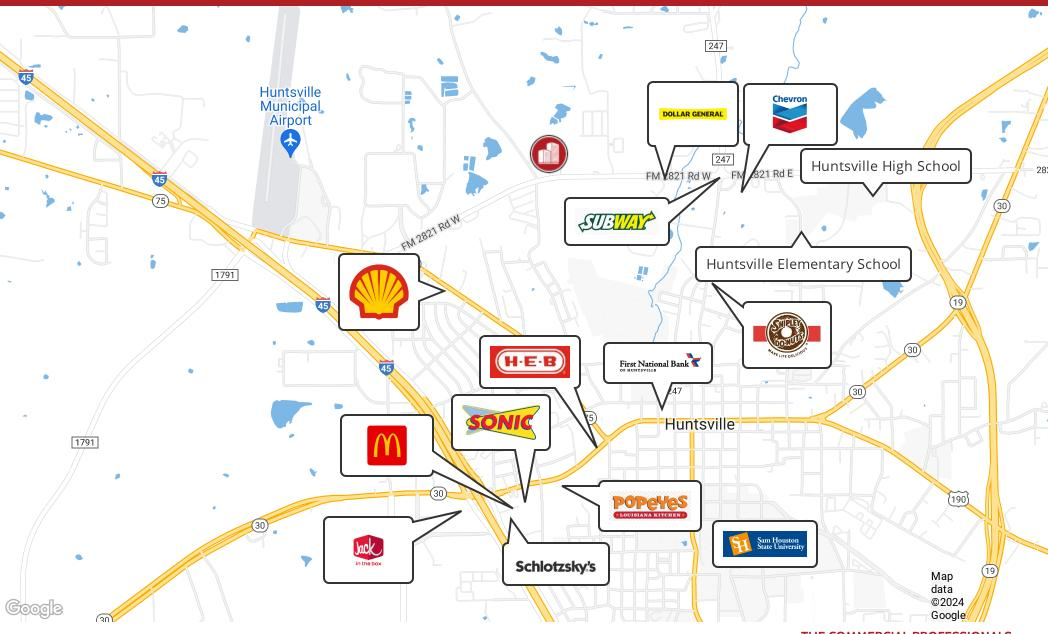
\$32.244

MULTI USE DEVELOPMENT OPPORTUNITY

FM 2821, HUNTSVILLE, TX 77320

RETAILER MAP | LAND

FOR SALE: \$2,217,204



ADAM OLSEN

936.662.7853

adam@thecommercialprofessionals.com



THE COMMERCIAL PROFESSIONALS

713.614.2670

thecommercial professionals.com 2800 Post Oak Blvd, Suite 4100, Houston, TX 77056

MULTI USE DEVELOPMENT OPPORTUNITY

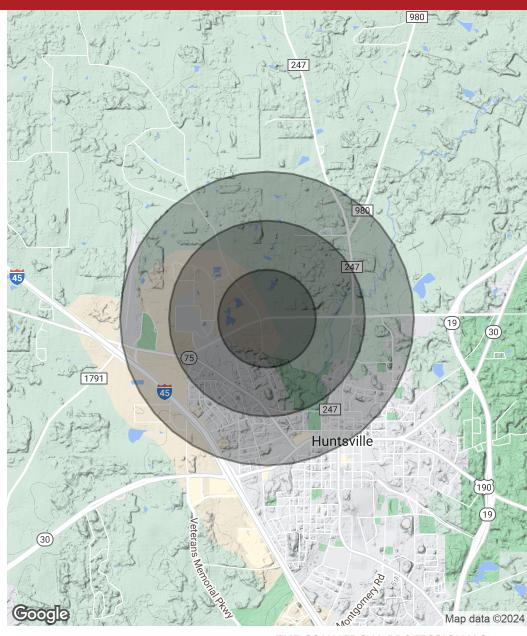
FM 2821, HUNTSVILLE, TX 77320

DEMOGRAPHICS MAP & REPORT | LAND

POPULATION	0.5 MILES	1 MILE	1.5 MILES
Total Population	1,671	6,830	11,985
Average Age	41.6	39.1	34.9
Average Age (Male)	42.6	40.3	36.0
Average Age (Female)	16.5	14.4	17.4

HOUSEHOLDS & INCOME	0.5 MILES	1 MILE	1.5 MILES
Total Households	157	1,116	3,062
# of Persons per HH	10.6	6.1	3.9
Average HH Income	\$30,005	\$32,244	\$34,600
Average House Value	\$56,198	\$92,810	\$111,575

^{*} Demographic data derived from 2020 ACS - US Census





936.662.7853

 $adam {\color{red}\varrho} the commercial professionals.com$



THE COMMERCIAL PROFESSIONALS

FOR SALE: \$2,217,204

713.614.2670 thecommercialprofessionals.com 2800 Post Oak Blvd, Suite 4100, Houston, TX 77056