#### SHOPPING CENTER FOR LEASE

# **BUFFALO CROSSING**

1006 COMMERCIAL DR., BUFFALO, MN 55313





#### KW COMMERCIAL - LAKE MINNETONKA

13100 Wayzata Boulevard, Suite 400 Minnetonka, MN 55305



Each Office Independently Owned and Operated

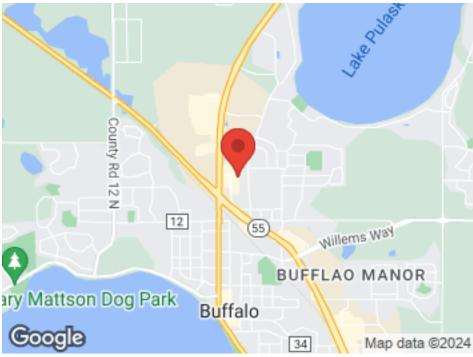
PRESENTED BY:

#### ROYCE DURHMAN, CCIM

Commercial Real Estate Agent 0: (651) 492-2201 C: (651) 492-2201 royce.durhman@kw.com 40409468, Minnesota

We obtained the information above from sources we believe to be reliable. However, we have not verified its accuracy and make no guarantee, warranty or representation about it. It is submitted subject to the possibility of errors, omissions, change of price, rental or other conditions, prior sale, lease or financing, or withdrawal without notice. We include projections, opinions, assumptions or estimates for example only, and they may not represent current or future performance of the property. You and your tax and legal advisors should conduct your own investigation of the property and transaction.





## **Property Overview**

Available SF:	1,546- 2,728 SF		
Lease Rates:	\$10.00/sf/yr. NNN		
CAM & Taxes:.	\$4.00/sf/yr.		
Lot Size:	2 Acres		
Zoning:	B-4		
Traffic Counts:	17,000/day: Hwy 25 18,700/day: Hwy. 55		

## **Property Description**

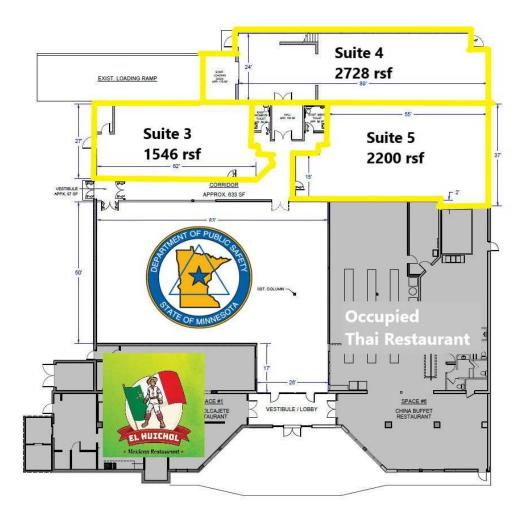
A prime neighborhood retail center with visibility from Hwy. 25 and Hwy. 55 (Main & Main in Buffalo)! Retail space available. Spaces range in size from 1,546 SF to up to 2,728 SF.

#### **Property Highlights**

- Pylon signage and building signage visible from Hwy. 25 & Hwy. 55
- Join the Department of Public Safety's
   Driver's License Center, El Huichol Mexican
   Restaurant, Complete Self-Defense, and Thai
   Restaurant. Other area retailers in the area
   include Walgreens, O'Reilly Auto Parts, Dunn
   Bros Coffee, and more!



BUFFALO CROSSING MAIN FLOOR PLAN DIMENSIONS ARE APPROXIMATE.



Suite	Size	Rate	Use	Condition	Tenant
3	1546	\$1805/mo.	Retail	Retail space	Vacant
4	2728	\$3185/mo.	Storage	Heated w/drive-in door	Vacant
5	2200	\$2565/mo.	Retail	Former karate studio	Vacant





### **SUITE 300 PHOTOS**

Buffalo Crossing 1006 Commercial Drive | Buffalo, MN 55313









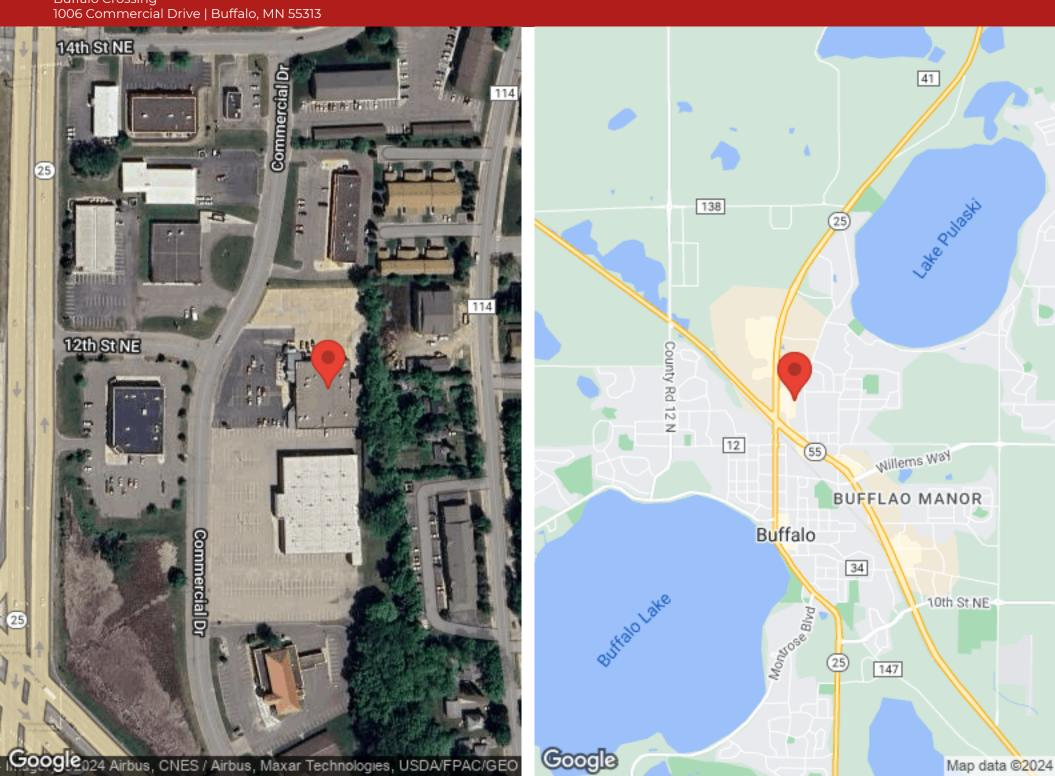




# **BUSINESS MAP Buffalo Crossing** 1006 Commercial Drive | Buffalo, MN 55313 on Ave NE 41 (55) 138 Spert Ave NW > Walmart Supercenter Papa Murphy's | Take 'N' Bake Pizza Domino's Pizza KFC KFC Taco John's OLD NATIONAL The Brothers Caffe Arbys Arby's Walgreens Pharmacy 💆 12 N 20th Jimmy John's 20th St Rrkins Perkins Restaurant & Bakery Miller Thirsty Buffalo Saloon BUFFLY MAT SUBWAY Subway Holiday Stationstores WELLS FARGO Dairy Queen Grill & Chill 34 10th St NE 10th St NE 147 **Google** Map data ©2024

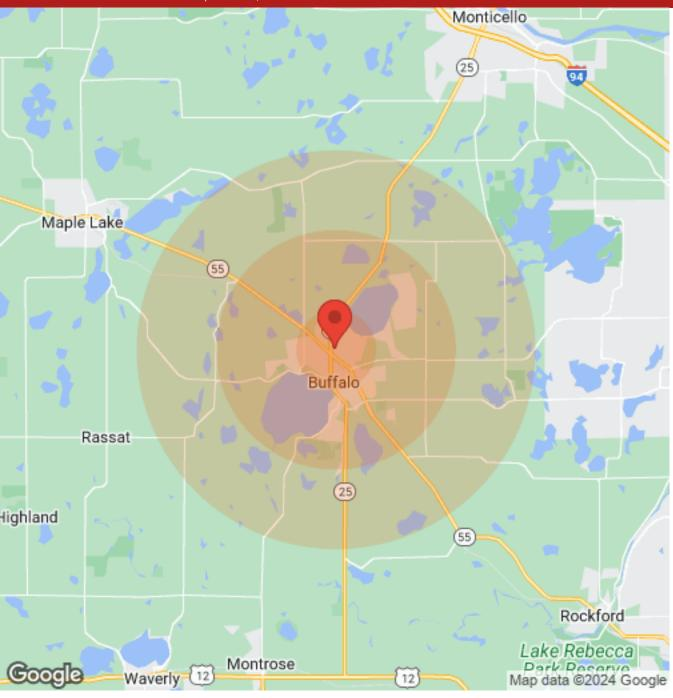
#### **LOCATION MAPS**

**Buffalo Crossing** 



### **DEMOGRAPHICS**

Buffalo Crossing 1006 Commercial Drive | Buffalo, MN 55313



Population	1 Mile	3 Miles	5 Miles
Male	3,722	8,831	11,125
Female	3,697	8,624	10,690
Total Population	7,419	17,455	21,815
Age	1 Mile	3 Miles	5 Miles
Ages 0-14	1,759	4,345	5,351
Ages 15-24	988	2,510	3,176
Ages 25-54	2,755	6,390	7,781
Ages 55-64	715	1,802	2,370
Ages 65+	1,202	2,408	3,137
Race	1 Mile	3 Miles	5 Miles
White	7,164	16,901	21,250
Black	32	56	56
Am In/AK Nat	9	16	16
Hawaiian	N/A	N/A	N/A
Hispanic	118	411	415
Multi-Racial	356	834	856
Income	1 Mile	3 Miles	5 Miles
Median	\$48,020	\$55,622	\$58,674
< \$15,000	443	555	594
\$15,000-\$24,999	231	407	431
\$25,000-\$34,999			
\$25,000-\$34,999	407	624	698
	407 511	624 969	
\$35,000-\$49,999			1,082
\$35,000-\$49,999 \$50,000-\$74,999	511	969	1,082 1,709
\$35,000-\$49,999 \$50,000-\$74,999 \$75,000-\$99,999	511 637	969 1,380	1,082 1,709 1,396
\$35,000-\$49,999 \$50,000-\$74,999 \$75,000-\$99,999 \$100,000-\$149,999	511 637 404	969 1,380 1,142	1,082 1,709 1,396 1,541
\$25,000-\$34,999 \$35,000-\$49,999 \$50,000-\$74,999 \$75,000-\$99,999 \$100,000-\$149,999 \$150,000-\$199,999 > \$200,000	511 637 404 267	969 1,380 1,142 1,031	1,082 1,709 1,396 1,541 296
\$35,000-\$49,999 \$50,000-\$74,999 \$75,000-\$99,999 \$100,000-\$149,999 \$150,000-\$199,999 > \$200,000	511 637 404 267 57	969 1,380 1,142 1,031 218	1,082 1,709 1,396 1,541 296 160
\$35,000-\$49,999 \$50,000-\$74,999 \$75,000-\$99,999 \$100,000-\$149,999 \$150,000-\$199,999 > \$200,000	511 637 404 267 57 39	969 1,380 1,142 1,031 218 112	1,082 1,709 1,396 1,541 296 160
\$35,000-\$49,999 \$50,000-\$74,999 \$75,000-\$99,999 \$100,000-\$149,999 \$150,000-\$199,999 > \$200,000 Housing	511 637 404 267 57 39	969 1,380 1,142 1,031 218 112 3 Miles	1,082 1,709 1,396 1,541 296 160 <b>5 Miles</b> 8,200
\$35,000-\$49,999 \$50,000-\$74,999 \$75,000-\$99,999 \$100,000-\$149,999 \$150,000-\$199,999 > \$200,000 Housing Total Units Occupied	511 637 404 267 57 39 <b>1 Mile</b> 3,377	969 1,380 1,142 1,031 218 112 3 Miles 6,744	1,082 1,709 1,396 1,541 296 160 <b>5 Miles</b> 8,200 7,737
\$35,000-\$49,999 \$50,000-\$74,999 \$75,000-\$99,999 \$100,000-\$149,999 \$150,000-\$199,999	511 637 404 267 57 39 <b>1 Mile</b> 3,377 3,130	969 1,380 1,142 1,031 218 112  3 Miles 6,744 6,356	698 1,082 1,709 1,396 1,541 296 160 <b>5 Miles</b> 8,200 7,737 5,901 1,836



